

Ellen Vos Netherlands Hydrographic Service Marine Information and Data Centre

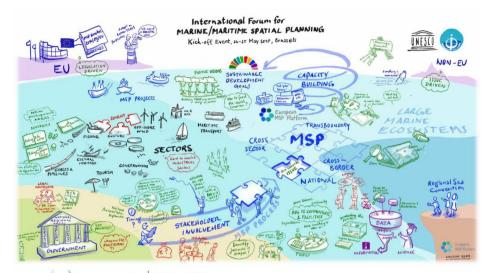


A story about: What geospatial information is needed for managing windfarm projects and how are we going to organize that?



On behalf of the IHO-EU Network Working Group of the IHO

INSPIRE Conference 2018, Antwerpen



Informed Decision Making on use of Marine Space

MSP





Stakeholder involvement

- 1. Where is it allowed?
- 2. Where is it possible?
- 3. Where is it profitable?



Meet the saints...







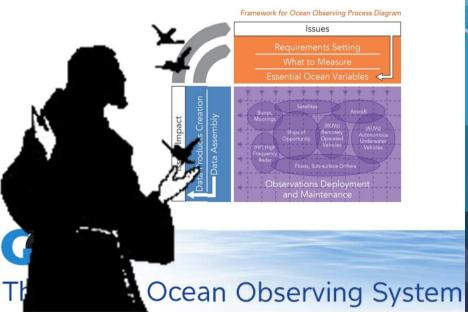


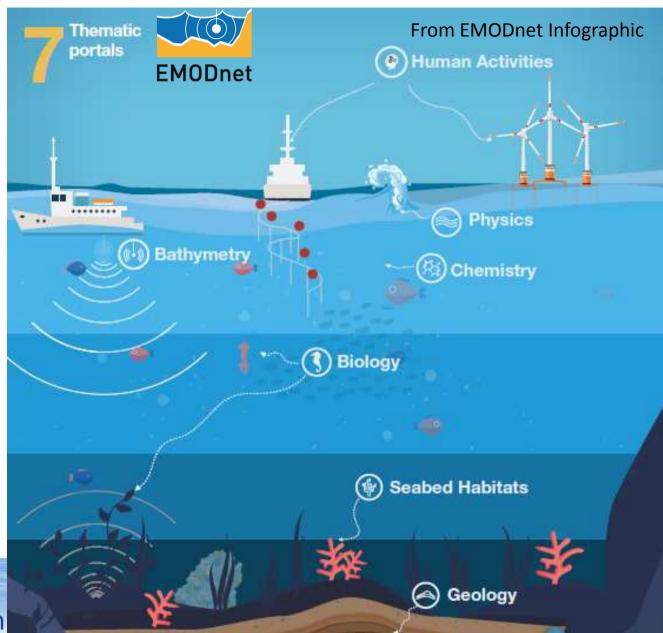


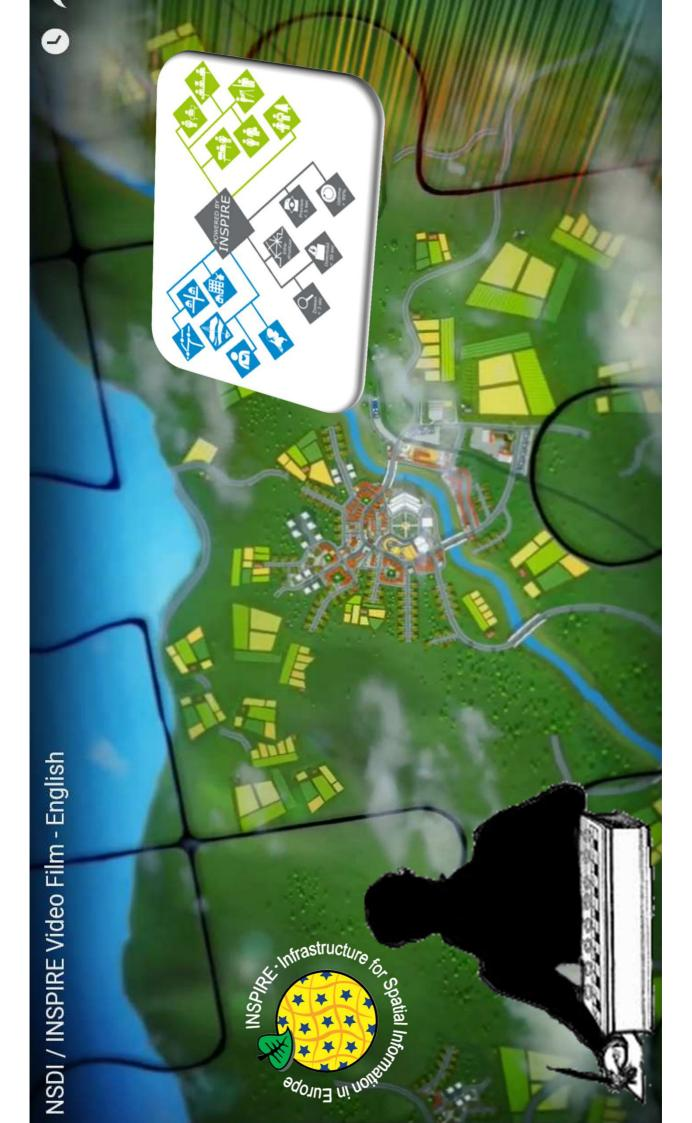










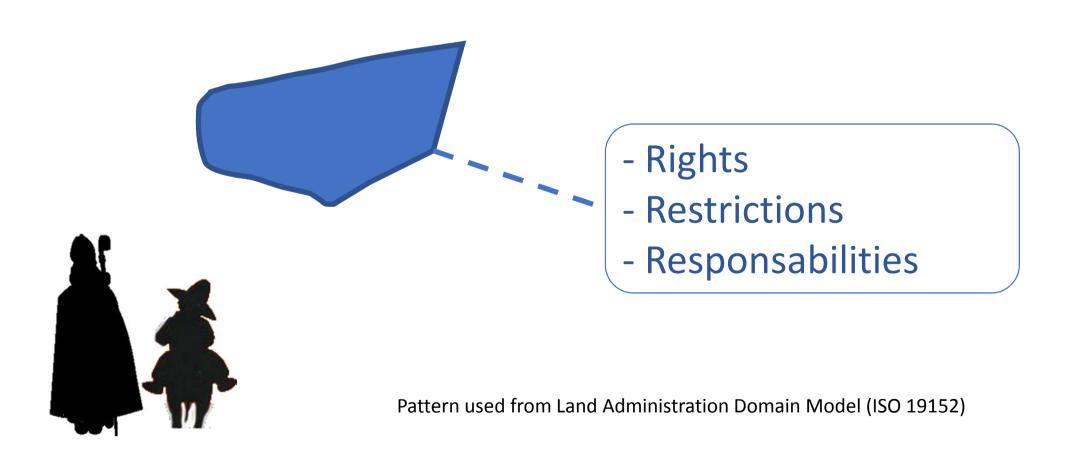


1. Where is it allowed?

- 2. Where is it possible?
- 3. Where is it profitable?



S-121 Maritime Limits and Boundaries Product Specification




- 1. Where is it allowed?
- 2. Where is it possible?
- 3. Where is it profitable?

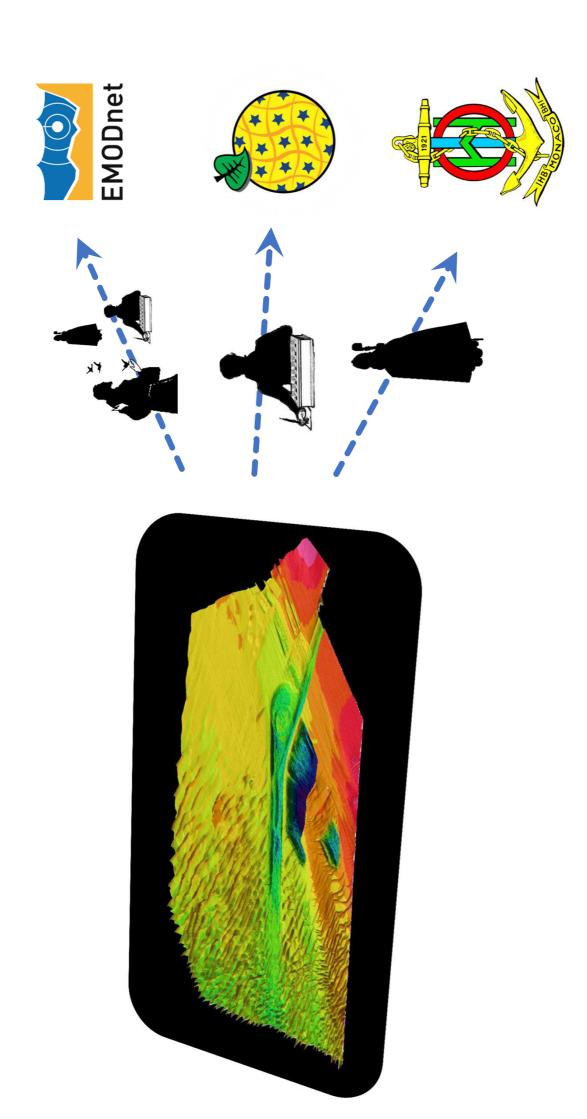












- 1. Where is it allowed?
- 2. Where is it possible?
- 3. Where is it profitable?



Ocean weather S-100 framework Forecasting Mode/s W3C Note Ref. Contents W3C Note Ref. Contents Note

Framev Observations & Measurements userving



Let's join the MSP conversation!

