S-127

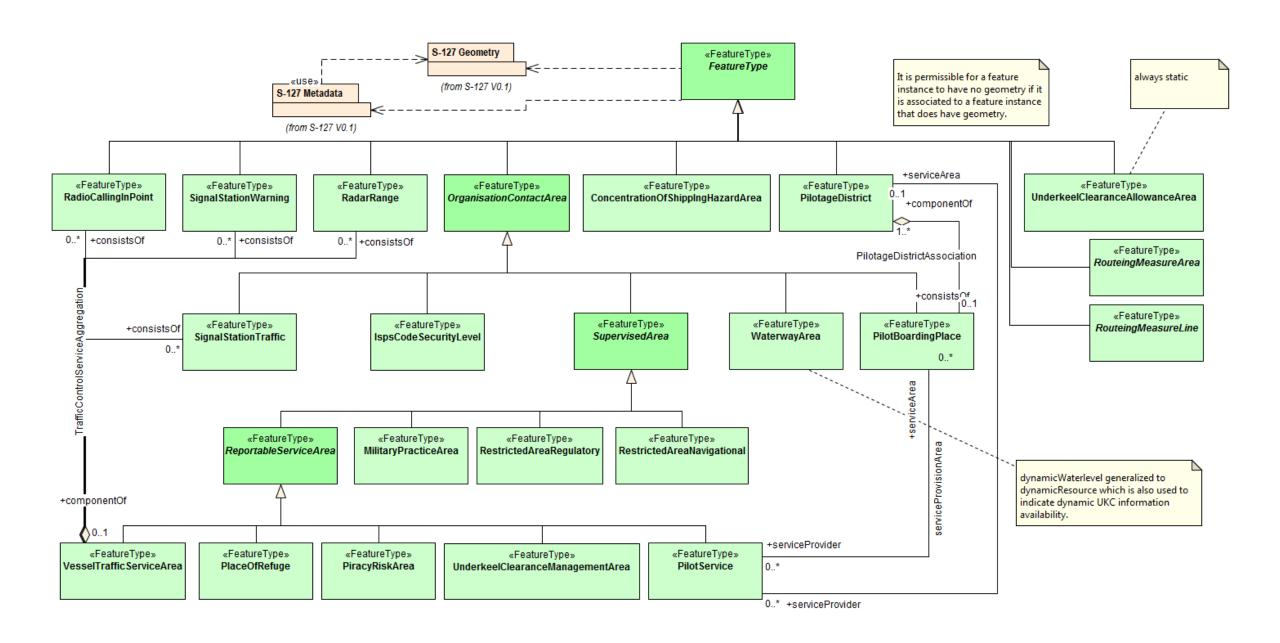
NIPWG5 – 12-16 March 2018 Raphael Malyankar & Eivind Mong Sponsored by IHO

Overview

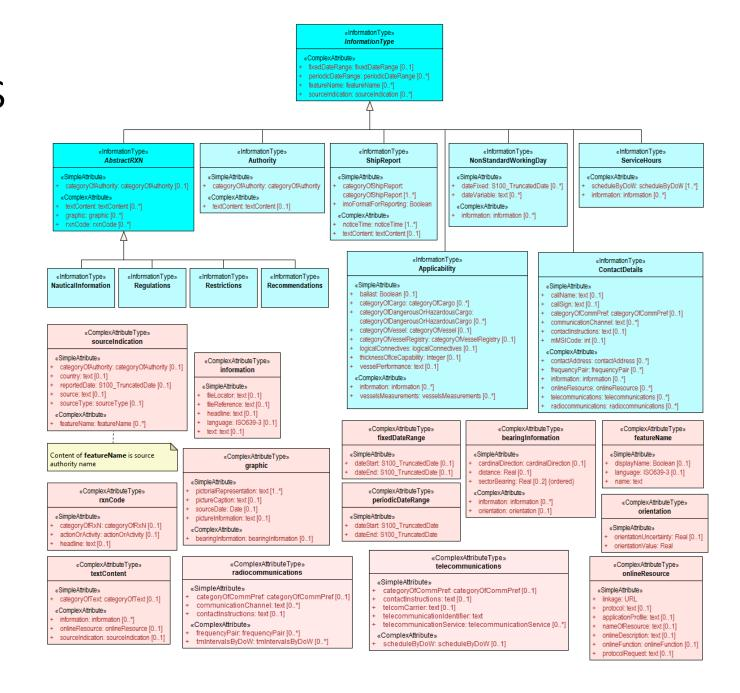
- Overview of S-127 Application Schema
- Routeing measure alternative models
 - Alternatives: (1) Simple; (2) Middle detail; (3) Full S-101
 - Criteria
 - Encoding instructions
- Pilot services and areas
 - NPUB defined pilot service as an area feature, S-101 has just pilotage district and pilot boarding place
- Line vs. area features in general, and ASLs in particular
- Underkeel clearance areas
 - NGA paper and NGA-suggested attributes
- Static vs. dynamic information availability
 - Related to UKC in S-127, but a general solution is proposed
- Addendum: NPUB Product Specifications Feature assignment update

Overview of model

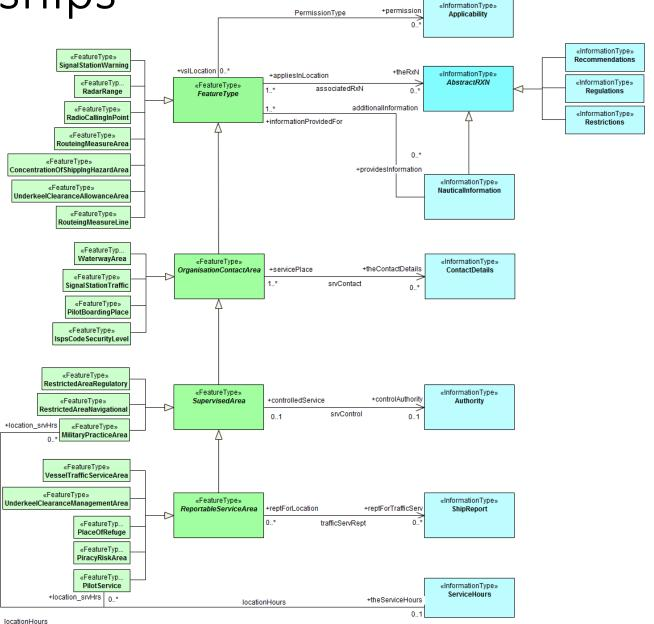
- Feature types revision of the NIPWG4 draft model
 - Root abstract feature type, like S-122 and S-123: FeatureType
 - Added features: Concentration of Shipping Hazard; Piracy Risk; Pilot District (from S-101).
 - Underkeel Management Area divided into Underkeel Management (dynamic) and Underkeel Allowance (static)
 - RestrictedArea -> Regulatory and Navigational (from S-101)
 - Tracks and routes 3 alternatives of varying complexity
 - Pick one at this meeting
- Information types as in S-122 & S-123



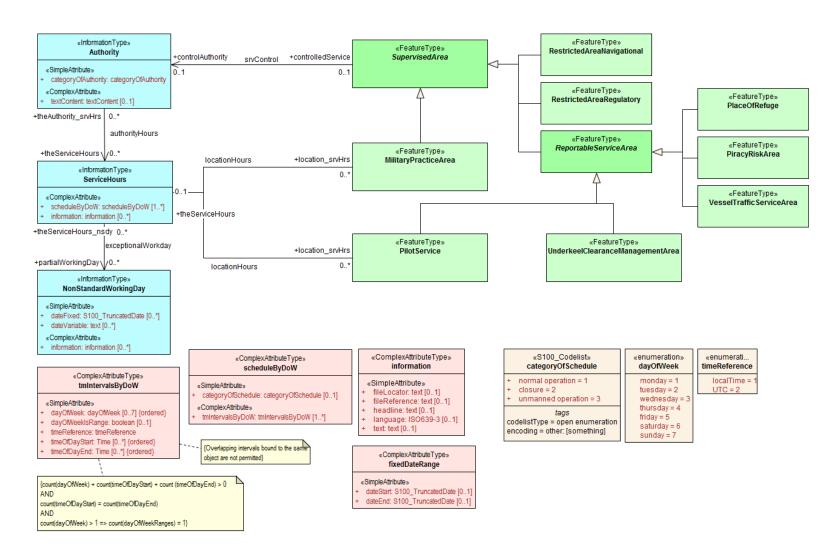
Information types



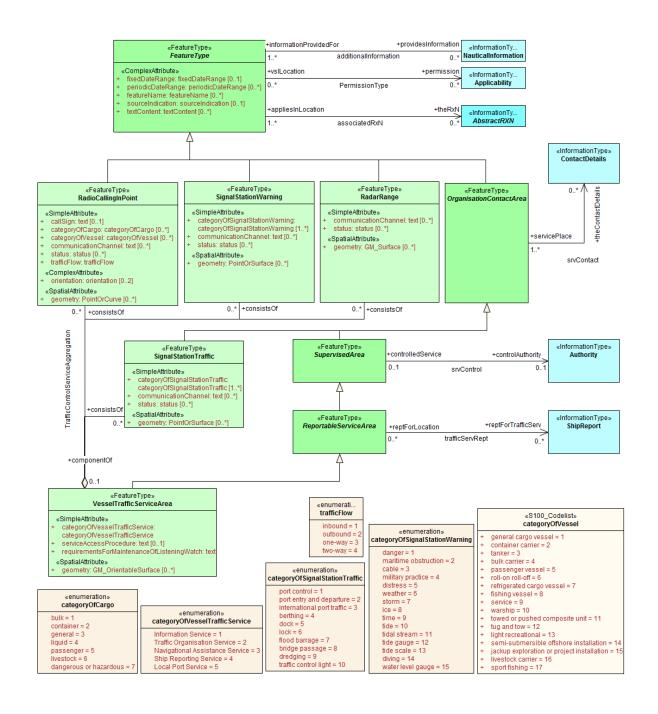
Feature/Info relationships



Supervising organizations and working times

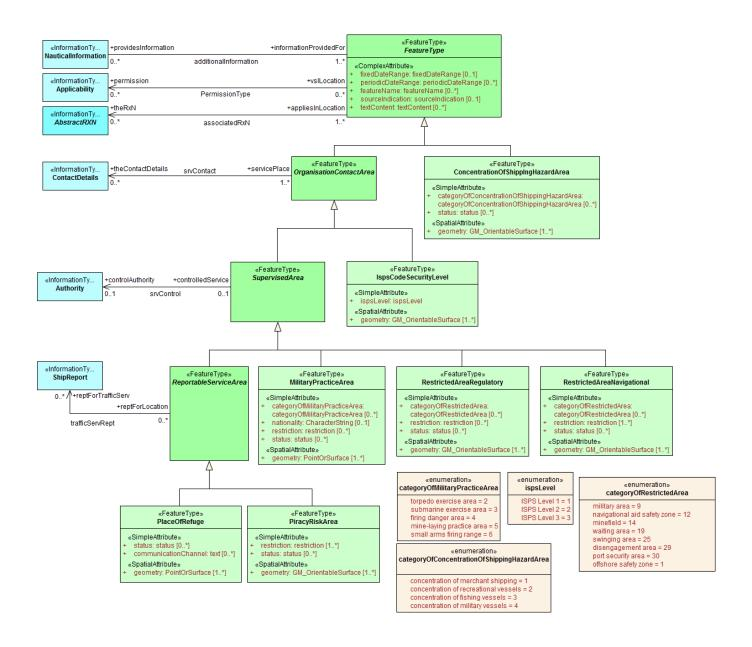


VTS areas and related features

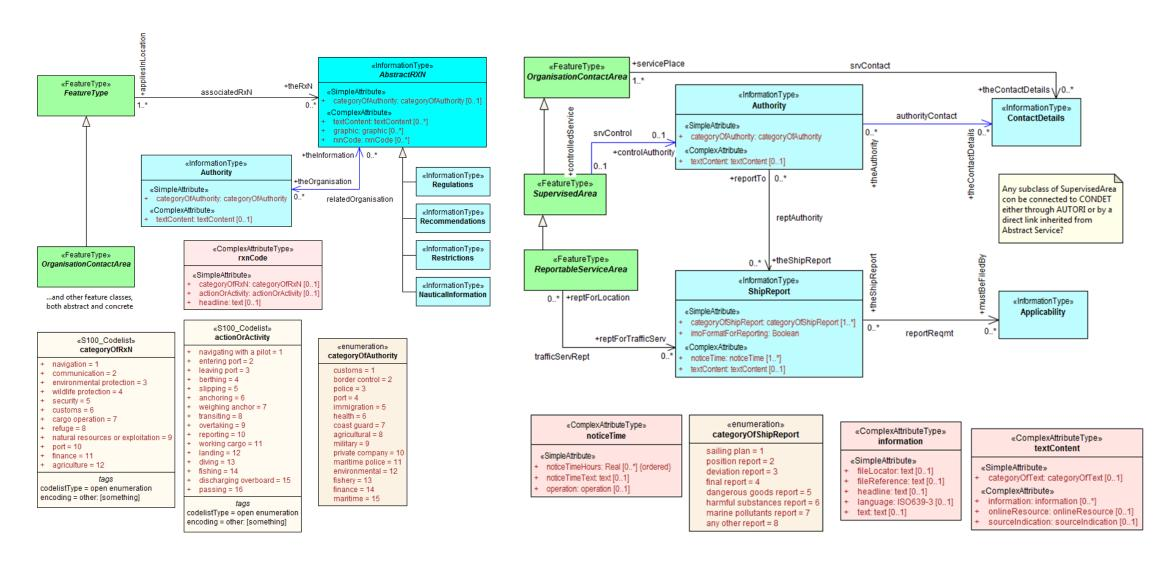


Other areas

- Concentration of shipping
- ISPS Security level
- Military practice
- Piracy Risk
- Place of Refuge
- Restricted areas (related to traffic management)



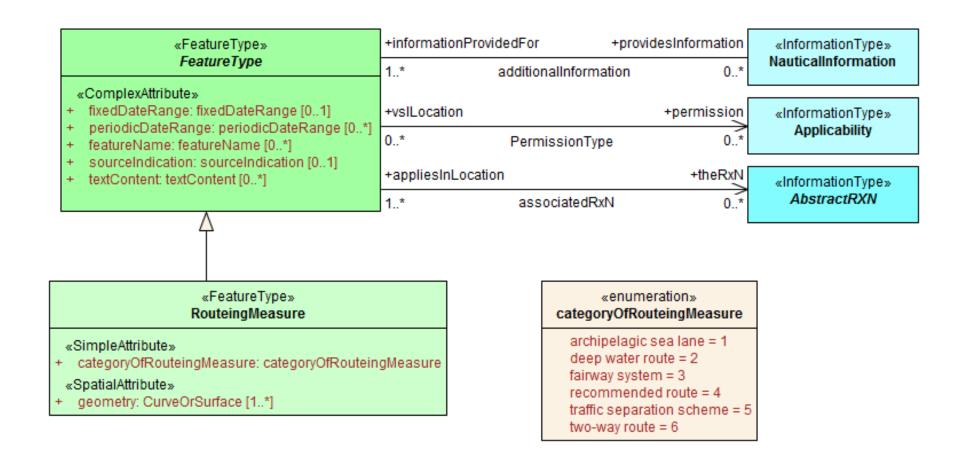
Other feature/info associations



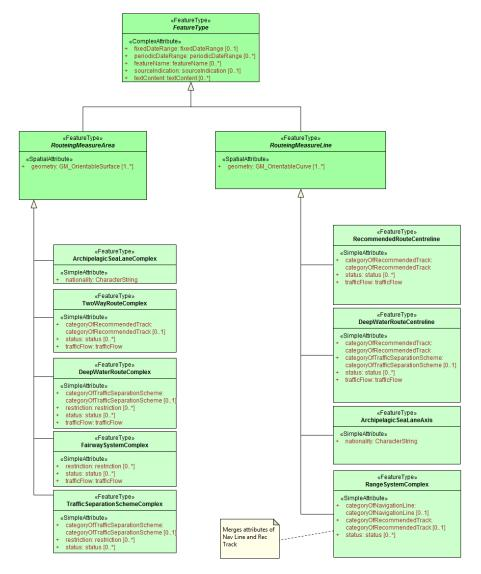
Routeing measures Alternative models

- Includes tracks and routes
- Simple model single feature class
 - Boundaries; type of measure, track, or route as a category attribute
 - "Summary" of ENC location information, acting as an indication of the location and an attachment point for notes, regulations, etc. information about the measure;
 - Combine geometries of relevant S-101 features to obtain boundaries for S-127
- Full S-101 model most of the "Tracks and Routes" features from S-101, except radar line, radar station, ferry route
- Medium model separate features for different types of routeing measures
 - Combine geometries of relevant S-101 features, as in the simple model
 - Add some thematic attributes that are specific to the type of measure

Routeing measure A – simple model



Routeing measure B – medium model



If specific attributes (e.g., categoryOfTrafficSeparationScheme, nationality, trafficFlow) will be needed for portrayal or some other reason, this approach is needed.

The attributes of the subclasses are selected from the attributes of the corresponding Aggregate and component classes from S-101. "Selected" based on whether they may be relevant to S-127.

Q1: Are they all needed?

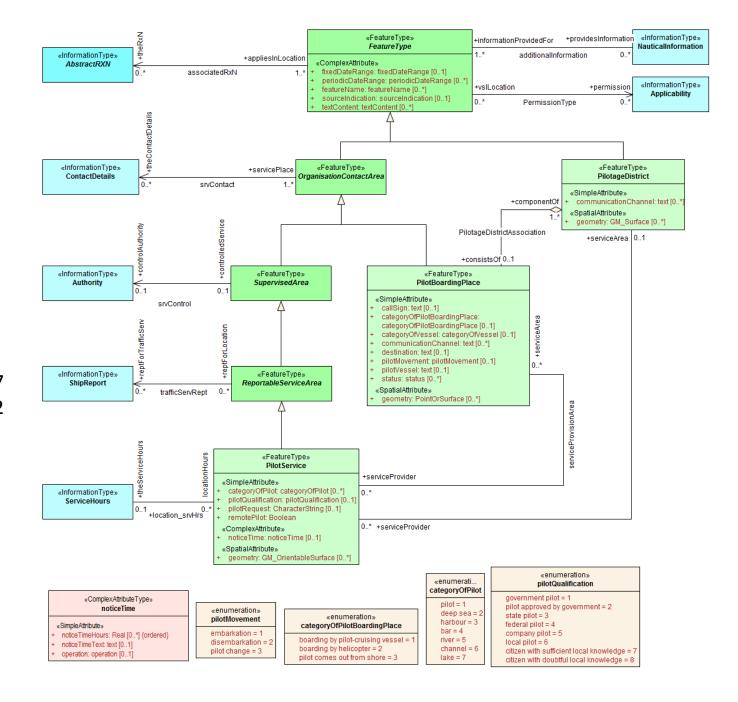
Q2: Are any others needed?

Routeing measure C – S-101 model

S-101 features used			S-101 features not used
Navigation line	Recommended traffic lane part	Traffic separation scheme boundary	Ferry route
Recommended track	Deep water route centreline	Traffic separation scheme crossing	Radar line
Range system	Deep water route part	Traffic separation scheme roundabout	Radar station
Fairways	Deep water route	Traffic separation scheme	
Fairway systems	Inshore traffic zone	Archipelagic sea lane area	
Recommended route centreline	Precautionary area	Archipelagic sea lane axis	
Two-way route part	Traffic separation scheme lane part	Archipelagic sea lane	
Two-way route	Traffic separation zone	Radio calling in point	
	Traffic separation line	Radar range	

Pilot Services

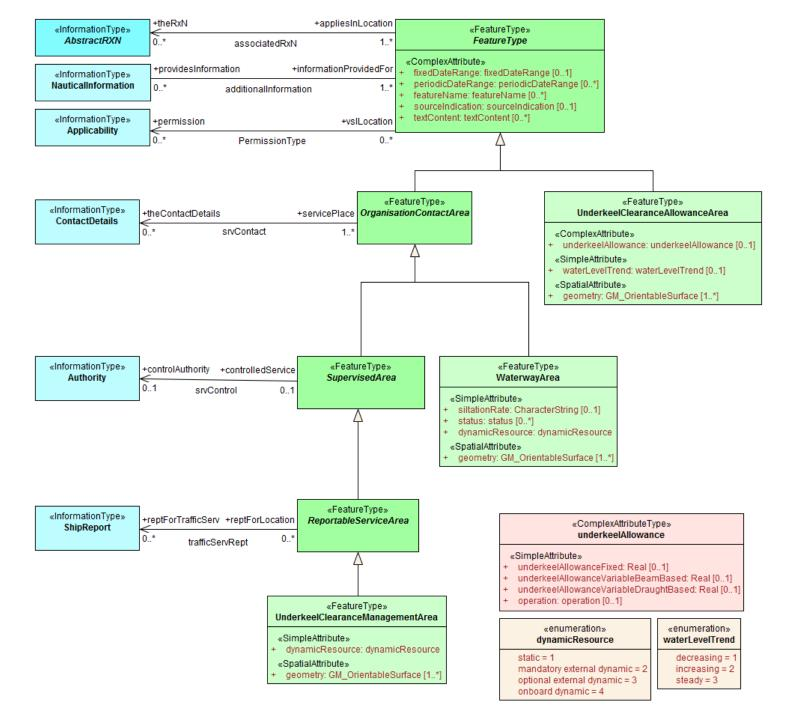
- S-101 defines Pilot boarding Place and Pilotage District, and the association between them (Pilot District Association).
- NIPWG Wiki defines Pilot Service.
- De-duplicate?
 - remove Pilotage District from S-127
 - merge Pilot Service into the other 2 features
 - make Pilot Service an information type
 - leave as is



Line features for tracks and routes

- Areas preferred but are they always available?
 - S-101 DCEG 15.13.1: "If it is required to encode the centreline of a Deep Water route, the width of which is not explicitly defined, it must be done using the feature Deep Water Route Centreline."
- Archipelagic sea lanes only 1 place (so far) Indonesia
 - [ASL Axis] corresponds to the "centerline" of the Archipelagic Sea Land (ASL). There is no defining of width of the ASL (similar to 1.9—DeepWaterRouteCenterline). However, while the ASL is not mandatory, the following transit recommendations apply:
 - Do not deviate more than 25 miles from the axis of the ASL.
 - If island(s) border the ASL, vessels may not navigate closer than 10% of the distance between the nearest point of land and the axis of the ASL.
- Options:
 - Compel encoders to define boundaries
 - Let them encode lines if areas are not available.

Underkeel clearance and dynamic water level



Dynamic information

- Modelled by an attribute indicating the type of information resource, and a link to a ContactDetails where the dynamic info can be obtained.
 - CONDET to encode source and how to access it e.g., in the onlineResource complex attribute
 - New attribute dynamicResource see table below for listed values and definitions

Value	Definition	Requirement
static	The information is static, or a source of up-to-date information is unavailable or unknown.	None – vessels can use the water level or clearance information encoded in the feature.
mandatory external dynamic	An external source of up-to-date information is available and interaction with it to obtain up-to-date information is required.	The external source must be encoded in an associated ContactDetails. Vessels are required to access this external source for up-to-date information.
optional external dynamic	An external source of up-to-date information is available but interaction with it to obtain up-to-date information is not required.	The external source must be encoded in an associated ContactDetails. Vessels are not required to access this external source.
onboard dynamic	Up-to-date information may be computed using only onboard resources.	No external source is encoded. Vessels are required to compute water level or clearance information using onboard software. The controlling authority may specify the allowed software.

Dynamic information – likely resources

- The full CONDET model is available.
- Dynamic resources will probably be online resources or radiocommunications.
 - Part of the CONDET model is shown below

«InformationType» **ContactDetails** «SimpleAttribute» callName: text [0..1] callSign: text [0..1] + categoryOfCommPref: categoryOfCommPref [0..1 + communicationChannel: text [0..*] + contactInstructions: text [0..1] + mMSICode: int [0..1] «ComplexAttribute» + contactAddress: contactAddress [0..*] + frequencyPair: frequencyPair [0..*] + information: information [0..*] + onlineResource: onlineResource [0..*] + telecommunications: telecommunications [0..*] radiocommunications: radiocommunications [0..*

«ComplexAttributeType» onlineResource «SimpleAttribute» linkage: URL protocol: text [0..1] applicationProfile: text [0..1] nameOfResource: text [0..1] onlineDescription: text [0..1] onlineFunction: onlineFunction [0..1] protocolRequest: text [0..1]

«S100 Codelist» onlineFunction download = 1 information = 2offlineAccess = 3order = 4search = 5completeMetadata = 6 browseGraphic = 7 upload = 8 emailService = 9 browsing = 10fileAccess = 11tags codelistType = open enumeration encoding = other: [something]

radiocommunications «SimpleAttribute» + categoryOfCommPref: categoryOfCommPref [0..1] + communicationChannel: text [0..*] + contactInstructions: text [0..1] «ComplexAttribute» + frequencyPair: frequencyPair [0..*] + tmIntervalsByDoW: tmIntervalsByDoW [0..*] «ComplexAttributeType» telecommunications «SimpleAttribute» + categoryOfCommPref: categoryOfCommPref [0..1] + contactInstructions: text [0..1]

telecommunicationService: telecommunicationService [0..*

telcomCarrier: text [0..1]

«ComplexAttribute»

telecommunicationIdentifier: text

scheduleByDoW: scheduleByDoW [0..1]

«ComplexAttributeType»

Enumerations and Codelists

«enumeration» restriction anchoring prohibited = 1 anchoring restricted = 2 fishing prohibited = 3 fishing restricted = 4 trawling prohibited = 5 trawling restricted = 6 entry prohibited = 7 entry restricted = 8 dredging prohibited = 9 dredging restricted = 10 diving prohibited = 11 diving restricted = 12 no wake = 13 area to be avoided = 14 construction prohibited = 15 discharging prohibited = 16 discharging restricted = 17 industrial or mineral exploration/development prohibited = 18 industrial or mineral exploration/development restricted = 19 drilling prohibited = 20 drilling restricted = 21 removal of historical artifacts prohibited = 22 cargo transhipment (lightering) prohibited = 23 dragging prohibited = 24 stopping prohibited = 25 landing prohibited = 26 speed restricted = 27 swimming prohibited = 28

vesselsCharacteristicsUnit

metre = 1 foot = 2metric ton = 3ton = 4 short ton = 5 aross ton = 6 net ton = 7Panama Canal/Universal Measurement System net tonnage = 8 Suez Canal Net Tonnage = 9 none = 10 cubic metres = 11 Suez Canal Gross Tonnage = 12

«enumeration»

ispsLevel

ISPS Level 1 =

ISPS Level 2 =

alternate = 2

ISPS Level 3 = 3

«enumeration»

«enumeration»

pilotMovement

"enumeration" status permanent = 1

synchronised = 15

existence doubtful = 18

«S100_Codelist»

actionOrActivity

navigating with a pilot = 1

entering port = 2

leaving port = 3

berthing = 4

slipping = 5

anchoring = 6

transiting = 8

overtaking = 9

reporting = 10

landing = 12

diving = 13

fishing = 14

passing = 16

weighing anchor = 7

working cargo = 11

discharging overboard = 15

codelistType = open enumeratio

encoding = other: [something]

watched = 16

buoyed = 28

un-watched = 17

occasional = 2 recommended = 3 not in use = 4 periodic/intermittent: reserved = 6 temporary = 7 private = 8 mandatory = 9 extinguished = 11 illuminated = 12 historic = 13 public = 14

«enumeration» sourceType

law or regulation = 1 official publication = 2 mariner report confirmed = 7 mariner report, not confirmed = 8 industry publications and reports = remotely sensed images = 10 nhotographs = 11 products issued by HO services = 12 news media = 13 traffic data = 14

«enumeration»

cardinalDirection

N = 1

NF = 3

NNE = 2

ENE = 4

ESE = 6

SSE = 8

SSW = 10

WSW = 12

WNW = 14

NW = 15

NNW = 16

SW = 11

W = 13

SE = 7

S = 9

"enumeration" iurisdiction

international = 1 national = 2 national sub-division =

«enumeration» membership included = 1 excluded = 2

download = 1 information = 2 offlineAccess = 3 order = 4 search = 5

«enumeration» logicalConnectives

logical conjunction = logical disjunction = 2 browsing = 10 fileAccess = 11

«enumeration» operation

largest value = 1 smallest value = 2

"enumeration: timeReference localTime = UTC = 2

«S100 Codelist» onlineFunction

completeMetadata = 6 browseGraphic = 7 upload = 8 emailService = 9

«enumeration»

dayOfWeek monday = 1 tuesday = 2 wednesday = thursday = 4 friday = 5 saturday = 6

«enumeration» vesselsCharacteristics

length overall = 1 length at waterline = 2 breadth = 3 draught = 4 height = 5 displacement tonnage = 6 displacement tonnage, light = 7 displacement tonnage, loaded = 8 deadweight tonnage = 9 gross tonnage = 10 net tonnage = 11 Panama Canal/Universal Measurement System net tonnage = 12

Suez Canal net tonnage = 13

Suez Canal gross tonnage = 14

«S100 Codelist» telecommunication Service

sunday = 7

voice = 1 facsimile = 2 sms = 3 data = 4 streamedData = 5 telev = 6 telegraph = 7

codelistType = open enumeratio encoding = other: [something]

enumeration»

greater than = 1 greater than or equal to = 3 less than = 3 less than or equal to = 4 equal to = 5 not equal to = 6

comparisonOperator

new in S-127

«enumeration» pilotQualification

citizen with doubtful local knowledge = 8

embarkation = 1 qovernment pilot = 1disembarkation = pilot approved by government = 2 pilot change = 3 state pilot = 3 federal pilot = 4 company pilot = 5 preferenceOfPilotBoardingPlace local pilot = 6 citizen with sufficient local knowledge = 7

«enumeration» trafficFlow

inbound = 1 outbound = one-way = 3 two-wav = 4

«enumeration» dynamicResource

mandatory external dynamic = optional external dynamic = 3 onboard dynamic = 4

«enumeration» waterLevelTrend

decreasing = 1 increasing = 2 steady = 3

«S100_Codelist» categoryOfVessel

general cargo vessel = 1 container carrier = 2

tanker = 3 bulk carrier = 4

passenger vessel = 5 roll-on roll-off = 6

refrigerated cargo vessel = 7 fishing vessel = 8

service = 9 warship = 10

towed or pushed composite unit = 11

tug and tow = 12 light recreational = 13

semi-submersible offshore installation = 14 jackup exploration or project installation = 15

livestock carrier = 16 sport fishing = 17

sailing plan = 1

final report = 4

position report = 2

deviation report = 3

any other report = 8

bulk = 1

container = 2

general = 3

passenger = 5

livestock = 6

liquid = 4

codelistType = open enumeration encoding = other: [something] «enumeration»

categoryOfShipReport

dangerous goods report = 5

harmful substances report =

marine pollutants report = 7

"enumeration"

categoryOfCargo

dangerous or hazardous = 7

«enumeration»

categoryOfNavigationLine

leading line bearing a recommended track = 3

«S100 Codelist» categoryOfSchedule

«enumeration»

categoryOfAuthority

border control = 2

immigration = 5

coast guard = 7

agricultural = 8

private company = 1

maritime police = 11

environmental = 12

military = 9

fishery = 13

finance = 14

maritime = 15

customs = 1

police = 3

health = 6

port = 4

normal operation = 1 closure = 2 unmanned operation = 3

codelistType = open enumeration encoding = other: [something]

"enumeration" categoryOfCommPref

preferred calling = 1 alternate calling = 2 preferred working = alternate working = 4

«enumeration» categoryOfVesselRegistry

domestic = 1 foreign = 2

«enumeration» categoryOfRestrictedArea

nature reserve = 4 bird sanctuary = 5 game reserve = 6 seal sanctuary = 7 historic wreck area = 10 research area = 20 fish sanctuary = 22 ecological reserve = 23 environmentally sensitive sea area = 27 particularly sensitive sea area = 28 coral sanctuary = 31 recreation area = 32 military area = 9 navigational aid safety zone = 12 minefield = 14

waiting area = 19

swinging area = 25

port security area = 30

«S100_Codelist»

categoryOfRxN

environmental protection = 3

natural resources or exploitation = !

tags

codelistType = open enumeration

encoding = other: [something]

navigation = 1

security = 5

customs = 6

refuge = 8

port = 10

finance = 11

agriculture = 12

communication = 2

wildlife protection = 4

cargo operation = 7

offshore safety zone = 1

disengagement area = 29

«enumeration» categoryOfVesselTrafficService

Information Service = 1 Traffic Organisation Service = 2 Navigational Assistance Service = Ship Reporting Service = 4 Local Port Service = 5

"enumeration" categoryOfDangerousOrHazardousCargo

IMDG Code Class 1 Div. 1.1 = 1 IMDG Code Class 1 Div. 1.2 = 2 IMDG Code Class 1 Div. 1.3 = 3 IMDG Code Class 1 Div 14 = 4 IMDG Code Class 1 Div. 1.5 = 5 IMDG Code Class 1 Div. 1.6 = 6 IMDG Code Class 2 Div. 2.1 = 7 IMDG Code Class 2 Div. 2.2 = 8 IMDG Code Class 2 Div. 2.3 = 9 IMDG Code Class 3 = 10 IMDG Code Class 4 Div. 4.1 = 11 IMDG Code Class 4 Div. 4.2 = 12 IMDG Code Class 4 Div. 4.3 = 13 IMDG Code Class 5 Div. 5.1 = 14 IMDG Code Class 5 Div. 5.2 = 15 IMDG Code Class 6 Div. 6.1 = 16 IMDG Code Class 6. Div. 6.2 = 17 IMDG Code Class 7 = 18 IMDG Code Class 8 = 19 IMDG Code Class 9 = 20 Harmful Substances in packaged form = 21

«enumeration»

categoryOfRelationship prohibited = 1 not recommended = : permitted = 3

«enumeration» categoryOfText

recommended = 4 required = 5 not required = 6

abstract or summary = 1 extract = 2 full text = 3

new in S-127

«enumeration» categoryOfRecommendedTrack

based on a system of fixed marks = 1 not based on a system of fixed marks =

«enumeration» categoryOfRouteingMeasure

clearing line = 1

archipelagic sea lane = 1 deep water route = 2 fairway system = 3 recommended route = 4 traffic separation scheme = two-way route = 6

«enumeration» categoryOfTrafficSeparationScheme

IMO - adopted = 1 not IMO - adopted = 2

«enumeration» categoryOfSignalStationTraffic

traffic control light = 10

port control = 1 port entry and departure = 2 international port traffic = 3 berthing = 4 dock = 5 lock = 6 flood barrage = 7 bridge passage = 8 dredaina = 9

«enumeration» categoryOfPilot

pilot = 1deep sea = 2 harbour = 3 bar = 4river = 5 channel = 6 lake = 7

«enumeration» categoryOfSignalStationWarning

maritime obstruction = 2 cable = 3 military practice = 4 distress = 5 weather = 6 storm = 7 ice = 8time = 9 tide = 10 tidal stream = 11 tide gauge = 12 tide scale = 13 diving = 14

water level gauge = 15

«enumeration» categoryOfConcentrationOfShippingHazardArea

concentration of merchant shipping = 1 concentration of recreational vessels = 2 concentration of fishing vessels = 3 concentration of military vessels = 4

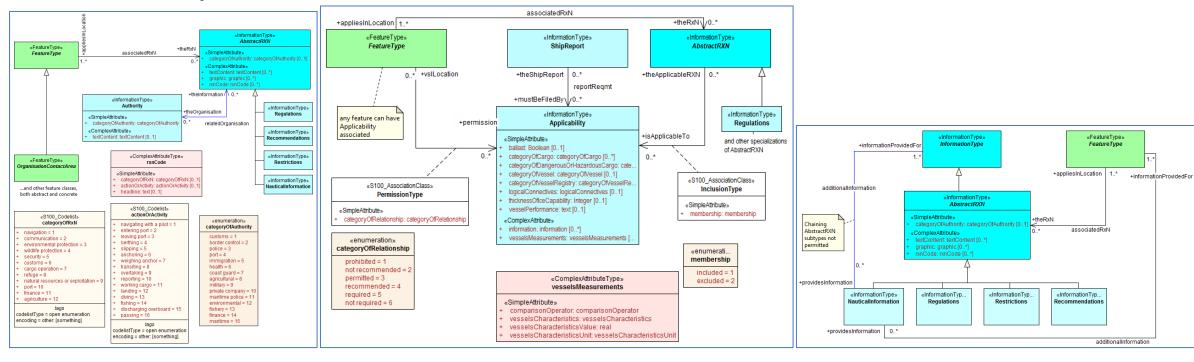
«enumeration» categoryOfMilitaryPracticeArea

tornedo exercise area = 2 submarine exercise area = 3 firing danger area = 4 mine-laying practice area = 5 small arms firing range = 6

enumeration» categoryOfPilotBoardingPlace

boarding by pilot-cruising vessel = boarding by helicopter = 2 pilot comes out from shore = 3

Other parts - like S-122 and S-123



Regulations, etc., for specific features

Regulations, etc., according to vessel Uncategorized supplementary characteristics

information

Addendum: Distribution of data objects to product specifications

- Group discussion How should the types assignment matrix defined in 2012-2013 be updated?
 - Added S-122 (Marine Protected Areas)
 - VTS and Pilot areas included in S-127 (Marine Traffic Management)
 - NAVAREA/METAREA, NAVTEX area, GMDSS area, and INMARSAT area are in S-123 (Radio services)
 - Other revisions to the assignment matrix?