## INTERNATIONAL HYDROGRAPHIC ORGANIZATION

## INTERGOVERNMENTAL OCEANOGRAPHIC COMMISSION (of UNESCO)

## UNDERSEA FEATURE NAME PROPOSAL (See IHO-IOC Publication B-6 and NOTE overleaf)

Note: The boxes will expand as you fill the form.

Name Proposed:	Shixing Seamounts	Ocean or Sea:	South China Sea (SCS)

Geometry that best defines the feature (Yes/No) :						
Point	Line	Polygon	Multiple points	Multiple lines*	Multiple polygons*	Combination of geometries*
		Yes				

\* Geometry should be clearly distinguished when providing the coordinates below.

	Lat. (e.g. 63°32.6'N)	Long. (e.g. 046°21.3'W)
	16°24.8'N (summit)	116°15.6'E (summit)
	16°22.0'N (summit)	116°07.6'E (summit)
	16°18.0′N (bottom)	116°19.7′E (bottom)
	16°19.7′N	116°16.3′E
	16°17.9′N	116°12.6′E
	16°16.8′N	116°05.1′E
	16°11.1′N	116°02.3′E
	16°11.1′N	115°59.2′E
	16°12.6′N	115°56.1′E
Coordinates:	16°18.7′N	115°55.4′E
Coordinates.	16°23.8′N	115°56.3′E
	16°27.3′N	116°01.6′E
	16°26.9′N	116°05.3′E
	16°28.2′N	116°06.9′E
	16°27.6′N	116°09.8′E
	16°29.9′N	116°16.1′E
	16°29.3′N	116°20.4′E
	16°24.7′N	116°24.8′E
	16°18.5′N	116°22.1′E
	16°18.0′N	116°19.7′E

<b>D</b> 4	Maximum Depth:	4195m	Steepness :	15°-20°
Feature Description:	Minimum Depth :	1371m	Shape :	
Description:	Total Relief :	2824m	Dimension/Size :	$52$ km $\times$ 20km

Associated Features:	Shixing Seamounts lies in the middle of the SCS Basin, elongated,
	extending from west to east, it contains 2 seamounts

Chart/Map References:	Shown Named on Map/Chart:	Atlas of Geology and Geophysics of South China Sea (1 : 2 000 000) ,published in 1987 Atlas of Geology and Geophysics of the South China Sea (1 : 2 000 000) ,published in 2015
	Shown Unnamed on Map/Chart:	GEBCO 5.06
	Within Area of Map/Chart:	

<b>Reason for Choice of Name</b> (if a person, state how associated with the feature to be named):	Shixing Seamount has been named in 1986 by Chinese Government. Zhongsha Qundao was marked as Shixing on the nautical chart of Zhenghe, who was a famous navigator of Ming Dynasty in China. This feature is near Zhongsha Qundao, thus named as Shixing Seamount. In 2005, China conducted multi-beam measurement for this seamount again and confirm the feature is seamounts.
--	--

Discovery Facts:	Discovery Date:	1980-1982
Discovery Facis:	Discoverer (Individual, Ship):	R/V Haiyang Erhao

	Date of Survey:	MarSep., 2005
	Survey Ship:	R/V Haiyang Sihao
Currentian Current Data includion	Sounding Equipement:	Multi-beam sounding system (Seabeam 2112)
Supporting Survey Data, including Track Controls:	Type of Navigation:	DGPS
	Estimated Horizontal Accuracy, in nautical miles (M):	<=0.08 nm
	Survey Track Spacing:	5.5nm
	Supporting material can be submitted	as Annex in analog or digital form.

	Name(s):	Huang Wenxing, Zhu Benduo
	Date:	Aug. 1st, 2017
	E-mail:	Zhubenduo@163.com
Proposer(s):	Organization and Address:	Guangzhou Marine Geological Survey, China Geological Survey. No.188 Guanghai Rd., Huangpu District, Guangzhou, China.
	Concurrer (name, e-mail, organization and address):	

Remarks:	The proposal has been reviewed and approved by Sub-Committee on Undersea Feature Names of China Committee on Geographical
	Names(CCUFN).
	NO.1 Fuxingmengwai Street, Xicheng District, Beijing, China, 100860
	heyunxu@sina.com

NOTE: This form should be forwarded, when completed:

a) If the undersea feature is located <u>inside the external limit</u> of the territorial sea:
to your "National Authority for Approval of Undersea Feature Names" (see Publication B-6) or, if this does not exist or is not known, either to the IHO or to the IOC (see addresses below);

## b) If at least 50 % of the undersea feature is located <u>outside the external limits</u> of the territorial sea:

- to the IHO or to the IOC, at the following addresses :

International Hydrographic Organization (IHO)	Intergovernmental Oceanographic Commission (IOC)
4b, Quai Antoine 1er	UNESCO
B.P. 445	Place de Fontenoy
MC 98011 MONACO CEDEX	75700 PARIS
Principality of MONACO	France
Fax: +377 93 10 81 40	Fax: +33 1 45 68 58 12
E-mail: info@iho.int	E-mail: info@unesco.org
Web: <u>www.iho.int</u>	Web: http://ioc-unesco.org/

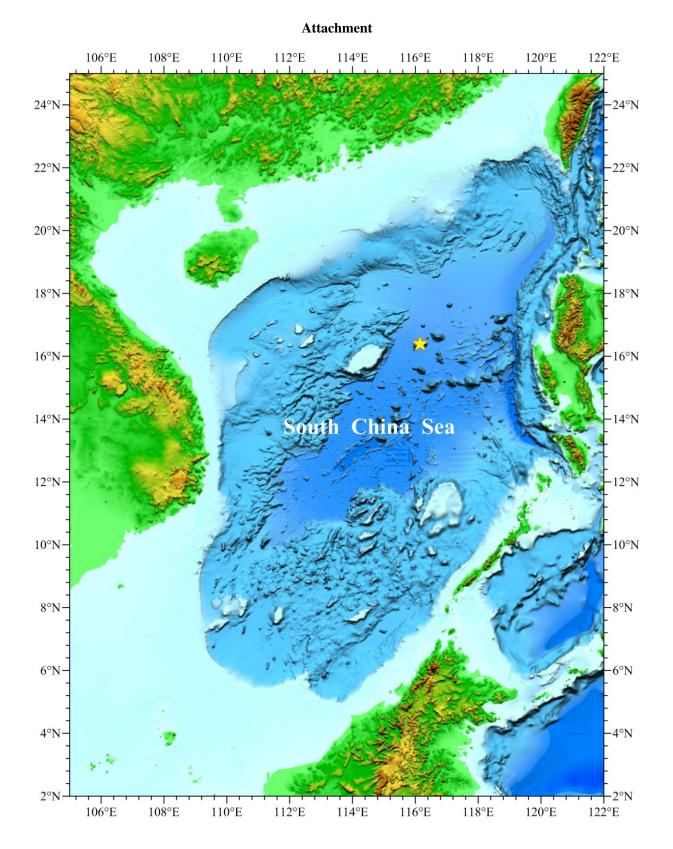


Fig.1 Index map showing the location of Shixing Seamounts

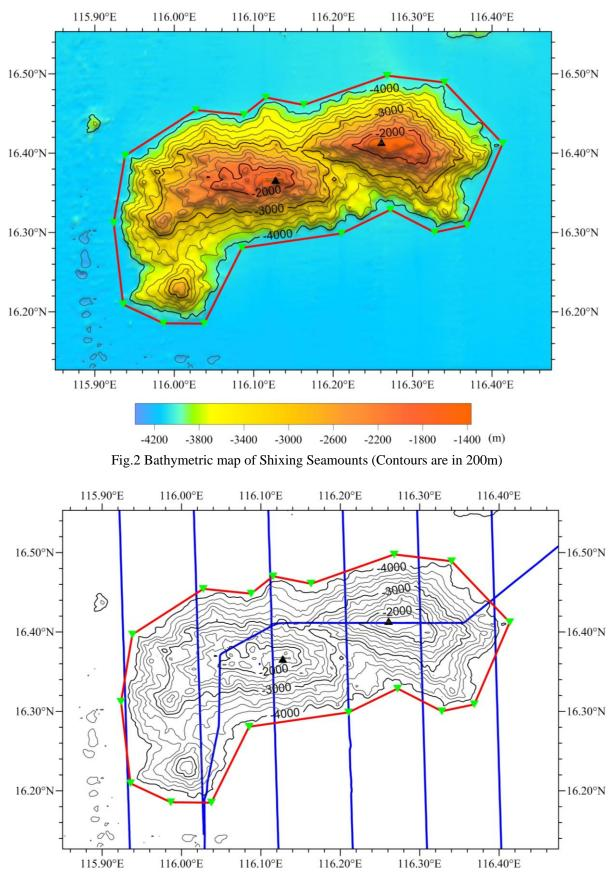
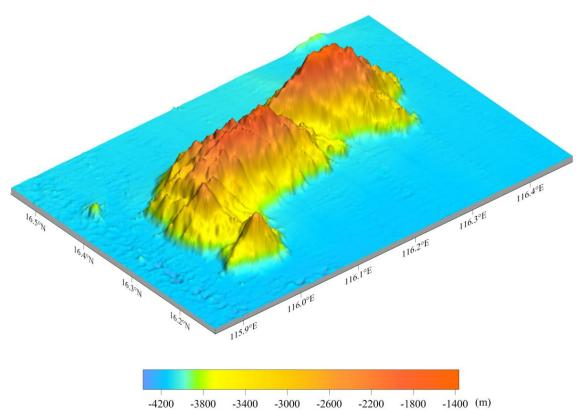


Fig.3 Bathymetric map of Shixing Seamounts overlain with track lines (Contours are in 200m, blue lines for the track lines)



-4200 -3800 -3400 -3000 -2600 -2200 -1800 Fig.4 3-D bathymetric map of Shixing Seamounts

