INTERNATIONAL HYDROGRAPHIC ORGANIZATION

INTERGOVERNMENTAL OCEANOGRAPHIC COMMISSION (of UNESCO)

UNDERSEA FEATURE NAME PROPOSAL (See IHO-IOC Publication B-6 and NOTE overleaf)

Note: The boxes will expand as you fill the form.

Name Proposed: Wanhu Seamount	Ocean or Sea:	South China Sea (SCS)

Geometry that b	est defines the fea	ature (Yes/No) :				
Point	Line	Polygon	Multiple points	Multiple lines*	Multiple polygons*	Combination of geometries*
		Yes				

* Geometry should be clearly distinguished when providing the coordinates below.

	Lat. (e.g. 63°32.6'N)	Long. (e.g. 046°21.3'W)
	18 06.5'N (summit)	111°45.4′E (summit)
	18°05.9′N (bottom)	111°42.5′E (bottom)
	18°07.7′N	111°41.4′E
	18°09.1′N	111°41.6′E
	18°09.6′N	111°42.5′E
	18°08.2′N	111°45.3′E
	18°09.2′N	111°46.8′E
Coordinates:	18°08.8′N	111°50.1′E
	18°07.6′N	111°53.4′E
	18°05.8′N	111°54.6′E
	18°05.4′N	111°53.4′E
	18°03.8′N	111°50.1′E
	18°04.1′N	111°45.4′E
	18°04.8′N	111°45.0′E
	18°05.9′N	111°42.5′E

Facture	Maximum Depth:	2250m	Steepness :	8 °-15 °
Description:	Minimum Depth :	1207m	Shape :	
Description:	Total Relief :	1043m	Dimension/Size :	24km ×10km

Associated Features:	Wanhu Seamount lies in the Northern SCS Slope. The seamount is	
	elongated, extending from west to east.	

Chart/Map References:	Shown Named on Map/Chart:	Atlas of Geology and Geophysics of the South China Sea (1 : 2 000 000), published in 2015
	Shown Unnamed on Map/Chart:	GEBCO 5.06
	Within Area of Map/Chart:	

Reason for Choice of Name (if a person, state how associated with the feature to be named):	Wanhu Seamount is named after Wanhu (AD 17th century, year of birth and death is unknown), a scientist of Ming Dynasty in China. Formerly known as Tao Chengdao, Wanhu is the title of his official position. Wanhu drove a rocket made by himself, holding two large kites on both hands, trying to take off to explore the space through using the power of the rocket thrust and kites. Unfortunately the rocket exploded and Wanhu was sacrificed. The International Astronomical Union named a crater on the moon as Wanhu Crater in memory of Wanhu. This seamount is named
--	--

aftan Manhai	to compare and challed	h	
atter vvannu	to commemorate his	praveness as a s	space bioneer
antor marinia,		brareneoo ao a	

Discovery Facts:	Discovery Date:	Apr.2009
Discovery Facts:	Discoverer (Individual, Ship):	R/V Haiyang Sihao

	Date of Survey:	Apr.2009
	Survey Ship:	R/V Haiyang Sihao
	Sounding Equipement:	Multi-beam sounding system (Seabeam2112)
Supporting Survey Data, including Track Controls:	Type of Navigation:	DGPS
Track Controls.	Estimated Horizontal Accuracy, in nautical miles (M):	<=0.08 nm
	Survey Track Spacing:	2.5nm
	Supporting material can be submitted as Annex in analog or digital form.	

	Name(s):	Zhu Benduo, Zhang Huodai
	Date:	Aug. 1st, 2017
	E-mail:	Zhubenduo@163.com
Proposer(s):	Organization and Address:	Guangzhou Marine Geological Survey, China Geological Survey. No.188 Guanghai Rd., Huangpu District, Guangzhou, China.
	Concurrer (name, e-mail, organization and address):	

Remarks:	The proposal has been reviewed and approved by Sub-Committee on Undersea Feature Names of China Committee on Geographical Names (CCUFN) No.1 Fuxingmenwai Ave. Beijing 100860
	heyunxu@sina.com

NOTE: This form should be forwarded, when completed:

a) If the undersea feature is located <u>inside the external limit</u> of the territorial sea: to your "National Authority for Approval of Undersea Feature Names" (see Publication B-6) or, if this does not exist or is not known, either to the IHO or to the IOC (see addresses below);

b) If at least 50 % of the undersea feature is located <u>outside the external limits</u> of the territorial sea:

- to the IHO or to the IOC, at the following addresses :

International Hydrographic Organization (IHO)	Intergovernmental Oceanographic Commission (IOC)
4b, Quai Antoine 1er	UNESCO
B.P. 445	Place de Fontenoy
MC 98011 MONACO CEDEX	75700 PARIS
Principality of MONACO	France
Fax: +377 93 10 81 40	Fax: +33 1 45 68 58 12
E-mail: <u>info@iho.int</u>	E-mail: info@unesco.org
Web: <u>www.iho.int</u>	Web: http://ioc-unesco.org/

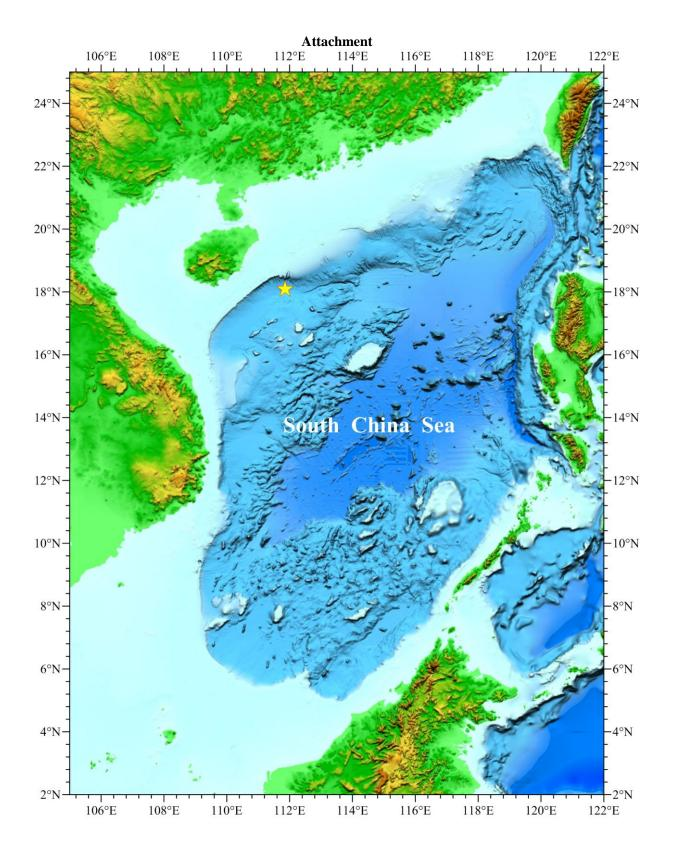


Fig.1 Index map showing the location of Wanhu Seamount

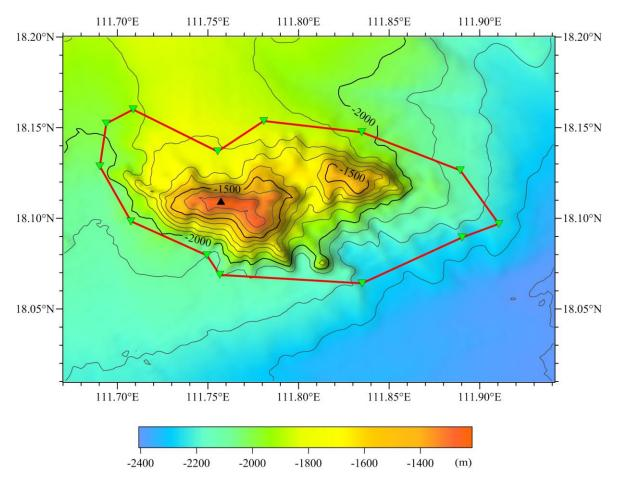


Fig.2 Bathymetric map of Wanhu Seamount (Contours are in 100m)

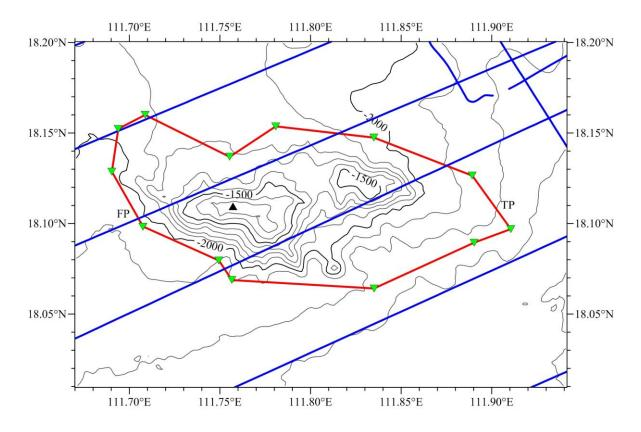
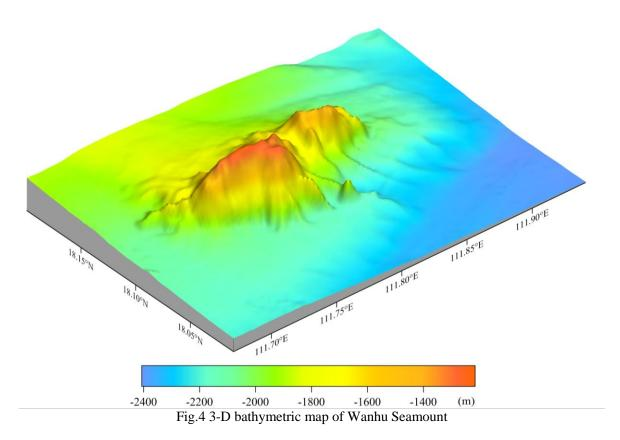


Fig.3 Bathymetric map of Wanhu Seamount overlain with track lines (Contours are in 100m, blue lines for the track lines)



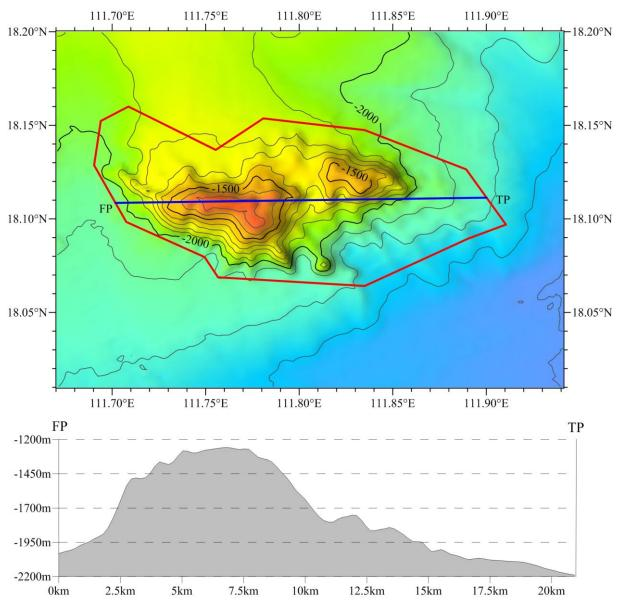


Fig.5 Profile map of Wanhu Seamount