

France National Report to MACHC

Varadero - Cuba

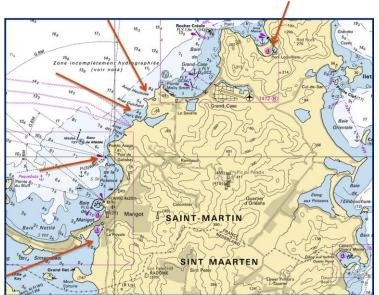
30/11/2017



No survey planned and conducted in the MACHC area in 2017

Except local surveys right after IRMA hurricane in October 2017 (response phase)

See Agenda 10 MACHC Response to Disasters

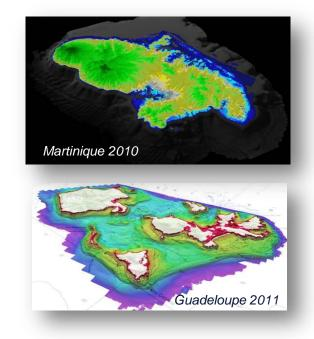


Several third parties surveys on French waters received in 2017 (French Guyana and St Martin)

SURVEY PLAN 2018-2020



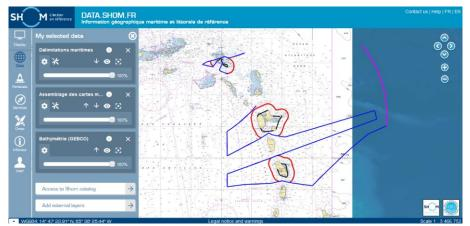
Combined topo-bathymetric lidar survey of the French Collectivity of Saint-Martin expected in 2018 *Any opportunity to liaise with others parties ?*



3 months survey planned in French Guyana in 2018. Pursue of survey works in coastal waters of St. Martin and St. Barthélémy in 2020.

MSDI DEVELOPMENTS SHOM GIS DATA PORTALS



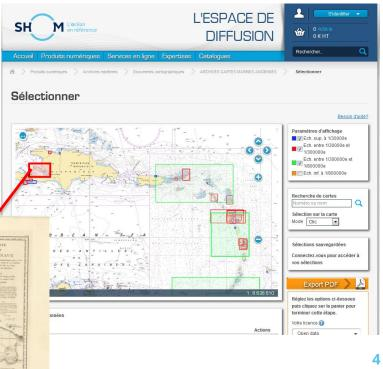


administrative and territorial limits

Regularly updated with new data and products and some more to come !



Shom's portals Data.shom.fr Diffusion.shom.fr



30 November, 2017



- Surge forecast and real-time sea level observation
- Immediate cartographic actions
- Immediate assessment of damages (response phase)
- Long term recovery phase: planned

See Agenda 10 MACHC Response to Disasters





2017: Shom New visual identity

SH L'océan en référence



Adresse postale 13 rue du Chatellier CS 92803 29228 Brest CEDEX 2

Internet www.shom.fr data.shom.fr diffusion.shom.fr

Renseignements Tel. +33 (0) 2 56 312 312