

National Report of Finland

Executive Summary

This Report highlights the main activities and achievements of the Finnish Hydrographic Office since NHC 60th Conference in April 2016.

- Hydrographic surveys have been performed as planned.
- Production of nautical charts has been performed as planned
- Project for developing Bathymetric Database has started. Project for renewal of the Nautical Chart Production System is on the way. Projects for Source Data Management and Online Publication systems are completed.

1. Finnish Hydrographic Office

No changes in organisation since last meeting. Staff is now about 50 including 6 consultants. Annual budget for hydrographic activities is about 10 million euros.

The FHO has working according to the Quality Management System based on the ISO 9001 standard.

2. Hydrographic surveys

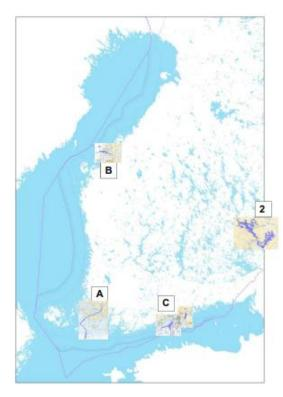
Finland has succeeded to fulfil the HELCOM ministerial meetings 2001, 2007, 2010 and 2013 decisions on category I and II fairways and shipping routes re-surveys up to today's IHO S-44 ed5 standard. The status at the end of June 2016 was 100%, totalling about 62.000 km². Although a milestone has been succeeded, some re-survey needs will eventually come.

There were open procurements for three survey tasks; on Shipping Fairways (VAYLA2016) as part of the EU TEN-T CEF funding program FAMOS Freja and on inland lake area in Lake Saimaa Savonlinna - Varkaus 2016 (SAVA2015). In the <u>Table 1</u> there are statistics of 2015 on these tasks. In <u>Fig.1</u> there are shown the surveyed HELCOM areas in 2014 and 2015 and <u>Fig.2</u> shows the re-survey status in Finnish territorial sea and EEZ area.

Task	Surveyed by	Multibea m [Km ²]	Line sounding [Km ²]
VAYLA2016	Meritaito Oy	300	
Lake Survey 2016 SAVA2016	IIC Technolo- gies Ltd	270	134

Table 1: Survey statistics for 2016.







<u>Fig. 1</u>. HELCOM hydrographic Surveys (A, B and C) in 2016 and inland waters 2016 (2).

<u>Fig. 2</u>. Hydrographic re-survey coverage in 2016

The Finnish part of the HELCOM-BSHC Revised Harmonised Hydrographic Re-Survey Scheme has been enhanced and the database updated. The HELCOM survey plan has been the driving force to perform the hydrographic surveys in Finnish waters. As a total Baltic Sea re-survey scheme, the requirements of the HELCOM Moscow 2010 Ministerial Declaration are in progress in all Baltic Sea countries.

Co-operation with Swedish Maritime Administration in procurement and service provider work supervision has been most helpful.

Finland is participating into a EU INEA CEF Transport TEN-T grant program FAMOS Freja (2014-2016) and FAMOS Odin (2017-2018) application, headed by Swedish Maritime Administration for support on completing the HELCOM Cat I&II surveys.

Link to Finnish Transport Agency Hydrographic Survey Program 2015-2020

Hydrographic data processing and management

The renewal of the Bathymetric database is continuing. Bathymetric Data Management System (MERTA) will be a system for validating, handling, storing hydrographic survey data and creating surface models and other deliverable data products out of it. Merta system purchase contract signed December 2016 with Teledyne Caris Inc and the installation and configuration of the pilot system started at the end of 2016. The aim is that Merta will be taken into use February 2018.

External human resources have been rent from private companies in order to ease workload on data processing and validation tasks.



61^{tst} NHC Conference 6-8 March 2017 Elsinore, Denmark Agenda Item B.3 National Report Finland

Several data sets of bathymetric data have been provided for the Baltic Sea Depth Model within the limits of Finnish national legislation. Information will be updated continuously after new surveys.

3. Nautical Charts

Printed charts

Printed charts in 2016 have been produced generally according to the plans. New editions were published on two chart series (A Viipuri-Helsinki, Gulf of Finland and M Savonlinna-Kuopio-Iisalmi, Saimaa Inland Waters) and on 16 nautical charts. Two new general charts numbers 955 and 956 (1:250 000) from Sea of Bothnia were published.

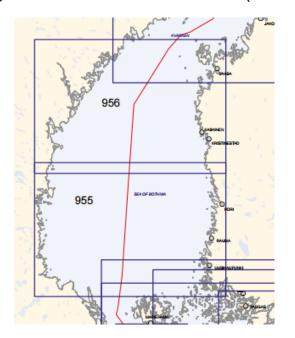


Fig.3. New general charts 955 and 956 were published in 2016

Published printed charts	2011	2012	2013	2014	2015	2016
General charts	1	3	2	4	3	3
Approach charts	11	10	18	13	11	7
Harbour charts	4	6	10	8	2	4
Chart series	3	3	3	4	2	2
Other charts	1			-		

<u>Table 2</u> Statistics of published New Editions of Finnish nautical charts in 2011 – 2016.

In 2017 new nautical chart serie for yachtsmen, F (Merenkurkku, Kvarken) will be published. New INT chart 1210/ FI954 (1:250 000) according original INT -scheme will be published during Spring 2017. Link to a new chart catalogue 2017.



61^{tst} NHC Conference 6-8 March 2017 Elsinore, Denmark



Fig.4. New edition of nautical chart serie F for leisure craft spring 2017. New surveys

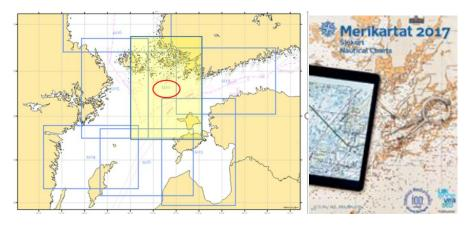


Fig.5. New INT chart 1210 (FI 954) 2017. New Chart catalogue.

Statistics for sold charts are shown below in <u>Table 3</u>. In addition to these there are many adopted charts sold by UKHO. There was a big drop on the sales of paper charts.

Chart product (printed)	2011	2012	2013	2014	2015	2016
International traffic						
General charts	1772	1620	1977	1984	1874	1241
Coastal charts						
Approach charts	3580	5379	4943	5434	3939	2800
Harbour charts	732	1267	1313	2162	718	991
Chart series (inland areas)	2103	1998	1490	1538	1412	1525
Domestic traffic						
General & approach charts	1384	1000	748	645	747	341
Chart series (sea areas)	11695	11116	11489	12600	16574	7419
Chart series (inland areas)	1862	1503	1913	2496	1750	698
Other charts	5	0	0	0	74	28
Total sold copies	23470	24006	24078	26 859	27088	15043

<u>Table 3</u> Statistics of sold Finnish nautical charts in 2011 – 2016.

Sales reduction has contributed etc.:

- change of publishing house
- increased use of ENC on SOLAS vessels and digital charts in chart plotters
- economic downturn
- limited number new editions of most selling charts



The new contract for printing, marketing and delivering paper charts by John Nurminen Marine came into effect from the beginning of 2016. The new agreement reduced the end-user prices fell by 6 %.

ENC production and distribution

ENC production and distribution has been realized mainly according to the plans. In 2016 17 new cells and 38 new editions have been released. The new cells focused mainly in inland waters (Saimaa Lake area). The number of sold ENCs increased 16 % and amount of ships using ENCs increased 19 % in 2016. The number of ENC Statistics are shown in <u>Table 4</u> and <u>Table 5</u>.

Released ENCs	2011	2012	2013	2014	2015	2016
Total amount of ENC sells	205	192	180	175	189	202
New ENCs	14	8	4	3	25	17
New editions	1	44	33	43	48	38

Table 4. Statistics of produced Finnish ENCs

Use of ENC	2011	2012	2013	2014	2015	2016
ENCs sold annually (excluded trial and demo usage)	47430	50832	61022	69982	77533	89927
No of ships(annually)	1772	1769	1908	2270	2713	3212
No of customers (annually)	498	595	669	793	898	1054

Table 5: Statistics for the use of Finnish ENCs

A service for governmental users i.e. the Finnish Navy and the Finnish Coast Guard and also for derived product producer's use was taken into operational use 2016.

Quality control of ENCs has been further improved in the chart production process. Some software tools for hydrographic data quality control and operation guidance have been enhanced.

Chart data processing and management

The new version for Source data management "*LOKI*" was completed in April 2016. "*LOKI*" speeds up performance of passing through time of source data, offers better tools for analysing source data and control of workflow. The new version includes NtMonline publication system. Service was taken into use Jan 2017.

Study to determine product specifications for Bathymetric Surface model (S-102), is going on as a part of FTA's Digitalization/Smart Marine Fairway -program.

External human resources have been rent from private companies in order to ease workload on depth data processing to the chart database and quality assurance of printed charts and ENC.



4. Nautical publications

NtMs has been published according to the plans. Notices to Mariners are distributed from website as download service (PDF), free of charge. In the beginning of 2017 the additional NtM Online web-service was opened, with capability of viewing the Notices filtered by time of publication, area or charts affected.

All printed Lists of Lights were substituted by downloadable online publications in 2016. The tables of lights are separated into two different publications for coastal areas and inland waterways. The Saimaa area is now included as a part of the publication for inland waterways.

Statistics of nautical publications are shown in *Table 6*.

Publication / Service	2010	2011	2012	2013	2014	2015	2016
Notices to Mariners, volume ofpublications	28	31	32	33	34	34	35
Number of NtM Notices	596	680	398	422	397	391	366
Number of ER-updates	477	766	449	431	534	594	504

 Table 6:
 Statistics for nautical publications

5. MSI

Finnish Transport Agency is responsible for safety radio communications in Finnish territorial waters and for distress radio communications in the deep channels of the Saimaa waterways system.

In total 237 navigational warnings were published during 2016. From February 2015 also local warnings are read in Turku Radio only in english (in web-service also in Finnish and in Swedish).

Publication / Service	2010	2011	2012	2013	2014	2015	2016
Navigational Warnings	244	248	412	276	234	236	237

Table 7: Statistics for navigational warnings

6. C-55

C-55 will be updated in Feb 2017.

7. Capacity building

Nothing to report.

8. Oceanographic activities

FHO has completed the research project "Transition to Baltic Sea Chart Datum 2000". The implementation project "New vertical chart reference N2000" will start with KickOff meeting on 2. March 2017.



The FHO is chairing BSHC Chart Datum Working Group (CDWG). The CDWG work concerns harmonization of the vertical datum in the Baltic Sea nautical charts and other navigational products.

The FHO has acquired shipborne gravity surveys in the Sea of Bothnia during 24 September to 30 October 2015. Gravity surveys are done within FAMOS activity 2 geoid modelling for the Baltic Sea supporting the transition to the Baltic Sea Chart Datum 2000. Gravity surveys consists around 3800 km survey line length. Surveys have been done in co-operation with the Finnish Geospatial Research Institute of National Land Survey and Deutsches GeoForschungs Zentrum using Meritaito Ltd as a contractor for survey vessel.

9. Other activities

Based on the updated Bilateral Arrangement the adoptions by UKHO have been expanded. Arrangement with Sweden has updated and arrangement with Estonia is under is under review.

The FHO has continued the development of "Open Data" services. The new WMTS-service was released with a licensing of creative commons terms and conditions <u>link</u>.

Finland is participating to the following IHO Committees and WGs: HSSC, IRCC/WEND-WG (representing BSHC), IRCC/MSDIWG, HSSC/ENCWG, HSSHC/S-100 WG, HSSC/DQWG (Chair), HSSC/NCWG (Chair), HSSC/NIPWG, HSSC/TMCWG, HSSC/S-101PT, HSSC/UKCMPT, BSHC, NHC, ARHC (Observer/Associate member), BSHC/CDWG (Chair), BSHC/BSICCWG (Chair), BSHC/BSDIWG, BSHC/BS-NSMSDIWG, BSHC-HELCOM/MWG (Chair), NHC/NCPEG, NHC/Workshop on validation of multi-beam data and ARHC/technical committee.

Finland is member of PRIMAR and is actively participating Advisory committee and its WGs.

In 2017 Finnish Hydrographic Office celebrates 100 -years independency of Finnish State and Hydrography.



10. Conclusions

This report highlights the main activities of the Finnish Hydrographic Office since NHC 60th Conference in April 2016.