

8th Meeting of the IHO Council

Information Paper (Canada)

C8-07.5A Canadian S-100 International Sea Trials Area

C-8, IHO Secretariat, Monaco, 15 – 17 October 2024

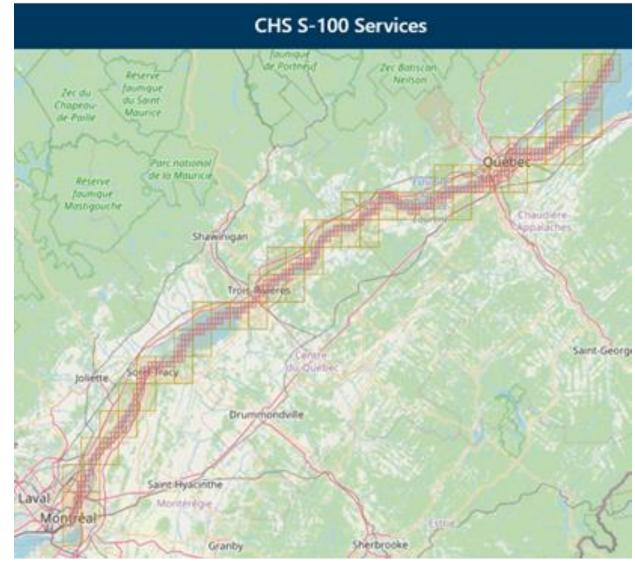


IHO CANADIAN S-100 INTERNATIONAL SEA TRIALS AREA

International Hydrographic Organization

- June to November 2025
- St-Lawrence River
- Route Monitoring Layers





Map data © Leaflet, ESRI, Garmin, Open StreetMap Contributors, the GIS User Community

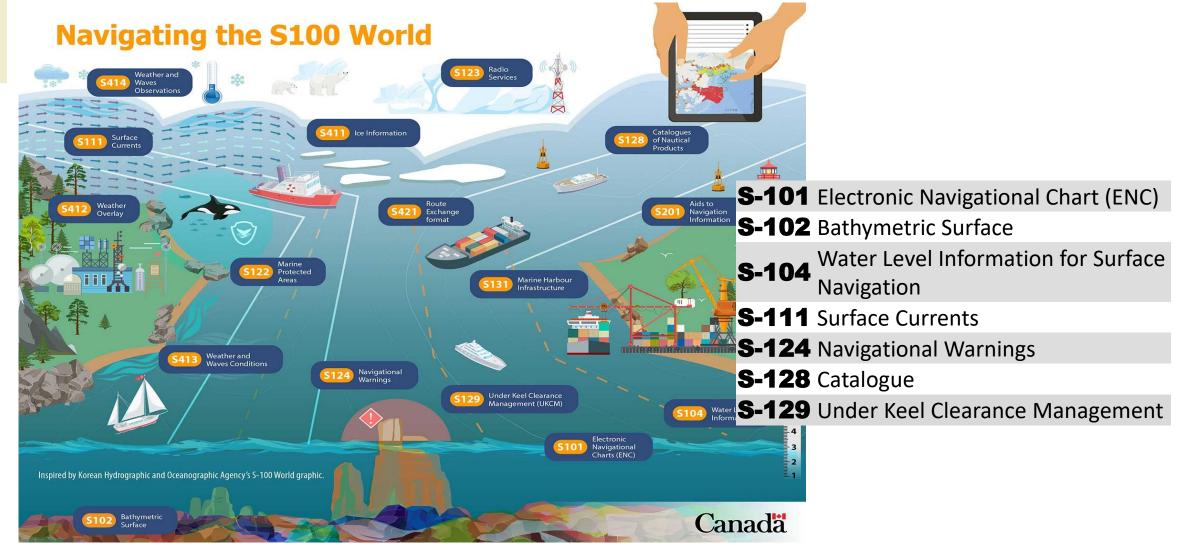
Map Data ©2024 Google

C-8, IHO Secretariat, Monaco, 15 - 17 October 2024



IHO S-100 PHASE 1: ROUTE MONITORING LAYERS

International Hydrographic Organization



C-8, IHO Secretariat, Monaco, 15 – 17 October 2024




IHO CANADIAN S-100 SEA TRIALS - DATA SERVICE

International Hydrographic Organization

- CHS, Teledyne-CARIS & PRIMAR will offer a dedicated, live Data Service - free of charge for the duration of the trials
- Registration is required
- Official Government of Canada S-100 data, all operational IHO specifications
- Welcome feedback throughout the duration of the trials







C-8, IHO Secretariat, Monaco, 15 – 17 October 2024



IHO CANADIAN S-100 SEA TRIALS - TIMELINE

International Hydrographic Organization

- Mid-November 2024: Technical information sessions (online) -To be announced
- February 2025: Trial registration opens
- Spring 2025: Dataset portfolio finalized
- June 2025: Data service comes online
- November 2025: trial period ends
- Ongoing feedback mechanism



IHO LIST OF ACTIONS TO BE CONSIDERED BY COUNCIL

International Hydrographic Organization

- Note the report
- Invite the IHO Secretariat to issue an IHO CL informing IHO MS pointing to the website for the CHS St Lawrence S-100 International Sea Trial Area, which will include the registration platform. MS will be invited to share the invitation with industry and other interested parties.