

19th Conference of the IHO Hydrographic Commission on Antarctica

National Report (HCA Argentina)

Agenda item 07.2Aa





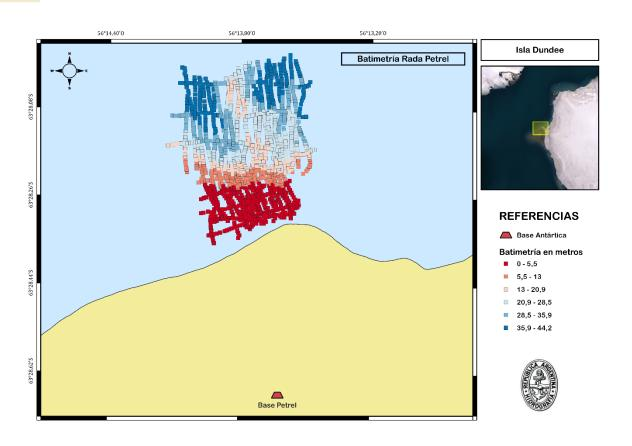
International Hydrographic Organization

- · Requirements identified
- We have received the request to produce the Camara panel and the Petrel Nautical Chart (INT 9115) (AR407630), where a new dock is going to be constructed.



International Hydrographic Organization

Areas surveyed

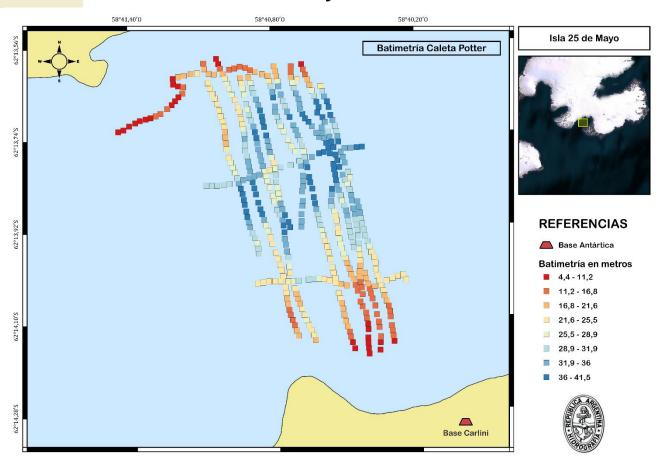


Dundee Island Single beam bathymetry surveyed 14 February, 2023



International Hydrographic Organization

Areas surveyed

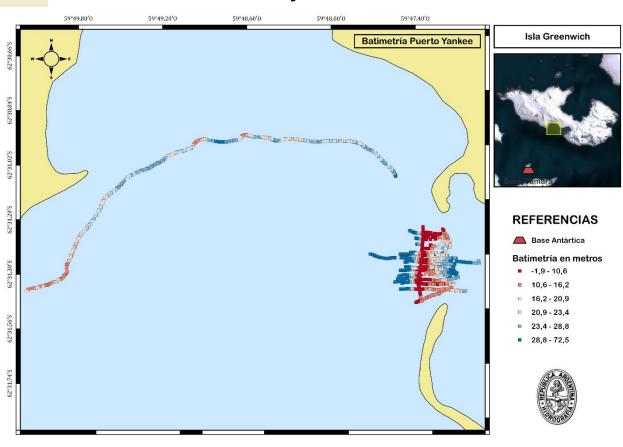


25 de Mayo Island Single beam bathymetry surveyed 12 February, 2023



International Hydrographic Organization

Areas surveyed

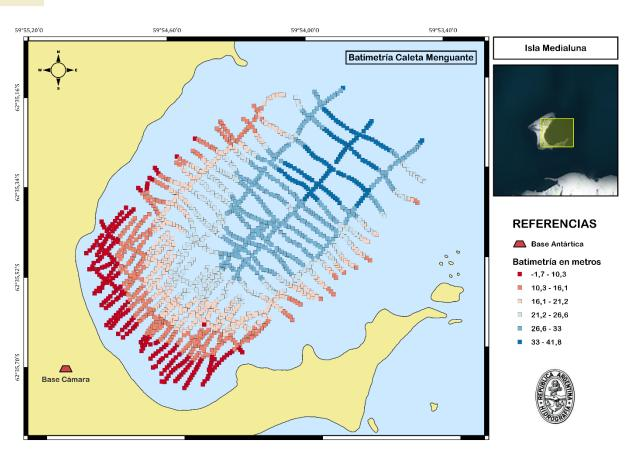


Greenwich Island Single beam bathymetry surveyed 24 February, 2023



International Hydrographic Organization

Areas surveyed

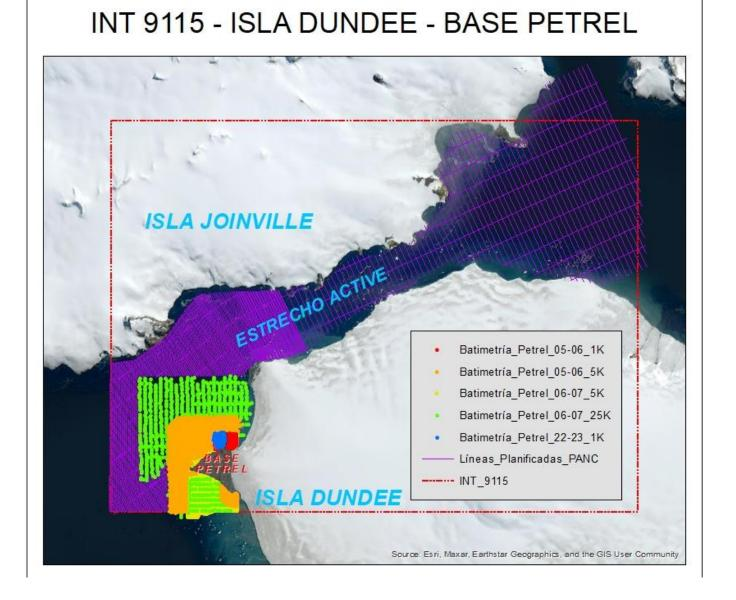


Medialuna Island Single beam bathymetry surveyed 03 and 04 March, 2023



International Hydrographic Organization

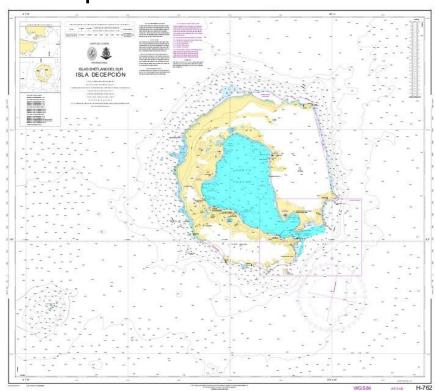
Surveyed areas





International Hydrographic Organization

New charts produced (INT, national, ENC)
The new edition of the Isla Decepción (both paper and ENC) is currently under production



We have included a bathymetry recieved from the SHOA (Chile Hydrographic Office).



International Hydrographic Organization

Recommendations, Actions to be considered by HCA:

- Take note of this report