

19th Conference of the IHO Hydrographic Commission on Antarctica



Colombia National Report (HCA Member State)



Dirección General Marítima
Centro de Investigaciones Oceanográficas e Hidrográficas del Caribe



Surveys and charting progress in Antarctica since HCA-18 (May 2022)

International Hydrographic Organization **Identified requirements**

Work together with CHA Members

Surveyed areas (Fig. 1)

- Gerlache Strait and Bluff Island to Emma Island
- Isla de Dos Mogotes (71 km².) UKHO

New charts produced (INT, national, ENC)

NTR

Risk assessment studies.

NTR.

Impact of ATCM Resolutions (such as ATCM42, Resolution 6 (2019) on surveys, data collection and sharing.

CO will continue development research with the aim to contribute ATCM

Metadata forwarded to HCA HPWG / HCA GIS?

The Data will be sent to DCDB-IHO and GEBCO Seabed2030, UKHO and SHOA





IHO Study Area - Research Support

International Hydrographic Organization

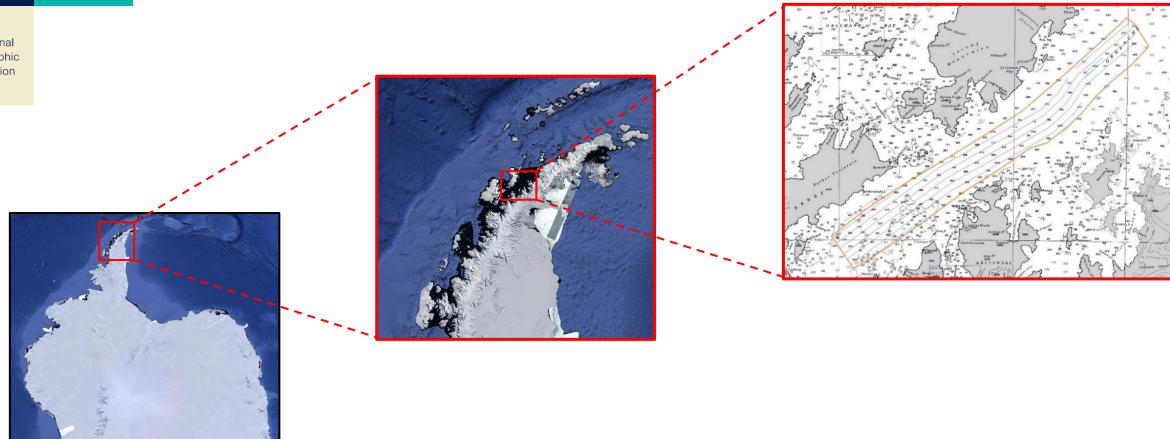


Fig. 1 Gerlache Strait and Bluff Island to Emma Island survey.



Relations with Other Organizations

International Hydrographic Organization

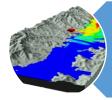




Scientific and polar institutes
There is no direct relationship, but in the X Expedition close collaboration has been received from: Ecuador, Chile, United Kingdom and Ukraine.



Cruise vessels→ ARC Simón Bolívar, a scientific-marine research vessel built in Colombia, had an outstanding performance in the 10th CO Expedition.



Hydrographic data received from other organizations→ Navigational and tidal information from the Chilean Navy.



Seabed 2030→ CO collaborates in the development of this project.



IHO Planned Activities for 2024-2025

International Hydrographic Organization

New surveys,
coordination with other
bodies.
With GIS HCA and

capabilities valuables.

New charts.

Own, not yet.

Priorities.

In hydrography: Analysis of area surveyed. In other researches: books, articles and papers for share with all.

Plans for a coordinated development of S-100 products and Electronic Navigational Data Services (ENDS) in the region*. Not yet. Available to work with others MS as

apprentice.

2024

*See WENDWG14 List of Decisions and Actions

2025



Other matters of relevance to HCA, particular issues that may require HCA consideration and/or may need to be reported to IRCC

International Hydrographic Organization



Matters of relevance:

- Activities in relation to climate change → Oceanographic and Meteorological Research.
- Initial inputs for discussion under HCA-19→ agenda item 8.1 (revision of the Strategic Plan in relation to HCA activities).
- Participation envisaged in ATCM-46, Kochi, India→ CCO.

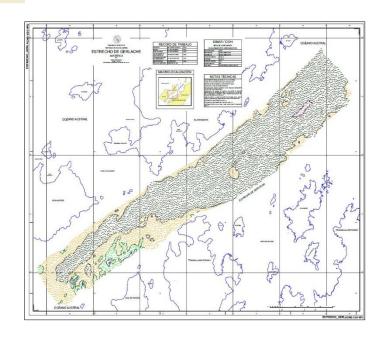
Recommendations and actions to be considered:

- CO hopes to continue working with MS HCA in researches contributing with the environmental preservation.
- MS are welcome to work with CO.



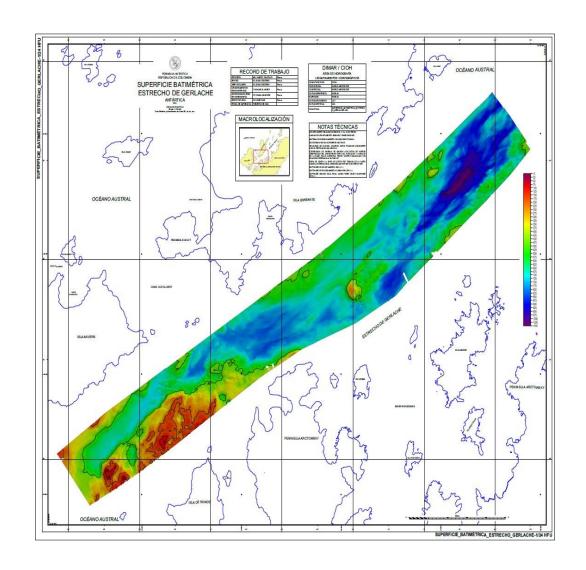


International Hydrographic Organization



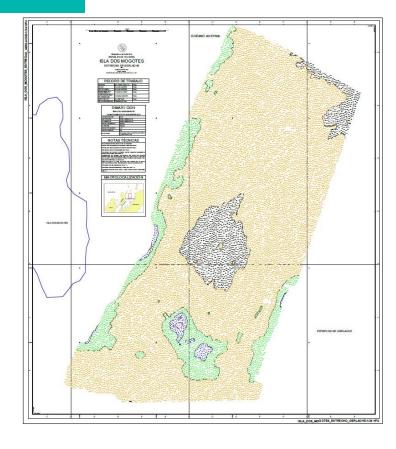
NML: 167 MNL. Cover area: 422 km2.

Survey: 1A According S44 OHI.



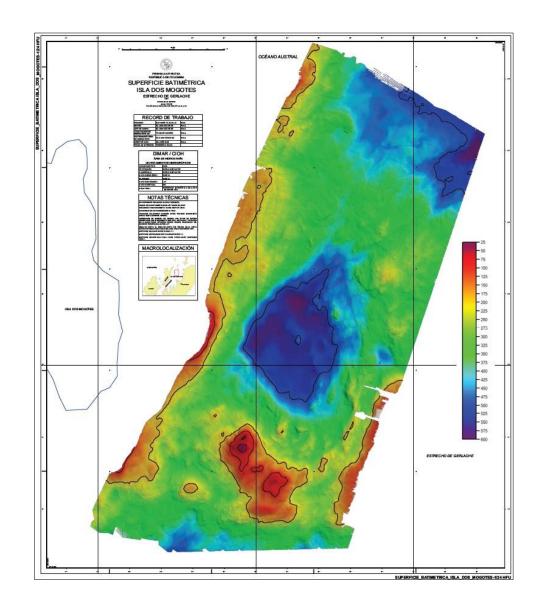


International Hydrographic Organization



Lines covered: 41 MNL. Cover area: 71 Km2.

Survey: 1A according S44 OHI.





Our Vessel made in Colombia

International Hydrographic Organization



HCA-19, Venice, Italy (hybrid), 15 – 18 April 2024