PRIMAR

PRIMAR RENC Update to EAtHC18

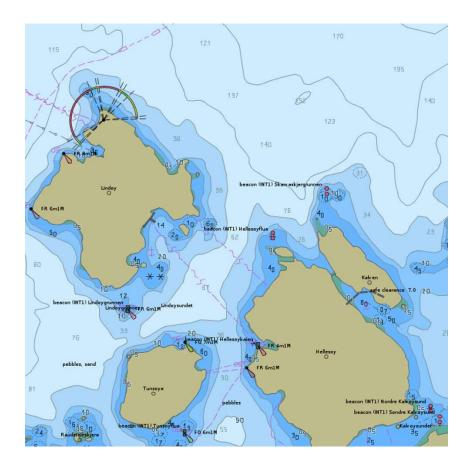
Hans Chr. Lauritzen – Director PRIMAR

Operated by the Norwegian Mapping Authority, Hydrographic Service



What is **PRIMAR**?

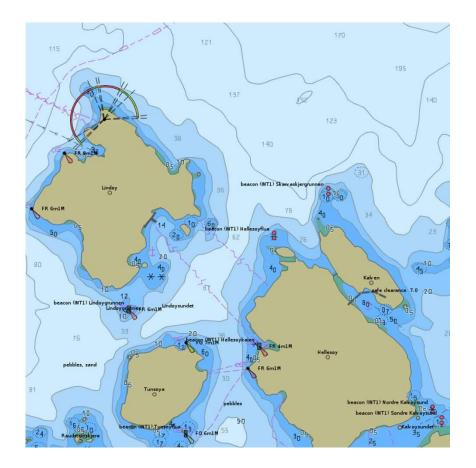
- A Regional ENC Coordinating Centre (RENC)
- Established in 1999
- Operated on a non-profit basis by the Norwegian Hydrographic Service in close cooperation with Electronic Chart Centre (ECC).
- Located in Stavanger, Norway





What does **PRIMAR**?

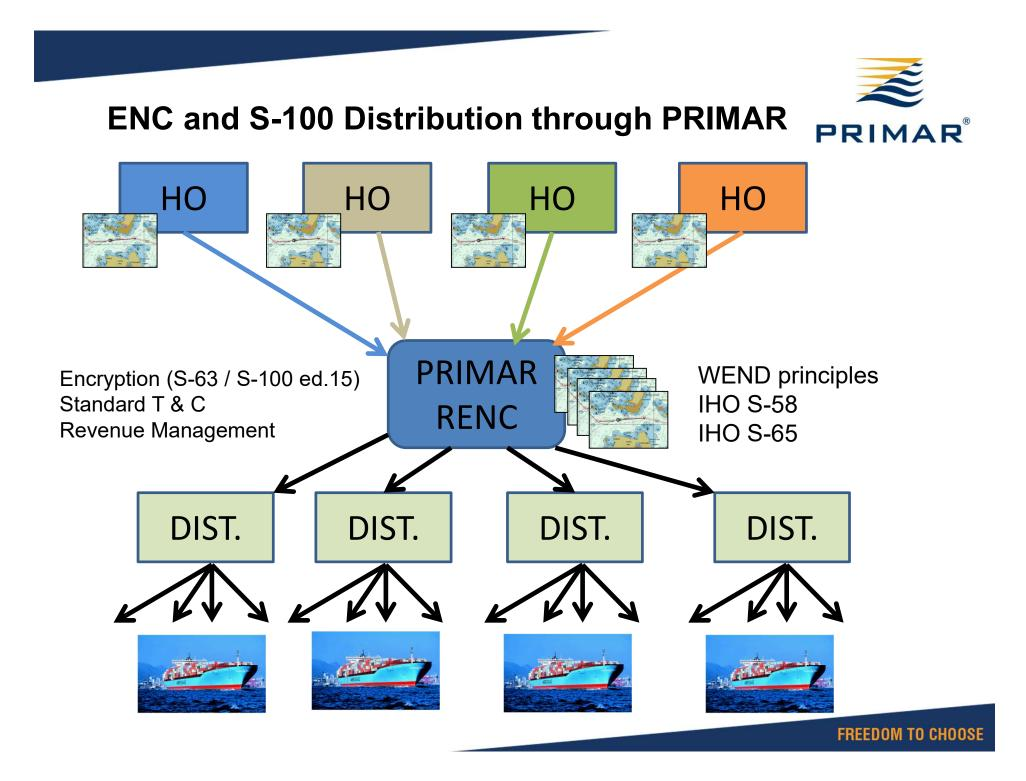
- Provides a consistent and reliable electronic navigational chart (ENC) and S-100 service world-wide.
- Fully compliant with IHO guidelines, principles and standards.
- PRIMAR RENC:
 - 17 members
 - ENCs from more than 70 different nations available in the PRIMAR ENC service.



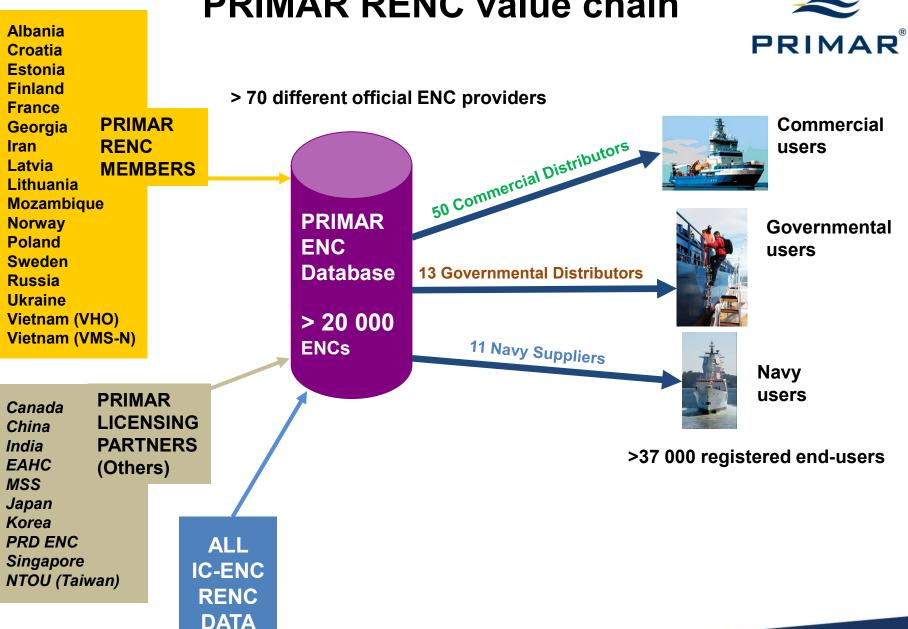


PRIMAR Governance

- All PRIMAR member nations are part of the PRIMAR Advisory Committee (PAC).
 - PAC has annual meetings.
 - Guidance and decisions on strategic, financial and technical issues.
 - The position of PAC Chair and Vice Chair rotates amongst the member nations.
- Working groups on strategic, financial, marketing and technical issues that provides input to PAC.



PRIMAR RENC value chain



In-house Developed Validation tools

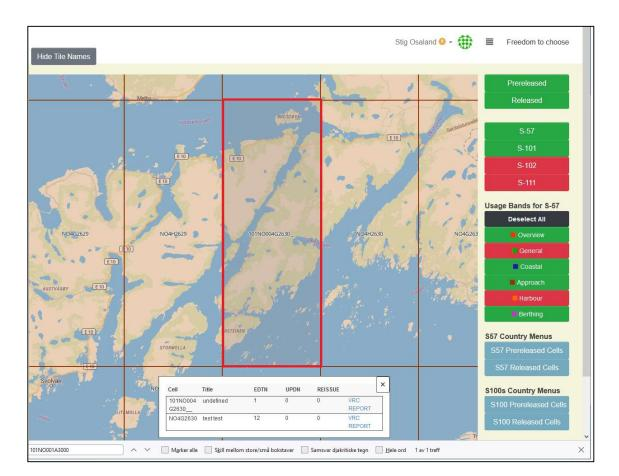
- Virtual PRIMAR Network (VPN) for data transfer and data management
 - S58 Upload Checks performed during the upload of data
- Validation Report Checker contains all the functionality for ENC Validation
 - Checking of validation logs from dKart Inspector and ENC Analyzer
 - Overlap Checker for overlapping candidates
 - Consistency checker for horizontal and vertical ENC consistency
 - S58 Upload Checks performed during the upload of data
 - ISO8211 to text converts EN/ER file to readable format
- S57 Advisor (Errors database) containing error/warnings discovered from validation tools





Dual Fuel Validation



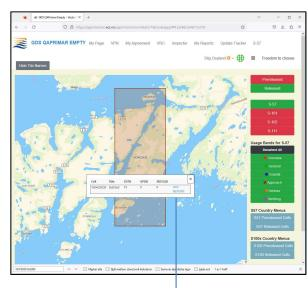


Example:

- S-57 and S-101 dataset shown in same area
- Click in the area and info about both datasets are shown

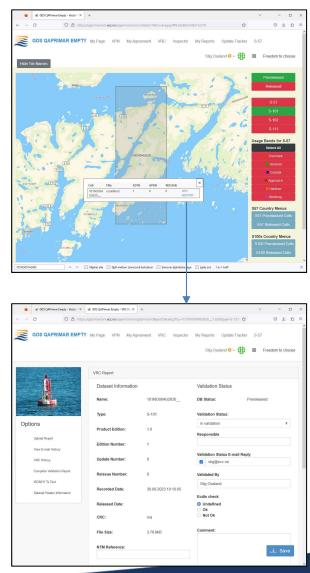
Dual Fuel Validation

S-57 ENC Validation



	dDS Q4Primar Empty - VRC Pr; X	+	v -	0
→ Ø Ø http	as://qaprimartom. ecc.no /qaprimartom	/gds/vrc/vrcReportDetails.jsf?cu=NO4	1G2630.12.0.08type=5-57 🏠 😇 .	Ŧ
GDS QAPRIMAR EMP1	MyPage VPN MyAg	greement VRC inspector	My Reports Update Tracker S-57 Stig Osaland O - 🌐 🔳 Freedom to	choo
	VRC Report			
	Dataset Information	1	Validation Status	
-	Name:	NO4G2630	DB Status: Released	
	Type:	S-57	Validation Status:	
Options	Product Edition:	3.1	Accepted	٠
Uplead Report	Froduct Edition.	2.1	Responsible	
View E-mail History	Edition Number:	12		
VRC History	Update Number:	0	Validation Status E-mail Reply	
Overlap Checker	Reissue Number:	0	Validated By	
Complete Validation Report			Tonje Mevatne	
ISO8211 To Text	Recorded Date:	08.07.2019 12:21.44	Ecdis check	
Overlap & Consistency Checker	Released Date:	08.07.2019 12:21:45	Undefined Ok	
Dataset Header Information	CRC:	0DD48870	O Not Ok	
Dataset Consistency Check	File Size:	3.56 MIB	Comment: test	
Check M_CSCL	NTM Reference:		.↓, s	ave
Check M_QUML				ave

S-101 Validation



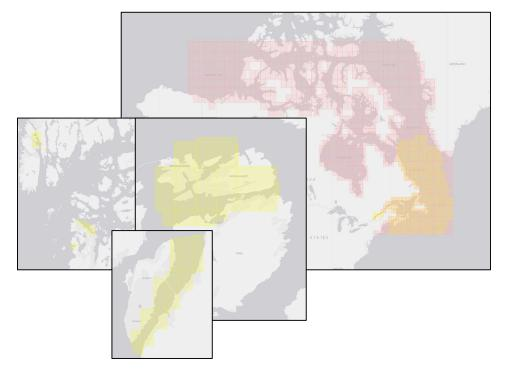
FREEDOM TO CHOOSE

PRIMAR

PRIMAR S-100 Service

- The PRIMAR S-100 Service was launched July 2020.
- 2775 S-102/S-111 datasets from CHS and 90 S-102 datasets from NHS.
- Encrypted by S-100 Part 15.
- Automatic upload through CARIS cloud or manual through PRIMAR VPN.
- Push of data through the PRIMAR Remote Update Protocol.
- S-104 ready







PRIMAR Training Portal

- > Capacity building content for Member States.
- Exchange & knowledge sharing.
- > Reputation as a knowledge center.
- > <u>2021</u>: Training portal launched.
 - ≻ S-100
 - S-101 and conversion
- <u>2022</u> Continued development.
 S-102
 S-144
 - ➤ S-111
- > <u>2023</u> Continued development.
 - ➤ S-104 (Completed in 2024)
 - > S-100 upgraded (5.0.0)
 - > S-101 upgraded (1.1.0)



Launch of PRIMAR Learnworlds training portal June 2021 https://primar.learnworlds.com



Content – S-100 and S-101



Module 4:6 9100 8 5 101 Module 4: S-101 Data Quality Svein Skjaeveland		Module 5:6 ENC Training Coards Module 5: S-101 Conversion and Challenges Svein Skjaeveland		Module 6:6 ENC Training Course Module 6: S-100 part 15- Data Protection Robert Sandvik		
Module 4 S- Quality	101 Data	Module 5 Conversio Challenge	on and	Module 6: 15 - Data F		
A detailed introduction to the S-101 Data Quality aspects, focusing on Quality of Bathymetric Data.		S-57 to S-101 Conversion Topics		Understand IHO Data Protection and how it can be used to secure your products and services		
Price \$255	Learners 189	Price \$255	Learners 189	Price \$255	Learners 374	



PRIMAR S-100/S-101 ENC Course Bundle

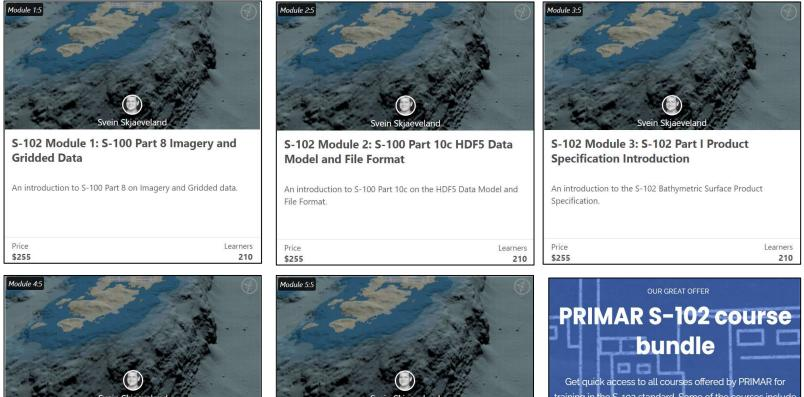
Get quick access to all courses offered by PRIMAR for training in the S-100 and S-101 standards. Some of the courses include links to free software which can be used to complete practical training and exercises with video solutions to improve your learning.

See below for more details of all included courses!

Buy now \$1330 \$1099

PRIMAR

Content – S-102





The S-102 implementation of the HDF5 Format and Metadata.

Learners

210

Price

\$255

Price

\$255



S-102 Module 5: S-102 Part III Portrayal

An introduction to the S-102 Bathymetric Surface Product Specification on Portrayal.

Learners

210

training in the S-102 standard. Some of the courses include links to free software which can be used to complete practical training and exercises with video solutions to improve your learning.

See below for more details of all included courses!

Buy now \$1275 \$1049



Learners

1

Content – S-111

4-11-25	Management of IHO Geospatial Information Registers
Module 2:5	General Feature Model
5-100 Part 4	Metadata
5-100 Part 5	Feature Catalogue
5-100 Part 6	Coordinate Reference Systems
5-100 Part 7	Spatial Schema
5-100 Part 8	Imagery and Gridded Data
5-100 Part 9	Portrayal
5-100 Part 10	Encoding Formats (ISO8211, GML, HDF5)
5-100 Part 11	Product Specifications
5-100 Part 12	Maintenance
5-100 Part 18	Scripting
5-100 Part 14	Online Communication Exc.
S-100 Part 15	Svein Skjaeveland
\$-100 Part 16	Interoperability Catalogue Model

S-100 Part 10c HDF5 Data Model and File Format

An introduction to S-100 Part 10c on the HDF5 Data Model ar File Format.	ıd

Price	Learne



S-100 Part 8 Imagery and Gridded Data

An introduction to S-100 Part 8 on Imagery and Gridded data.

S-100 Gridded Data

Price	Learners
\$255	1



An introduction to the S-111 Surface Current Product Specification.

S-100 Gridded Data

Price

\$255



S-111 Module 4 Part II Data Encoding Format and Metadata

	Price \$255	Learners	
	S-100 Gridded Data		
The S-111 implementation of the HDF5 Format and Metadata.			



S-111 Module 5 Part III Portrayal and Interoperability

An introduction to the S-111 Surface Current Product Specification on Portrayal.

S-100 Gridded Data

Price

\$255

Learners

1



training in the S-111 standard. Some of the courses include links to free software which can be used to complete practical training and exercises with video solutions to improve your learning.

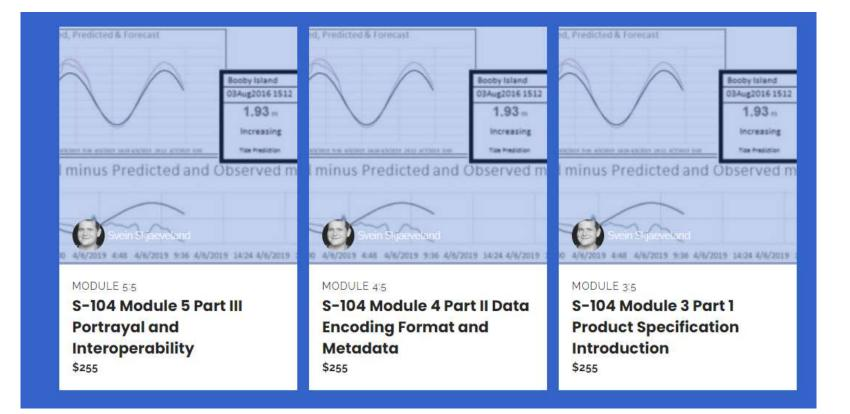
See below for more details of all included courses!

Buy now \$1275 \$1049



Content – S-104





PRIMAR

Status

- > Flexibility
 - > Always available
 - Discussion forum
 - Unlimited replays
 - Full slide access
 - Training software available
 - Testdata available
- Content details
 - > 22 training modules
 - ~27 hours video
 - > ~375 Quiz questions
 - ≻ ~65 practical exercises
- High usage rate
 - 463 Students
 - > 409 certificates

-			
	Most Popular Courses		
	Based on the number of users who started the course in the specified time period.		
	Choose a value 🔻		
	Module 1 S-100		
	83 started		
	Module 6: S-100 part 15 - Data Protection		
	61 started		
	Module 3 S-101 General		
	59 started		
Most Engaging Courses	Module 2 S-100 IHO Registry		
Based on the average time spent in the course	57 started		
Choose a value	POSACC/SOUACC encoding in preparation of S-101 conversion		
	56 started		
Module 6: S-100 part 15 - Data Protection			
166 Minutes			
Module 3 S-101 General			
89 Minutes			
Module 4 S-101 Data Quality			
50 Minutes			
S-102 Module 2: S-100 Part 10c HDF5 Data M	lodel and File Format		
44 Minutes			
S-102 Module 4: S-102 Part II Data Encoding	Format and Metadata		
41 Minutes			
	FREEDOM TO CHOOS		



PRIMAR Ongoing Projects 2024

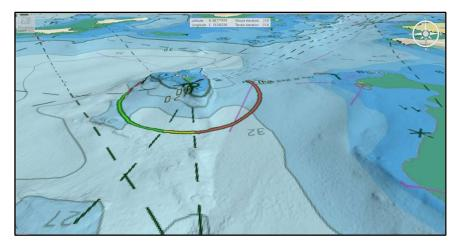


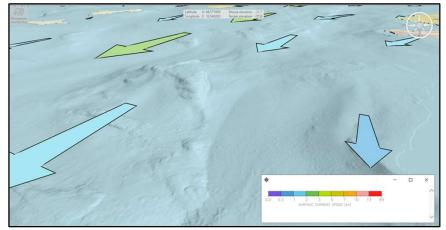
FREEDOM TO C

- Develop support for:
 - S-100e5.2.0
 - S-101e2.0.0
 - S-128 dataset creation
 - S-102 upload validation checks and reports
 - S-102 Web Map Service
 - Information dashboard for member nations
 - CHS/Caris/PRIMAR S-100 distribution project
 - Baltic Sea E-nav project
 - Data protection multi-signature service
 - S-100 Explorer

PRIMAR S-100 Explorer Project








- Provide a Web based prototype of the S-100 Explorer.
- The prototype will cover visualisation of the following (also combined):
 - **S-57**
 - **S-101**
 - **S-102**
 - **S-104** (dynamic/timestamp)
 - **S-111** (dynamic/timestamp)
- S-100 Explorer will show data for multiple S-100 product specification variants from PRIMAR. For effective and standard based display, a combination of OGC 3D tiles, OGC WMS and APIs will be used.

Value for several parties

- The PRIMAR Explorer service can be used:
 - as a visualisation tool to review and assess coordination efforts by regional hydrographic commissions.
 - to ease collaboration between different national services e.g. HO, Navy, Coastal administration and Meteorological / Oceanographic institutes. It will enable them to have a common understanding of available datasets and how they appear for an area.
 - for immediate demonstration of S-100 datasets, without the use of ECDIS or any other dedicated hardware, software or data protection handling, as it will be a web based service generated by PRIMAR.
 - for marketing purposes by Distributors to promote (and sell) the new S-100 products.



PRIMAR Navy / Governmental Supplier Services



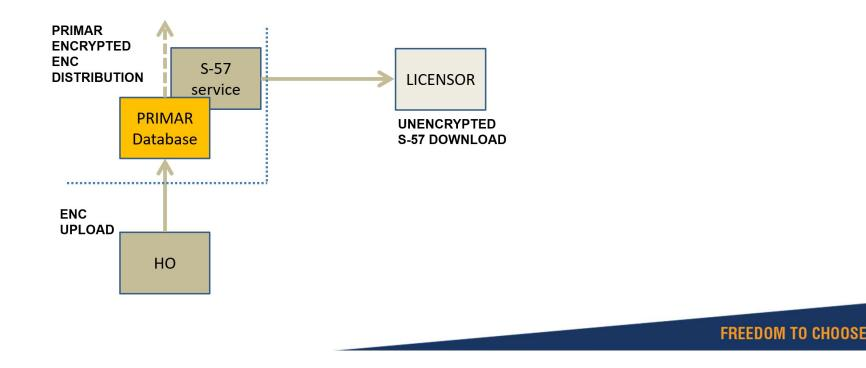
- Supply ENCs to your Navy / Governmental users.
- Access to PRIMAR global ENC and S-100 database.
- Easy operation from the PRIMAR Chart Catalogue. Register and add users, Create ENC portfolios, Activate area of interest, View orders/reports, View licensee status, Download ENC updates and permit files etc.





3.4 PRIMAR S-57 non-ECDIS Service

- Service description:
 - Allows PRIMAR members to have an easy and efficient method to distribute own S-57 data to customers/3rd parties.
 - Reusing established technology for the ENC distribution operation.
 - PRIMAR operates as custodian for S-57 distribution.



PRIMAR support to IHO



Formalized through an IHO – PRIMAR Letter of Intent

- PRIMAR supports IHO in maintaining and developing data protection standards.
- PRIMAR supports IHO in its operation as data protection Scheme Administrator for S-100.
- PRIMAR operates a catalogue polling service for IHO to provide metadata information about all chart datasets available in the PRIMAR services.
- PRIMAR supports IHO in the promotion and operationalization of the S-100 family of standards among stakeholders.
- PRIMAR to provide the IHO staff members access to the PRIMAR Training Portal.
- PRIMAR to provide IHO members states access to the PRIMAR Training Portal, based on applications through the CBSC.





- Travel fund established for PRIMAR member nations for participation in PRIMAR meetings.
- New PRIMAR Strategic Plan approved by PAC.
 - Updated goals, SWOT-analysis, Action Plan and Risk Analysis
- PRIMAR associated member of CIRM from 2024.
- Morocco new member of PRIMAR.





Thank you for your attention Questions?

www.primar.org

FREEDOM TO CHOOSE

Operated by the Norwegian Mapping Authority, Hydrographic Service