22nd Meeting of the Meso American – Caribbean Sea Hydrographic Commission

HSSC Update





13th Meeting of the IHO Services and Standards Committee









HSSC 13

HSSC Meeting:

- HSSC 13 was held in virtual format, 4-6 May 2021
- HSSC 14 to be held in Bali, Indonesia, 16-19 May 2022 (TBC)
- HSSC 15 to be held in Helsinki, Finland, May 2022

MACHC Members attending:

- Brazil
- France
- Netherlands
- United Kingdom
- United States of America

https://iho.int/en/hssc

https://iho.int/en/hssc13-2021





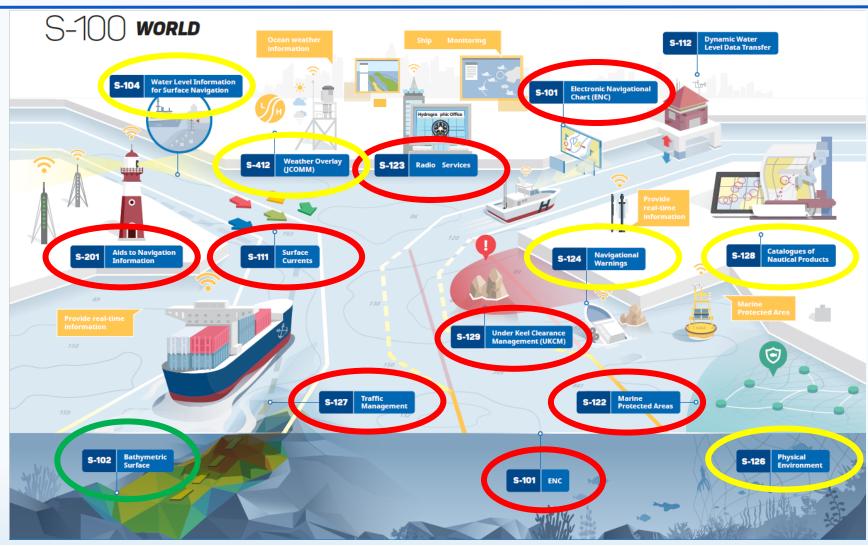
S-100 Product Specifications

1.0.0 under development

1.0.0 released

2.0.0 released

http://s100.iho.int









Implementation of the IHO Strategic Plan

- New IHO Strategic Plan (2021-2026) was approved by A-2;
- IHO Council agreed to experiment on the application of the ISO 9001 principles on a couple of Strategic Plan targets (one per Committee);
- HSSC agreed that the ISO 9001 principles will be experimented on the development of the Product Specification for ENCs S-101 Edition 2.0.0 which has been endorsed by the IHO Council.





Roadmap for the S-100 Implementation Decade

- First Edition of Standard S-98 (Interoperability Specification) will handle interoperability between different layers of S-100 based products in the future S-100 ECDIS;
- Priority will be given to layers used in Route Monitoring Mode (2026);
- In the next step, layers used in Route Planning Mode will be included;
- In addition to the Route Monitoring Mode products, also S-122 (MPAs), S-127 (Marine Traffic Management) and S-131 (Marine Harbour Infrastructure) should be operational by 2026.

https://iho.int/en/s-100-implementation-strategy





Distribution and Priority of S-100 based products

First step

Navigational
Route Monitoring Mode
S-98 Edition 1.0.0

S-101 ENC

S-102 Bathymetry

S-104 Water Level

S-111 Surface Currents

S-124 Navigational Warnings

S-129 UKC Management

Next step

Navigational Route Planning ModeFuture S-98 Editions

S-122 Marine Protected Areas

S-123 Marine Radio Services

S-125 Marine Navigational Services

S-126 Marine Physical Environment

S-127 Marine Traffic Management

S-131 Marine Harbour Infrastructure

+ S-100 Products used in Monitoring Mode

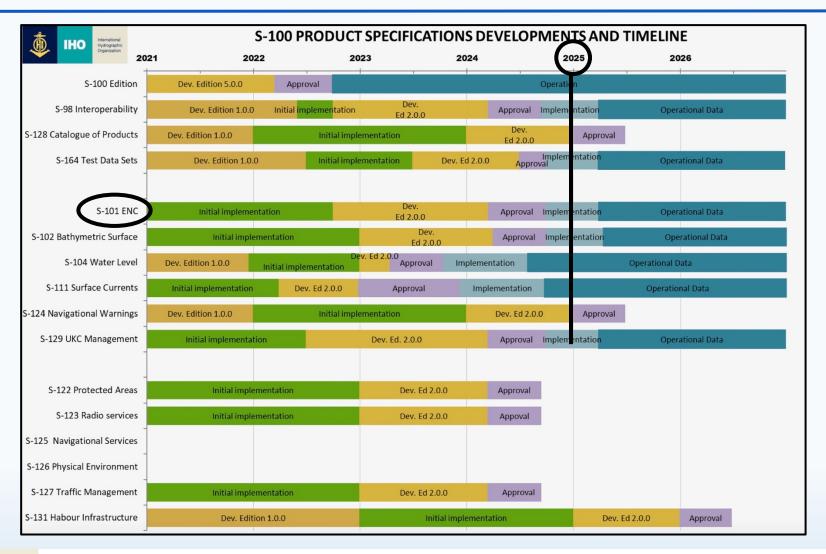
S-128 Catalogue of Catalogues







S-100 Timeline for the Prioritized IHO Product Specifications

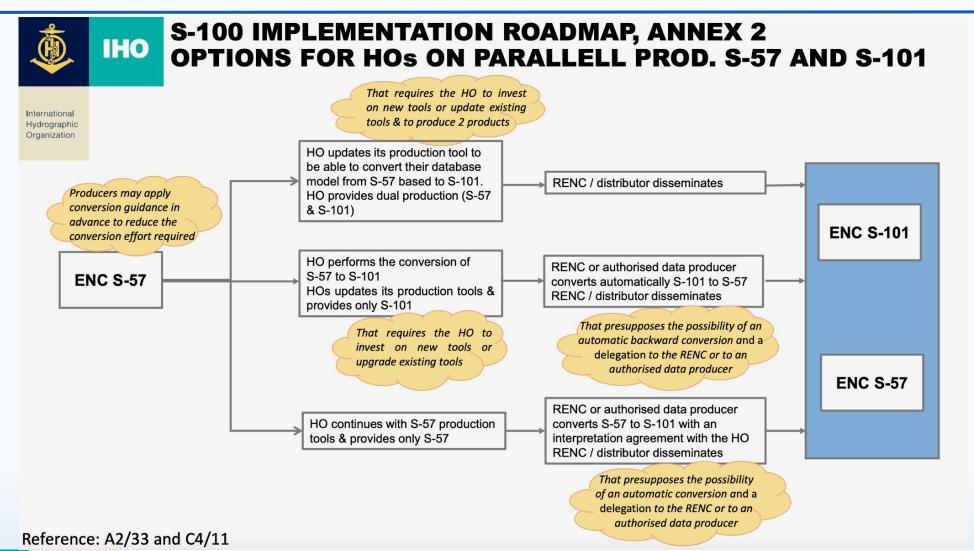








Options on Parallel Production of S-57 and S-101









Revision of IMO Regulations on ECDIS

- The IMO (NCSR/MSC) agreed in 2021 on the Revision of the IMO MSC.1/Circ.1503/Rev1 *ECDIS Guidance for Good Practice* and the IMO Resolution MSC.232(82) *IMO ECDIS Performance Standard*.
- A HSSC Chair group with the participation of CIRM, IEC and Intertanko is reviewing these IMO regulations to be able to submit drafted documents to NCSR 9 in 2022.



Other Highlights

- Implementation of the recommendations on the Future of the Paper Nautical Chart report "Baseline Symbology";
- Establishment of a Project Team on Polygonal demarcations of global sea areas (S-130PT);
- Establishment of a Project Team on a Maritime Autonomous Surface Ships (MASS) Navigation Project Team (MASS PT);
- Joint IHO-Singapore Innovation and Technology Laboratory inauguration on 26 October 2021.





22nd Meeting of the Meso American – Caribbean Sea Hydrographic Commission

HSSC Update



