# 25<sup>th</sup> Conference of the Meso American - Caribbean Sea Hydrographic Commission

National Report by Brazil

Directorate of Hydrography and Navigation Brazilian Navy





#### **Production of new Nautical Charts**

Involvement of the Regional Hydrographic Branches (Belém and Manaus) in the Amazon Basin.



222 – Do Canal Gde do Curuá à Baía de Macapá/ BR400222

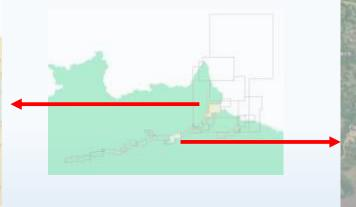
4011 – De Macapá à Ilha Salvador/ BR404011

4018 – De Prainha à Monte Alegre/ BR404018 Plano da Prainha / BR504018

4019 – De Monte Alegre à Arapixuna/ BR404019 Plano de Monte Alegre/ BR504019















#### The use of new technologies









#### **Capacity Building investments**



Virtual Meeting with Spanish Hydrographic Institute (IHM)

S-57 Validation Trainning



International ENC Validation
Training Course (IC-ENC partnership)

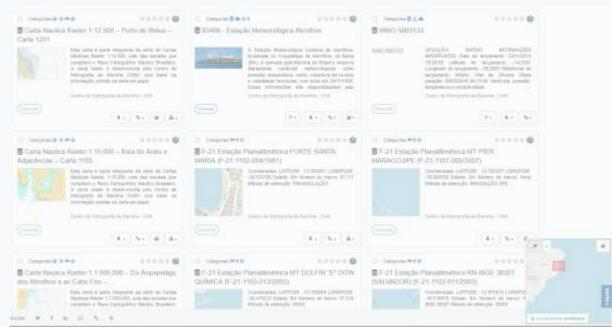












#### Brazilian MSDI (IDEM DHN)

https://idem.dhn.mar.mil.br/





## Top Plans that affect the region





Charts planed in III PCNB



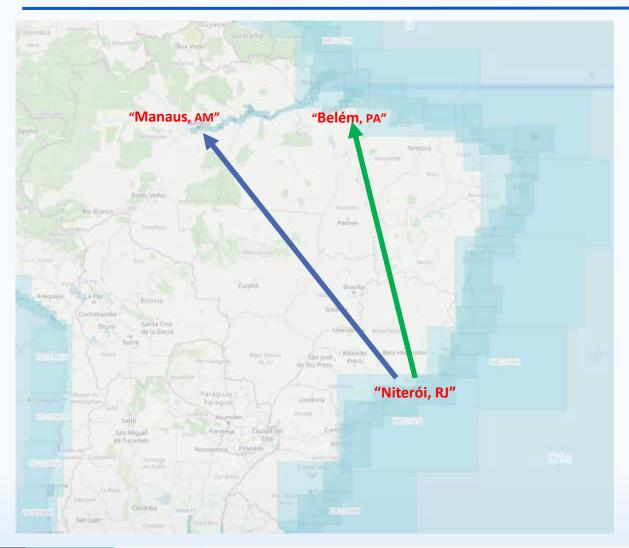


#### Top Challenges and/or Obstructions

- Implementation of S-100 based products (purchasing licenses).
- Carrying out trainings and workshops beyond the scope of the CBWP.
- Progress the increase of the capabilities in Hydrography and Cartography of the Regional Hydrographic Branches (Belém and Manaus) in the Amazon Basin.



### Top Challenges and/or Obstructions



#### **Provide resources:**

 $\Rightarrow$  Professionals,

⇒ Operational Infrastructure

(ships, equipments,...),

⇒ Technologies and connections by DB,

⇒ Constant evaluation, and

 $\Rightarrow$  Guidance.





# 25<sup>th</sup> Conference of the Meso American - Caribbean Sea Hydrographic Commission

National Report by Brazil

Directorate of Hydrography and Navigation
Brazilian Navy



