





What is the IGIF-(M)SDI Maturity Roadmap









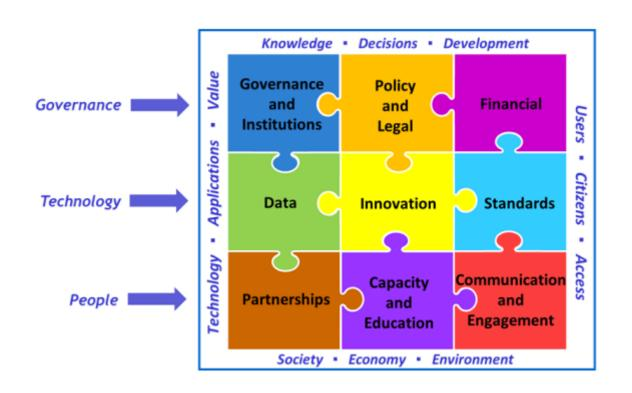









An independent initiative, not endorses by or officially connected to, but supportive of and aligned with the UN-GGIM IGIF principles.





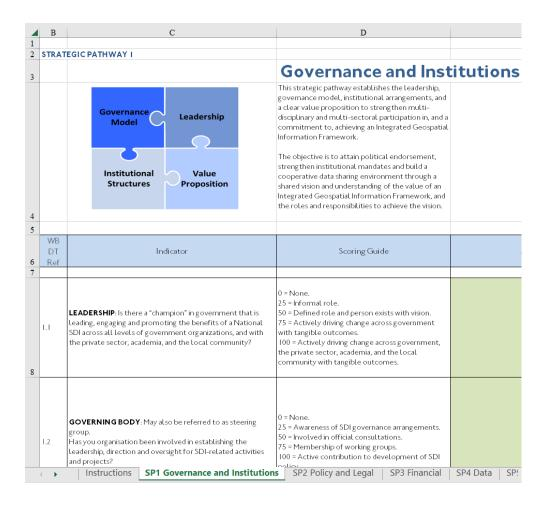




What did we want to achieve?

- > Improve MSDI awareness
- > Engage with people
- > Data upskilling
- > A collective assessment
- Avoiding blind spots
- > To share our experience

ADMIRALTY





Our Approach to the Assessment

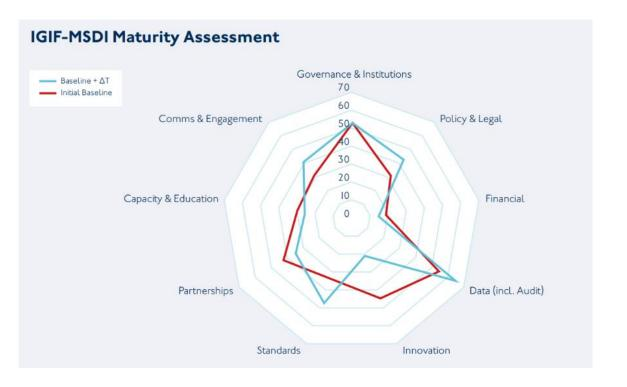
- > Rolling Communications
- > Stakeholder identification
- Added UKHO context to the assessment questions
- > Approx I hour per SP
- Split into smaller groups within each workshop
- > Shared results and written feedback





Analysing the results

- > Quantitative aggregating the scores
- > Qualitive analysis of written and verbal input



Q2: Are there effective instruments in the policy and legal framework to ensure that geospatial data sharing is encouraged, promoted and fully enabled?





SP I - Governance & Institutions

Final score of **55.2**"Adequate, with room for improvement"



Weaknesses

- × National leadership in the MSDI space
- Value proposition statement for MSDI

Adequacies

Geospatial Strategy (marine geodata)

Strengths

- ✓ Governing bodies (internal/external)
- ✓ Monitoring and Reporting (IHO C-17)



What did we learn?

- ➤ How to conduct a MSDI maturity assessment
- Large number of stakeholders requires a flexible approach
- ➤ Unexpected blind spots internal communication
- ➤ Confusing terminology
- ➤ Importance of independent facilitation



Next steps

- > Complete analysis
- > Communicate the results
- > Prioritise alongside the UKHO Corporate Plan and Transformation Programme
- > Ownership of actions and engagement
- > Supporting the development of S-100



Where to find out more?

Details regarding the IGIF-(M)SDI Maturity Roadmap

Can be found here: https://www.ogc.org/igif-msdi-maturity-roadmap





