

Effects of amended paper chart production practice

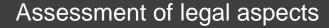
Assessment of legal and operative aspects



Legal framework

Amend the legal framework

 The amended SOLAS regulation V/19 requires all newly built passenger ships of 500 gross tonnage and upwards, as well as newly built cargo ships of 3,000 gross tonnage and upwards engaged on international voyages to be fitted with ECDIS.

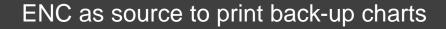




Legal framework

Amend the legal framework

- Currently no support from ship owners
- Take into account lesson learnt from ECDIS introduction
- Develop monetary benefits for ship owners, insurance
- A process lasting many years





Paper chart layout
Paper chart updates
Paper chart provision

- INT chart coverage
- Alternatives are costly





Paper chart layout
Paper chart updates
Paper chart provisior

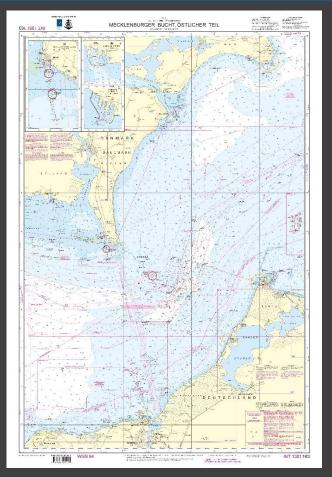
• ENC usage?

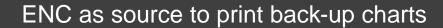




Paper chart layout
Paper chart updates
Paper chart provision

• ENC usage

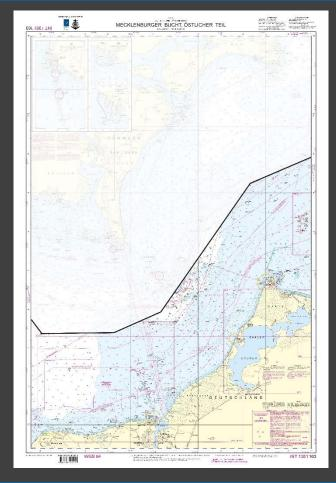







Paper chart layout
Paper chart updates
Paper chart provision

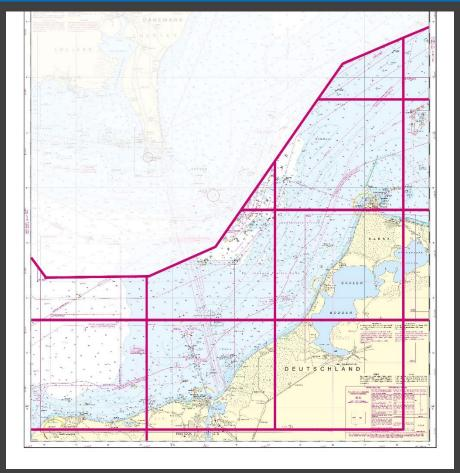
• ENC usage







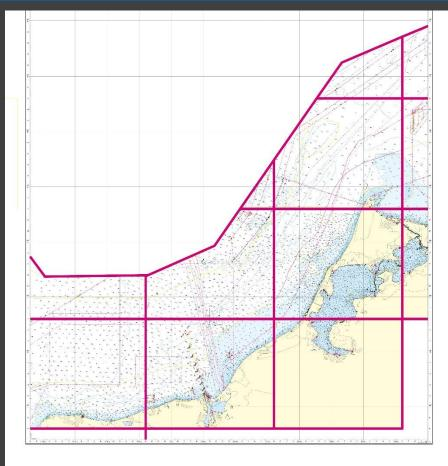
Paper chart layout
Paper chart updates
Paper chart provision

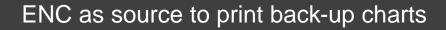






Paper chart layout
Paper chart updates
Paper chart provision





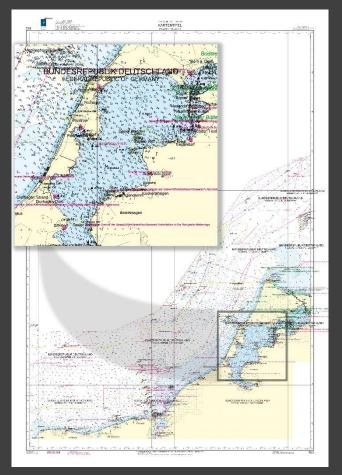


Paper chart layout

Paper chart updates

Paper chart provision

• Use S-4







Paper chart coverage
Paper chart layout
Paper chart updates
Paper chart provision

Chart update procedure

NtM - Test DE

Header data										
_	languageISO639-3 / countryISO3166-1 / producingAgencyS62 EN / DE / 180 creationDate 2018-10-12									
Notices										
NW-lich Wremer Loch. Bremerhaven. Blexen-Reede										
No	chartcorrectionAction	symbolMRN fileLocator	symbolText	correctionInstruction	symbolMRN fileLocator	symbolText	correctionInstruction	positions	charts	
3	Insert	I Tiefe_10	9,8m					positionDescription: latitudeDecimal/longitudeDecimal: 53.85333333/8.16 latitudeDegrees/latitudeMinutes: 53° 51.2' longitudeDegrees/longitudeMinutes: 8° 9.6'	INT: 1457 Nr.: 4 Titel: Die Weser von Robbenplate bis Brake Panel: • main panel	
No	chartcorrectionAction	symbolMRN fileLocator	symbolText	correctionInstruction	symbolMRN fileLocator	symbolText	correctionInstruction	positions	charts	
4	Replace	Tiefe_10 Attached bah deinfarumi nymbolsivg1_Tiefe_10 avg		by	I Tiefe_8 http://linchaet00.bih.de/introcent /symbols/srg1_Tiefe_8.srg		close by	positionDescription: latitudeDecimal/longitudeDecimal: 53.84166667/8.19 latitudeDegrees/latitudeMinutes: 53° 50.5' longitudeDegrees/longitudeMinutes: 8° 11.4'	INT: 1457 Nr.: 4 Titel: Die Weser von Robbenplate bis Brake Panel: • main panel • Plan B	
	Source data: 41 / 2018 / Normal 2018-10-12 / Published - WSA Bremerhaven Peilplan 69273									





Paper chart coverage
Paper chart layout
Paper chart updates
Paper chart provision

- Current methods using existing distribution ways
- Providing PoD without appropriate update service is challenging
- On board printing results in additional legal framework settings by IMO

