

15th Meeting of the Hydrographic Services and Standards Committee

Report of the Inter-Regional Coordination Committee (IRCC)

Agenda Item 7.1



International Hydrographic Organization

- IRCC-14 was held 6-8 June 2022 Denpasar, Bali, Indonesia + VTC
- IRCC-15 is planned to be held 12-14 June 2023 in Tokyo, Japan
- IRCC regularly shortly after HSSC, this year only one week later





International Hydrographic Organization

 The Inter-Regional Coordination Committee (IRCC) is the steering committee of the IHO for inter-regional coordination and support.

Chair: Mr Thomas Dehling (Germany)

Vice-Chair: Dr John Nyberg (USA)

Members: Chairs of the 15 RHCs and of HCA

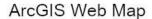
Chairs of 9 subordinate bodies

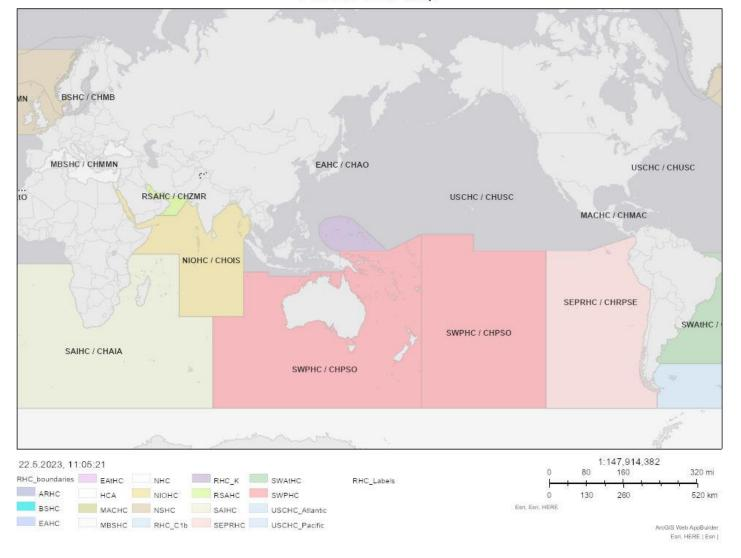
• (WWNWS, CBSC, WENDWG, MSDIWG, IENWG, CSBWG, IBSC, DCDB, GGC)

Excellent cooperation between IRCC and HSCC



International Hydrographic Organization





- HCA
- WWNWS
- CBSC
- WENDWG
- MSDIWG
- IENWG
- CSBWG
- IBSC
- DCDB
- GEBCO




International Hydrographic Organization

Implementation of the IHO Strategic Plan

More time for strategic issues at IRCC Workshops of the IRCC as a new tool of online and intersessional operation

- First Workshop in 2021 on Strategic Plan including "Gap Analysis" approach from SWPHC
- Second Workshop in April 2022 on SPI
- Plans to have regular Workshops on important topics....





International Hydrographic Organization

Implementation of the IHO Strategic Plan

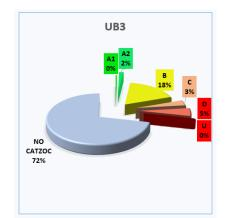
Strategic Performance Indicator (SPI)

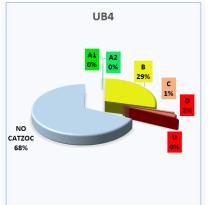
9 SPI allocated to IRCC

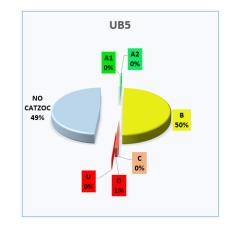
- keep it simple, figures measuring the success,
- comparable, simple, digital means,
- find worldwide indicators that don't leave any MS behind.

Examples

- SPI 1.2.2; adequacy of hydrographic knowledge is assessed through appropriate indicators
- SPI 2.2.1; percentage of adequately surveyed area per coastal state











Actions from HSSC with relevance for IRCC

HSSC14/05, HSSC14/30, HSSC14/39

Complete

HSSC14/68

Endorsed by IRCC



International Hydrographic Organization

- Regional Hydrographic Commissions
- The RHC Chairs main concerns are related to
 - the determination of SPI values at regional level;
 - the collaboration and coordination in the implementation of the S-100 Roadmap;
 - the implementation of MSDI initiatives;
 - the postponement of Capacity Building projects and the importance of online training, such as the online courses offered by UKHO and the ROK.



International Hydrographic Organization

WENDWG activities

S-128

The WENDWG had a lengthy discussion regarding the importance and future of S-128, recognizing that it will be an important product specification for the WENDWG to consider due to its relationship to the future of RENC operations, the management of real time services, and the potential it has for application across various distribution platforms. The WENDWG intends to work on a joint concept paper with NIPWG/S-100WG on the operational use of S-128.



International Hydrographic Organization

WENDWG activities

INToGIS III Development

WENDWG agreed to promote the submission of S-128 test data sets to KHOA for use in INToGIS III and endorsed the strategy and timelines proposed by KHOA for development.

WENDWG noted the importance of INToGIS III for sharing S-100 product coverage through S-128 and was pleased to note the timeline for providing S-100 global coverage by the end of 2023. The WG also was pleased to note, and thanked, US-NGA's contribution to INToGIS II, weekly updates of the World Port Index and the Global Maritime Traffic Density Service.



International Hydrographic Organization

WENDWG activities

Chart Scheming Update

Following WENDWG 12, the S-101 Scheming Guidelines Project team was placed on standby, where it remains. The WG still cannot find common ground for pursuing a global common grid scheme, so it has decided to task RHC Chart/S-100 Coordinators with reporting their planned S-101 chart schemes for each region, usage bands 1 – 4. The Group requested that submissions use INToGIS III if and when it is commissioned.



International Hydrographic Organization

WENDWG activities

S-100 Coordinator

WENDWG noted that many of the RHCs have not yet established the S-100 Coordinator roles. Some may view it as an expansion of the Chart Coordinator role, while others may view it as an entirely new function.

WENDWG considered to include a Section 300 in S-11 Part A to present the S-100 Coordinator duties and suggests that the WENDWG liaise with the NCWG to consider amending S-11 as appropriate (Post WENDWG-13 meeting note: one option could be for the NCWG to be tasked to revise current Section 200 to include S-101 Scheming, and WENDWG to consider the development of a new Publication S-xx which could be named Guidance for the Preparation and Maintenance of S-100 Products Schemes in RHCs).



International Hydrographic Organization

WENDWG activities

Chair and Vice-Chair

New chairpersons have been elected.

Mr Jens Schröder-Fürstenberg (BSH, DE) and Mr Jason Scholey (UKHO, UK) were elected as Chair and Vice-Chair respectively, with date of effect to take office on 1 July 2023.



International Hydrographic Organization

Capacity Building

Revised Capacity Building Strategy

IRCC/CBSC were tasked by A-2 to revise the CB Strategy (2014)

New edition is even better aligned to the IHO Strategic Plan

It was endorsed at C-6 and approved and adopted at IHO Assembly 3







International Hydrographic Organization

CB IHO e-Learning Center established

- IHO e-learning Center Proposal by the Republic of Korea endorsed at A-2
- CBSC established the e-Learning Project Team (PT)
- Guidelines in cooperation with the Republic of Korea.
- This very important development would not have been possible to achieve without the outstanding contribution and sustained support of ROK and especially KHOA.
- I gladly thank ROK and KHOA also for confirming the ongoing support to the Center financially, technically and with human resources.
- Planned approval of the Guidelines at next CBSC and IRCC
- IHO CL formalizing the establishment and functionality of the Center



International Hydrographic Organization

Capacity Building

Funds and contributions

very limited funds not earmarked to specific activities

generous financial contributions from ROK and Nippon Foundation from Japan

Contribution from Canada to the Empowering Women in Hydrography project and from other MS

Need to find new ways for generation of resources especially regarding S-100 (see decision at A-3)





International Hydrographic Organization

Empowering Women in Hydrography

The IHO has launched a new project to "Empower Women in Hydrography" with the goal of :

- ...raising awareness about career opportunities in hydrography
- ...to increase the number of women in leadership positions.









International Hydrographic Organization

Empowering Women in Hydrography

Initiative and initial funds from Canada

Canada – IHO Agreement for the Empowering Women in Hydrography (EWH) project signed on 12 May 2021

EWH project as a Capacity Building activity

International Project Team established

IHO internal structure and resources

Several activities started

Recognition as a project of the UN Decade of Ocean Sciences for Sustainable Development









International Hydrographic Organization

MSDI

Ongoing cooperation with

 Marine Domain Working Group (MDWG) of the Open Geospatial Consortium (OGC).



- UN-GGIM Working Group on Marine Geospatial Information (WG-MGI),
- combined with an International Seminar on United Nations Global Geospatial Information Management in May 2022.

MSDIWG intends to provide guidance on how IHO MS can use the FAIR principles (Findable, Accessible, Interoperable, Re-usable) in their work and develop an HO MSDI FAIR principles check list.



FUTURE CHALLENGES

International Hydrographic Organization

- Need to find new ways generating additional resources for CB, especially for S-100 topics
- Steadily increasing need for coordination on RHC level and between RHCs in different fields of the IHO Strategic Plan
- Promote RHC S-100 Coordinator role
- Active participation in the development of S-100 products and services
- "How to get the remaining 75% of our planet's unmapped ocean seafloor mapped"
- Outreach



ACTIONS REQUESTED FROM HSSC

International Hydrographic Organization

The HSSC is invited to:

- 1. Note the report
- 2. Consider the proposals by WENDWG
- 3. Encourage the importance of RHC S-100 Coordinator role