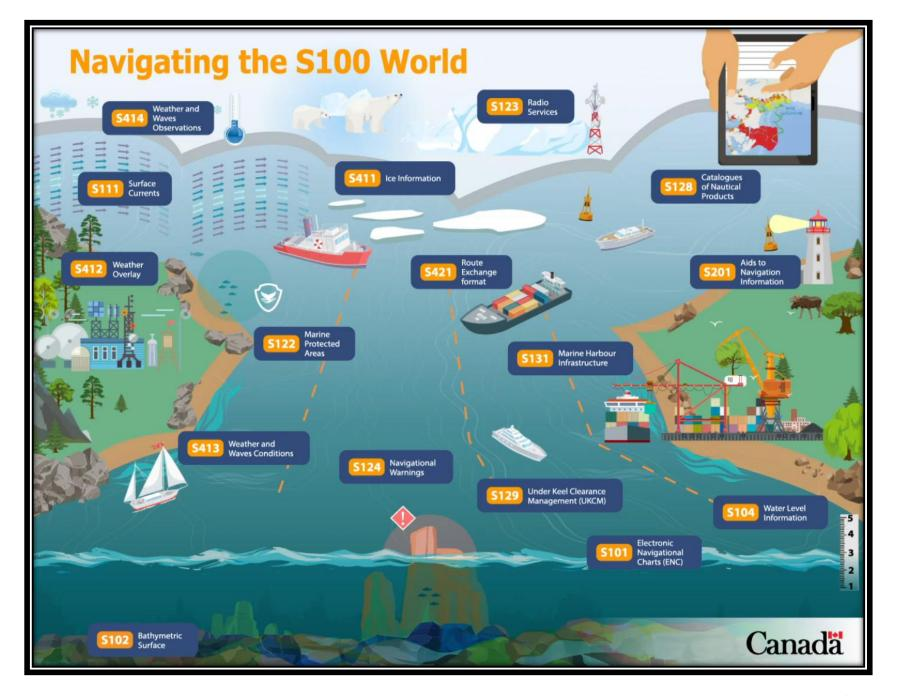
Research into integration of nautical publication layers (S-123, S-124, S-125 & S-127) into ECDIS by Canadian Coast Guard

HSSC ECDIS Stakeholders Forum Helsinki, Finland June, 2023






Challenge faced

The next generation of ECDIS/ECS will enable end users to visualize and interact with a variety of S-100-based data products. The new Electronic Navigational Chart (S-101), has been the focus for several years, along with chart complements such as bathymetric surface (S-102), water level information (S-104) and surface currents (S-111).

Upcoming data products such as Digital Nautical Publications have been largely unexplored in terms of their usage scenarios and potential benefits for the end users in the context of navigation (planning and monitoring).

The aim of the breakout sessions has been to demonstrate and discuss the possible utility and interaction of Digital Nautical Publications in the future navigational environments to improve data integration and reduce the overall burden on the navigator.



Description of consultation sessions

CCG as a national authority has the mandate to implement electronic exchange of information using S-100. Services that are the responsibility of Canadian Coast Guard and currently at various stages of development includes:

- Marine Radio Services (S-123)
- Navigational Warnings (S-124)
- Marine Aids to Navigation (S-125)
- Vessel Traffic Management (S-127)
- Under Keel Clearance Management (S-129)

Marine Radio Services (S-123) and Vessel Traffic Management (S-127) constitute the two sides of digitalizing the Radio Aids to Marine Navigation (RAMN) document. These are the main focus of this interactive breakout session today, along with how Navigational Warning (S-124) and Marine Aids to Navigation (S-125) services can be visualized.

The breakout sessions were aided by visual mock-ups created by IIC Technologies, based on real navigation scenarios, created to simulate the use of Digital Nautical Publications in route planning operations and route monitoring. The narrative will be mostly from a vessel perspective.

The goals of the demonstration and subsequent discussion were:

- Collect input on current use of the Nautical Publications;
- Gather feedback on the proposed use of these new Digital Nautical Publications;
- Gather feedback on the proposed portrayal;
- Collect additional stories and scenarios to help refine and complete the narrative;
- Adjust the planned input to IHO in the ongoing development of these standards and products.

2 types of scenarios were created

Planning (P)


- Can be done directly on the ECDIS or using an external Voyage Planning tool
- Use the various digital datasets and services to plan a safe and efficient route
- Features can be filtered according to vessel type, size, cargo, etc
- Elements can be added to the route to trigger specific actions at different times and locations, reducing the burden on the navigator

Monitoring (M)

- S-100 products have been integrated directly on the ECDIS
- Digital Nautical Publications are used automatically by the ECDIS to determine:
 - What is out there
 - Is it applicable to my route / ship
 - What do I need to do / When
 - For an action of type Report, How do I report, and Where
 - Reports can even be pre-filled and ready to send with one-click

What do I want to do?

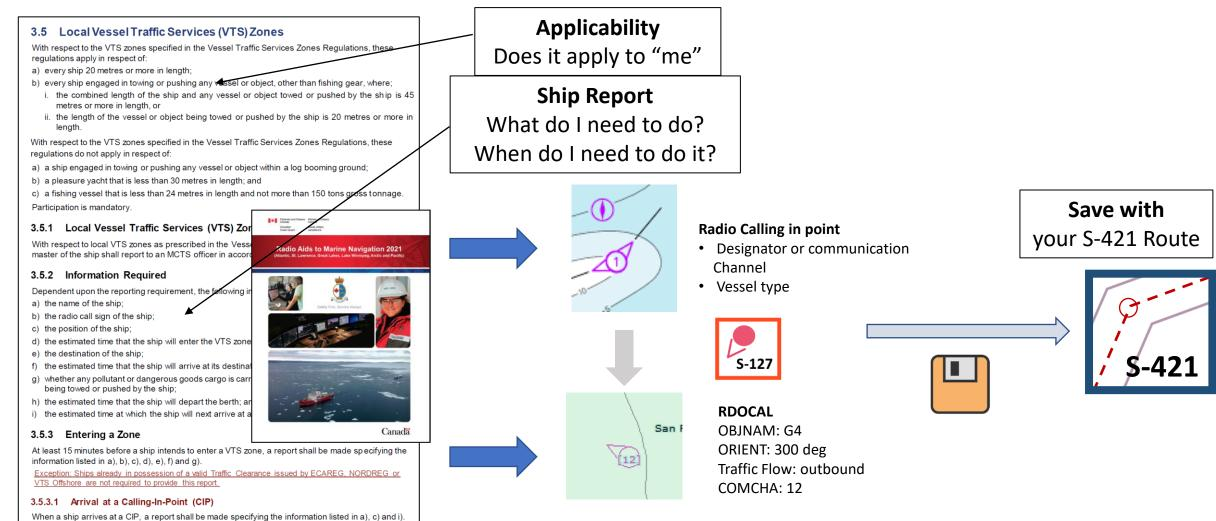
- Simplify my planning Add in automatic waypoints for reporting points with the correct notice period to my route.
- When I get to the waypoint, offer me the option to semi-automatically fulfil my reporting obligations
- What is here? Show me only certain types of information Qu'est-ce qu'il y a ici? Affiche seulement certains types d'information
- Something happened. Show me reference information, which applies to me, telling me what to do.
- Show Navigational Warnings and the features they relate to.
- Show richer information on planned changes to navigational aids.

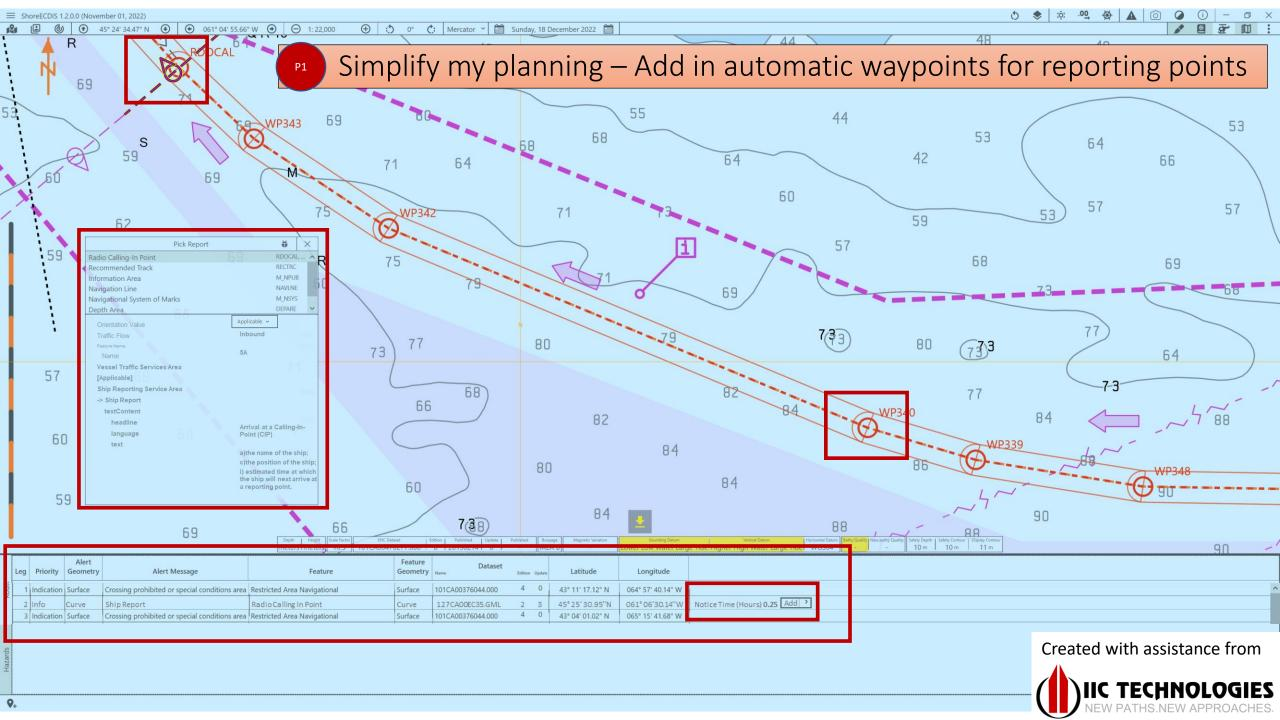



Simplify my planning – Add in automatic waypoints for reporting points with the correct notice period to my route.

Planning: Extract relevant information to create route plan

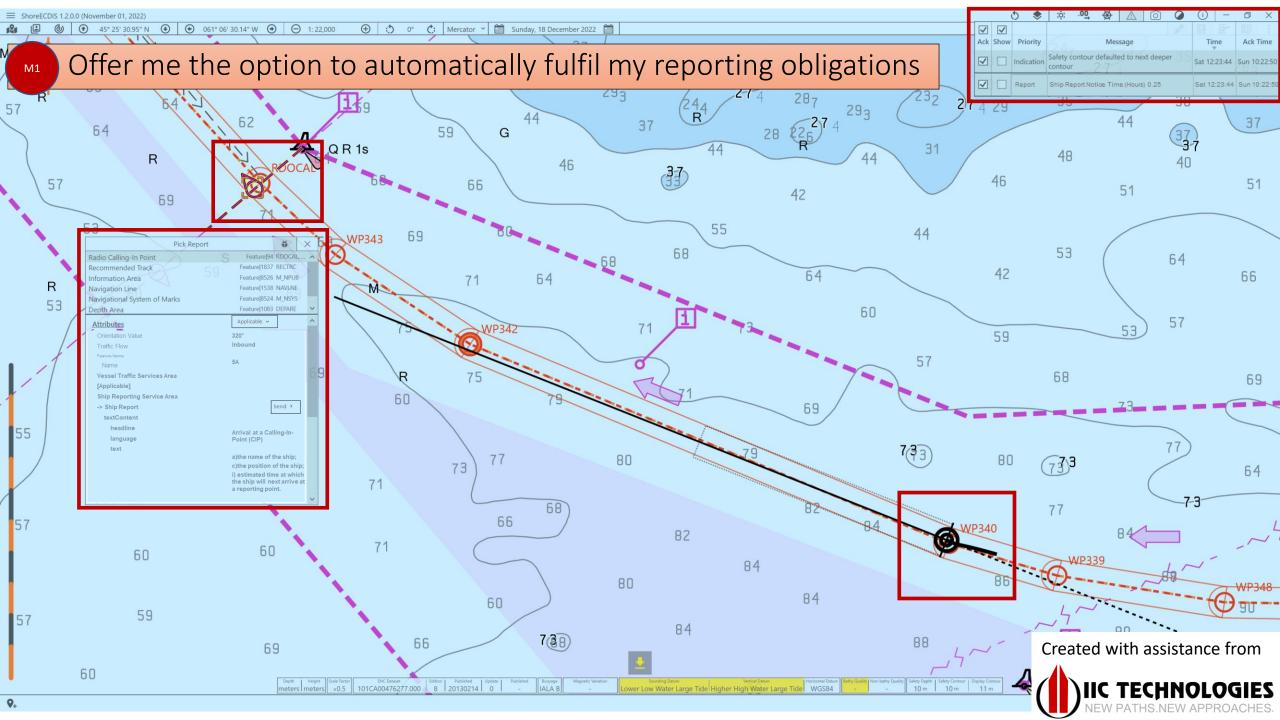
In "this area", "these vessels" are "required" to "do this"

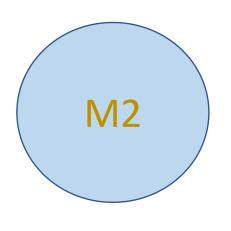




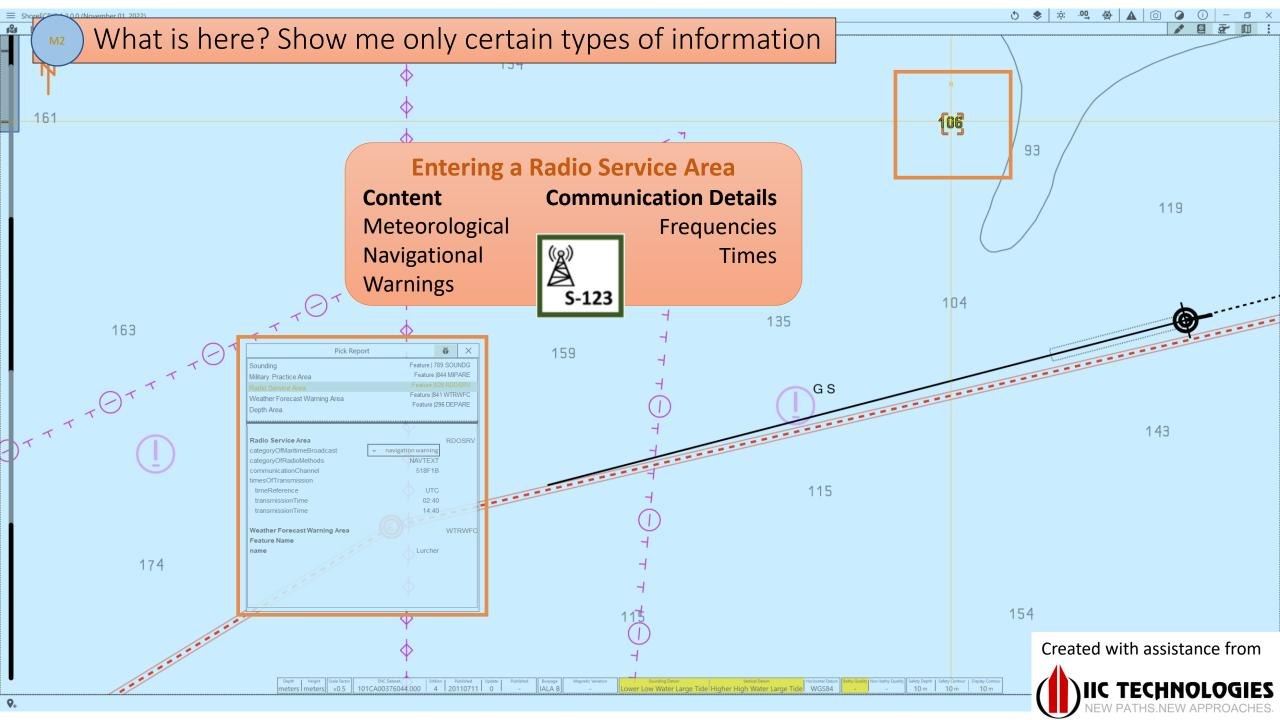


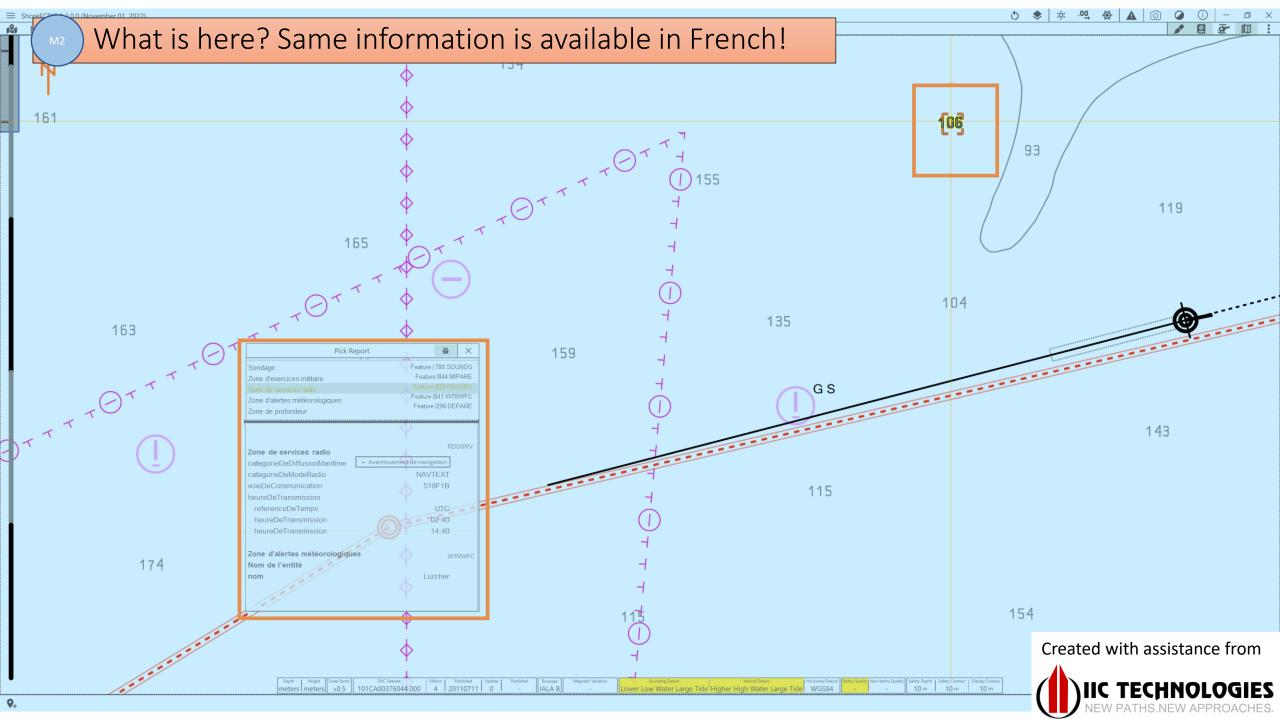
When I get to the waypoint, offer me the option to automatically fulfil my reporting obligations





What is here? Show me only certain types of information







Something happened. Show me reference information, which applies to me, telling me what to do.

Something happened. Show me reference information, which applies to me, telling me what to do.

1.1.2 Marine Mammal Protection

Working in collaboration with other government departments/ag (CCG) Marine Communications and Traffic Services (MCTS) C compliance with new measures toward the protection of marine

Note: Roseway Basin Seasonal Area is to be avoided. In order to strikes of the highly endangered North Atlantic Right Whale, it is r gross tonnage and upwards in transit during the period of June 1 this area. Any sightings are to be reported to Halifax MCTS.

Note: Grand Manan Basin is to be avoided. In order to significant highly endangered North Atlantic Right Whale, it is recommended and upwards in transit during the period of June 1st through Decer sightings are to be reported to Halifax MCTS

Note: There are mandatory seasonal (April 28th – November 15th) measures in the western Gulf of St. Lawrence for vessels greater than 13 m in length overall to help reduce the risk of vessel collisions with the endangered North Atlantic Right Whale. These measures are described in Canadian Coast Guard's Notice to Mariners (NOTMAR) and in Transport Canada's Ship Safety Bulletin (SSB). Navigational warnings are issued and broadcast, advising vessels of areas subject to speed restrictions. Mariners are requested to report all whale sightings, and observations of entangled, dead, or injured whales to the nearest MCTS Centre.

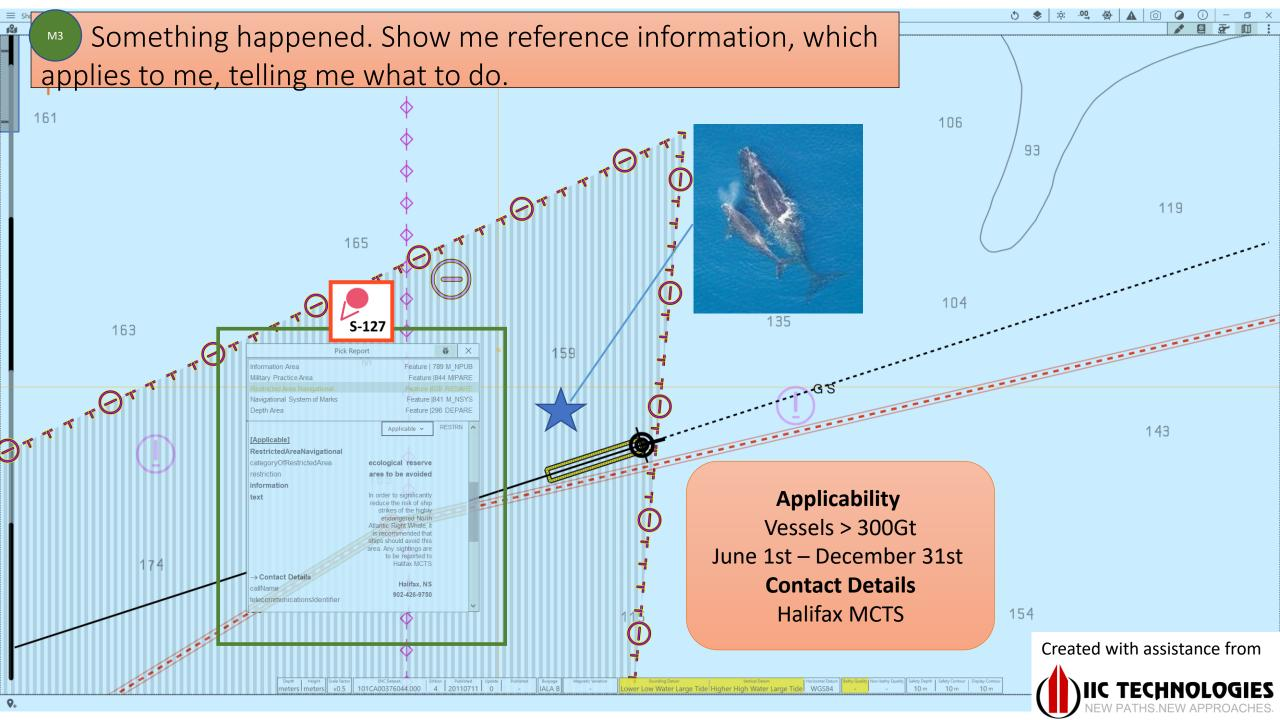


Note: Roseway Basin Seasonal Area is to be avoided. In order to significantly reduce the risk of ship strikes of the highly endangered North Atlantic Right Whale, it is recommended that ships of 300 tons gross tonnage and upwards in transit during the period of June 1st through December 31st should avoid this area. Any sightings are to be reported to Halifax MCTS.



IF you are >300 gross tons **AND** in Roseway Basin Seasonal Area **AND** the date is between June 1st and December 31st AND you see a North Atlantic Right Whale

THEN Report it to Halifax MCTS





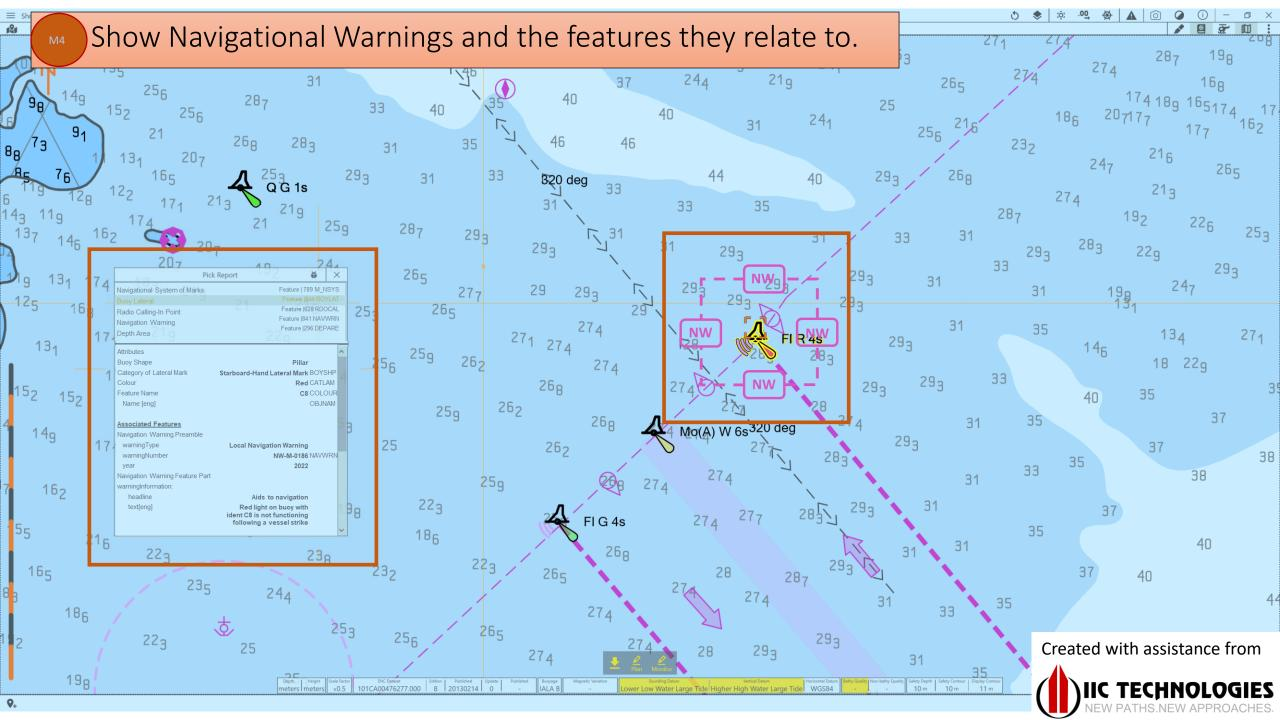
Show Navigational Warnings and the features they relate to

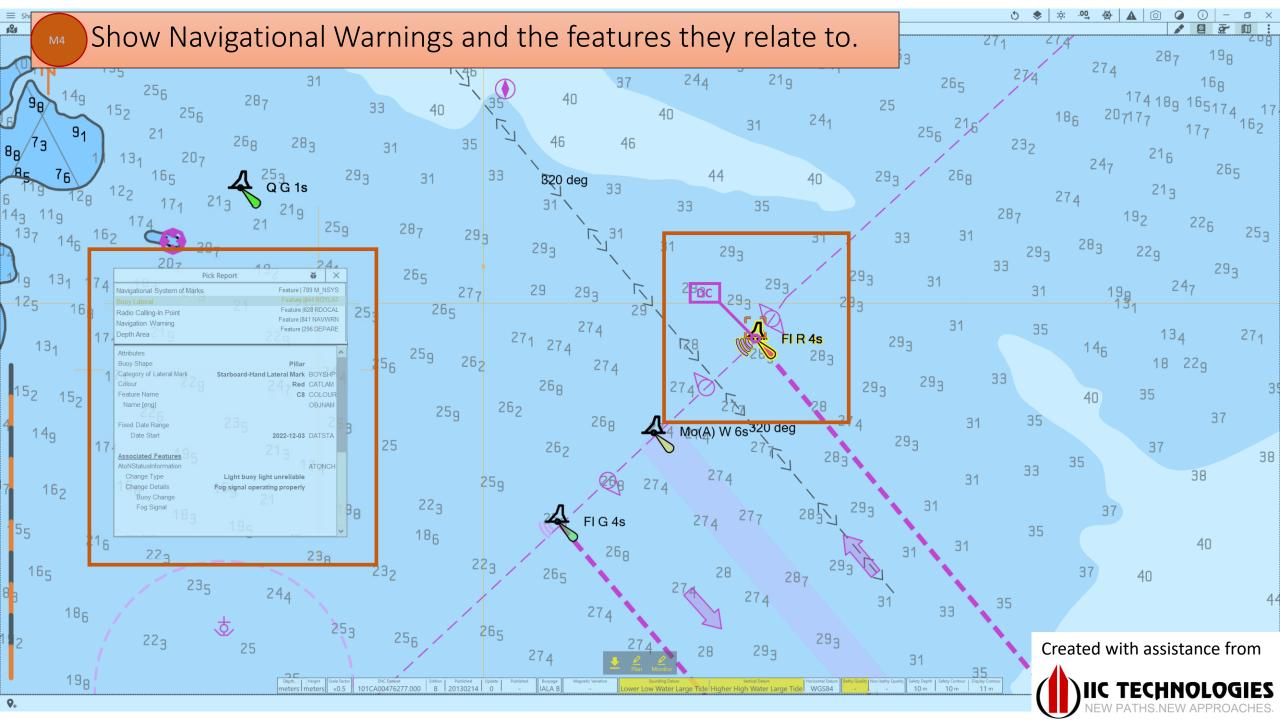
1.Temporary changes : TC


2.Proposed changes : PC

3. Advance notice of change : AC

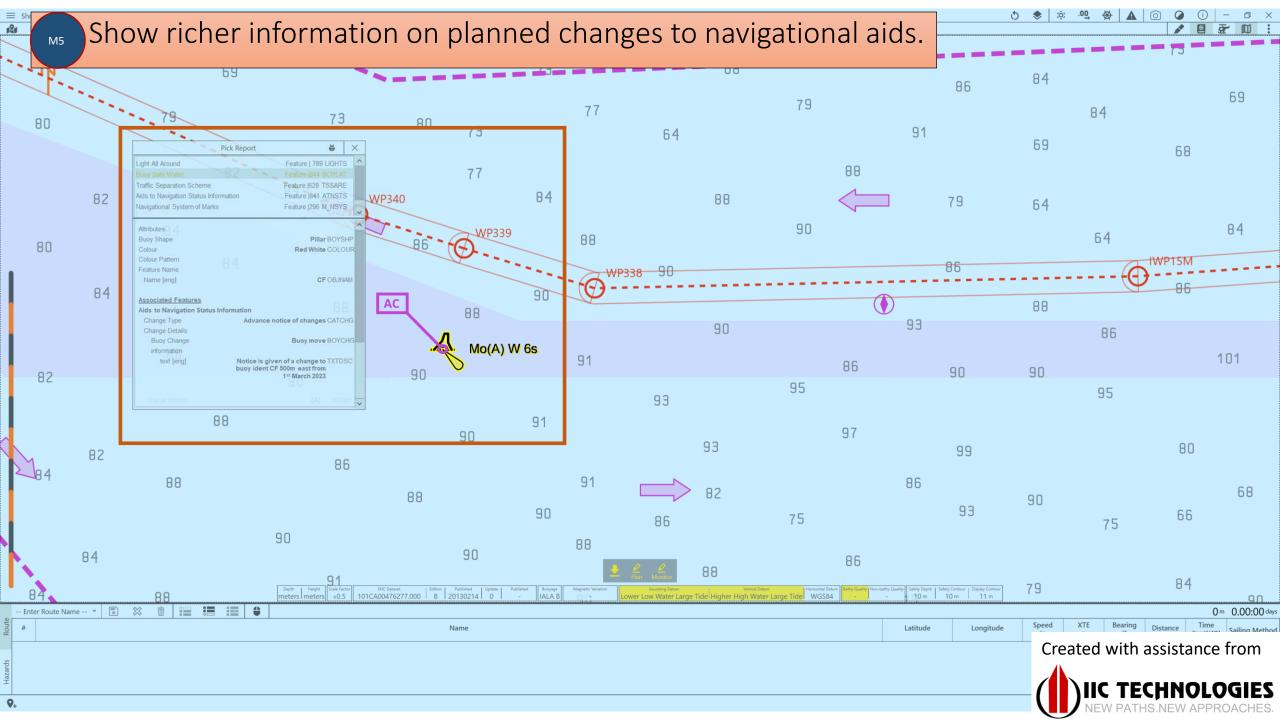
4.Discrepancy : DC







Show richer information on planned changes to navigational aids.



Discussion topics raised at the user consultations:

- Collect input on current use of the Nautical Publications;
- Gather feedback on the proposed use of these new Digital Nautical Publications;
- Gather feedback on the proposed portrayal;
- Collect additional stories and scenarios to help refine and complete the narrative;
- Adjust the planned input to IHO in the ongoing development of these standards and products.

What CCG has learned so far

- Very positive response.
- Further refinements are needed.
- Interactive user systems for demoing concepts have been requested.
- Important to remember to leave mariner in the driver seat and only provide options that mariner may use depending on situation at hand.
- Investigate adding references to specific Npub information to downloadable route plan templates.