# IHO Electronic Navigational Chart (ENC) Product Specification

Edition 1.1.0.20221025 - Xxxx 2022





Published by the International Hydrographic Organization 4b quai Antoine 1<sup>st</sup> Principauté de Monaco Tel: (377) 93.10.81.00 Fax: (377) 93.10.81.40 info@iho.int www.iho.int

# © Copyright International Hydrographic Organization 2022

This work is copyright. Apart from any use permitted in accordance with the Berne Convention for the Protection of Literary and Artistic Works (1886), and except in the circumstances described below, no part may be translated, reproduced by any process, adapted, communicated or commercially exploited without prior written permission from the International Hydrographic Organization (IHO). Copyright in some of the material in this publication may be owned by another party and permission for the translation and/or reproduction of that material must be obtained from the owner.

This document or partial material from this document may be translated, reproduced or distributed for general information, on no more than a cost recovery basis. Copies may not be sold or distributed for profit or gain without prior written agreement of the IHO Secretariat and any other copyright holders.

In the event that this document or partial material from this document is reproduced, translated or distributed under the terms described above, the following statements are to be included:

"Material from IHO publication [reference to extract: Title, Edition] is reproduced with the permission of the IHO Secretariat (Permission No ....../...) acting for the International Hydrographic Organization (IHO), which does not accept responsibility for the correctness of the material as reproduced: in case of doubt, the IHO's authentic text shall prevail. The incorporation of material sourced from IHO shall not be construed as constituting an endorsement by IHO of this product."

"This [document/publication] is a translation of IHO [document/publication] [name]. The IHO has not checked this translation and therefore takes no responsibility for its accuracy. In case of doubt the source version of [name] in [language] should be consulted."

The IHO Logo or other identifiers shall not be used in any derived product without prior written permission from the IHO Secretariat.

# **Contents**

Introdu	ction	1
1	Overview	.2
1.1	Scope	
1.2	References	
1.3	Terms, definitions and abbreviations	
1.3.1	Use of language	
1.3.2	Terms and definitions	
1.3.3	Abbreviations	
1.4	General S-101 data product description	
1.5	Data Product Specification metadata	
1.6	IHO Product Specification maintenance	
1.6.1	Introduction	
1.6.2	New Edition	
1.6.3	Revision	
1.6.4	Clarification	
1.6.5	Version numbers	
2	Specification Scope	9
3	Dataset Identification	10
5		
4	Data Content and Structure	
4.1	Introduction	
4.2	Application Schema	
4.3	Feature Catalogue	
4.3.1	Introduction	11
4.3.2	Feature types	11
4.3.3	Feature relationships	12
4.3.4	Information types	
4.3.5	Information relationships	14
4.3.6	Attributes	
4.4	Feature Object Identifier	16
4.5	Dataset	16
4.5.1	Introduction	16
4.5.2	Dataset rules	
4.5.3	Data Coverage rules	16
4.5.4	Dataset size	17
4.6	Display scale range	18
4.7	Dataset loading and display order	18
4.7.1	Dataset loading algorithm	
4.7.2	Dataset display order	19
4.8	Geometry	21
4.8.1	S-100 level 3a geometry	
4.8.2	Masking	23
5	Coordinate Reference Systems (CRS)	24
5 5.1	Introduction	
5.2	Horizontal Coordinate Reference System	
5.2 5.3	Vertical CRS for Soundings	
5.5		
6	Data Quality	26
6.1	Introduction	
6.1.1	Data compliance and usability	27
7	Data Capture and Classification	
8	Maintenance	27
o 8.1	Introduction	
o. i 8.2	Maintenance and update frequency	
o.2 8.3	Data source	
o.s 8.4	Production process	
0.4	r roudelier process	۱ ۷

3.5	Feature and Portrayal Catalogue management	28
9 9.1 9.2	Portrayal	28
10 10.1 10.1.1 10.1.2 10.1.3 10.1.4 10.1.5	Data Product Format (Encoding) Introduction Encoding of latitude and longitude Encoding of depths as coordinates. Numeric attribute encoding Text attribute values. Unknown attribute values	.29 .29 .29 .29
11 11.1 11.2 11.2.1 11.2.2 11.3 11.3.1 11.3.2 11.3.3 11.4 11.4.1 11.4.2 11.5	Data Product Delivery Introduction  Exchange Set.  Mandatory elements Optional elements. Dataset.  Datasets.  Dataset file naming.  New Editions, re-issues, updates and cancellations Support files. Support file Maming. Support file management. S-101 Exchange Catalogue Data integrity and encryption	.30 .31 .31 .31 .32 .32 .33 .33
12 12.1 12.1.1 12.1.2 12.1.3 12.1.4 12.2	Metadata	.36 .40 .42 .50
ANNEX	A - Data Classification and Encoding Guide	.57
	(B (Normative) - Data Product format (encoding)	
ANNEX	C - S-101 Validation Checks	79

# **Document History**

Changes to this Specification are coordinated by the S-101 Project Team (S-101PT), a Project Team under the IHO S-100 Working Group (S-100WG). New editions will be made available via the IHO web site. Maintenance of the Specification shall conform to IHO Resolution 2/2007 (as amended).

Version Number	Date	Approved By	Purpose	
Phase 1	May 2009	J. Powell	Initial Draft.	
Phase 1	June 2010	J. Powell	Merged all the phases back into a single document.	
Phase 1	July 2010	J. Powell	Added comments from AHO.	
Phase 1	September	J. Powell	Revised based on FG discussions.	
Phase 1	December 2010	J. Powell	Revised based on TSMAD 21.	
Phase 1	February 2011	J.Powell	Revised based on comments to phase 1 from 2J, FR, AU.	
Phase 2	April 2011	J.Powell	Revised based on comments from TSMAD22. Changed version to 0.1.0 to reflect movement to phase 2.	
Phase 2	November 2011	J.Powell	Revisions made based on comments from discussion papers circulated post TSMAD 22.	
Phase 3	February	J.Powell	Revisions made based on TSMAD23 decisions.	
Phase 3	May 2012	J.Powell	Added TSMAD24 Decisions into document.	
Phase 4	August 2012	J.Powell	Edited document to reflect TSMAD24 decisions.	
Phase 4	November 2012	J.Powell	Added comments from October 2012 round of TSMAD comments.	
Initial Draft	March 2013	J.Powell	Added comments from January 2013 round of TSMAD comments.	
Initial Draft	June 2013	J.Powell	Added decisions from TSMAD26.	
Initial Draft	December 2013	J.Powell	Added in decisions from TSMAD27.	
Draft 0.0.0	April/May 2014	S-100WG	Included S-101 portrayal. Most of the portrayal is covered by the catalogue, so much of the old S-52 guidance goes into the implementation guidance annex.	
Draft 0.0.1	February 2015	S-100WG	Added adjudicated comments from TSMAD29.	
Draft 0.0.2	January 2016	S-100WG	Incorporated editorial issues that were noted in draft 0.0.1. Also includes a revised metadata section.	
Draft 0.0.2	July 2017	S-100WG	Incorporated the decisions from S101PT1 and updated some editorial issues. Numbering remained the same to be consistent with the DCEG numbering.	
Draft 1.0.0	October 2018	S-100WG	Editorial S-101PT review and clean-up in preparation for final approval to publish as Edition 1.0.0.	
<u>Draft 1.1.0</u>	May 2022	<u>S-100WG</u>	New version for implementation and testing, updated to align with S-100 Edition 5.0.0.	

ENC Product Specification

.

Page intentionally left blank

# Introduction

S-101 is the Electronic Navigational Chart (ENC) Product Specification, produced by the International Hydrographic Organization. S-101 is designed to allow content, content definition (Feature Catalogues) and presentation (Portrayal Catalogues) to be updateable as "Plug and Play" system implementations

Based on the IHO Universal Hydrographic Data Model S-100, S-101 includes all the necessary components for both Hydrographic Offices to produce Electronic Navigational Charts (ENCs); and marine navigation systems (principally Electronic Chart Display and Information Systems (ECDIS)) to be able to ingest and properly display them. This Product Specification is designed to be flexible with the introduction of machine readable Feature and Portrayal Catalogues that will allow for managed change; and will enable the introduction of new navigationally significant features and their portrayal using a "just in time" methodology.

Deleted: without breaking

# 1 Overview

# 1.1 Scope

This document describes an S-100 compliant Product Specification for Electronic Navigational Charts, which will form the base navigation layer for an S-100 based marine navigation system. It specifies the content, structure, and metadata needed for creating a fully compliant S-101 ENC and for its portrayal within an S-100 system. This Product Specification includes the content model, the encoding, the Feature Catalogue, Portrayal Catalogue, metadata, and implementation guidance for developers.

# 1.2 References

S-52	IHO Specifications for Chart Content and Display Aspects of ECDIS, Edition 6.1(.1) – October 2014, with Clarifications up to June 2015				
S-100	IHO Universal Hydrographic Data Model, Edition 5,0.0				
ISO 639-2/T	Codes for the representation of names of languages – Part 2: Alpha-3 code				
ISO 3166-1	Codes for the Representation of Names of Countries and their Subdivisions – Part 1: Country Codes				
ISO/IEC 8211:1994	Specification for a Data Descriptive File for Information Interchange Structure Implementations				
ISO 8601:2004	Data Elements and Interchange Formats – Information Interchange – Representation of Dates and Times				
ISO 19101:2003	Geographic Information – Reference Model				
ISO 19103:2005	Geographic Information – Conceptual Schema Language				
ISO 19103-2:2005	Geographic Information – Conceptual Schema Language – Part 2				
ISO 19105:2000	Geographic Information – Conformance and Testing				
ISO 19107:2003	Geographic Information – Spatial Schema				
ISO 19108:2002	Geographic Information – Temporal Schema				
ISO 19109:2005	Geographic Information – Rules for Application Schema				
ISO 19110:2005	Geographic Information – Methodology for Feature Cataloguing				
ISO 19111:2007	Geographic Information – Spatial Referencing by Coordinates				
ISO 19113:2002	Geographic Information – Quality Principles				
ISO 19115-1	Geographic information – Metadata – Part 1 - Fundamentals. As amended by Amendment 01 (2018)				
ISO/TS 19115-3	Geographic information - Metadata - XML schema implementation for fundamental concepts				
ISO 19117:2012	Geographic Information – Portrayal				
ISO 19118:2005	Geographic Information – Encoding				
ISO 19131:2008	Geographic Information – Data Product Specifications				
ISO/TS 19138:2006	Geographic Information – Data Quality Measures				
ISO 19157:2013	Geographic Information – Data Quality				
ISO/IEC 19501:2005	Information Technology – Unified Modelling Language (UML), Version 1.4.2				
FIPS 186	Federal Information Processing Standards – Digital Signature Standard				

Commented [JW1]: UK: Conversion of S-57 to S-101 is a major (initial) consideration for HO when implementing S-101 coverage. Add to references: S-65 Annex B S-57 ENC to S-101 Conversion Guidance.

IHO Sec: **Not applied.** The References section is intended to list the references that have been utilized in developing the document, not additional references relevant to S-101. Perhaps there should be a sub-clause somewhere in S-101 (DCEG)?

**Commented [JW2]:** PRIMAR: S-52 latest updates are Dec 2020. "... with Clarifications up to December 2020".

IHO Sec: **Not applied.** S-52 Edition 6.1(,1) is updated with Clarifications to June 2015. It is the PL (4.0(.3)) that is updated to December 2020.

## 1.3 Terms, definitions and abbreviations

# 1.3.1 Use of language

Within this document:

- · "Must" indicates a mandatory requirement.
- "Should" indicates an optional requirement, that is the recommended process to be followed, but is not mandatory.
- "May" means "allowed to" or "could possibly", and is not mandatory.

# 1.3.2 Terms and definitions

## Accuracy

Closeness of agreement between a test result and the accepted reference values.

NOTE: A test result can be from an observation or measurement.

#### Aggregation

Special form of **association** that specifies a whole-part relationship between the aggregate (whole) and a component part.

#### **Alarm**

(MSC.302/A) a high-priority **alert**. Condition requiring immediate attention and action by the bridge team, to maintain the safe navigation of the ship.

#### Alert

(MSC.302/A) announcement of abnormal situations and conditions requiring attention. Alerts are divided in four priorities: **emergency alarms**, **alarms**, **warnings** and **cautions**. An alert provides information about a defined state change in connection with information about how to announce this event in a defined way to the system and the operator.

# **Application Schema**

Conceptual schema for data required by one or more applications.

# Association

Semantic relationship between two or more classifiers that specifies connections among their instances.

# Attribute

(1) Named property of an entity.

NOTE: Describes a geometrical, topological, thematic, or other characteristic of an entity.

(2) Feature within a classifier that describes a range of values that instances of the classifier may hold. NOTE: An attribute is semantically equivalent to a composition association; however, the intent and usage is normally different.

NOTE: "Feature" used in this definition is the UML meaning of the term.

# Boundary

Set that represents the limit of an entity.

NOTE: Boundary is most commonly used in the context of geometry, where the set is a collection of points or a collection of objects that represent those points.

# Caution

(MSC.302/A) lowest priority of an **alert**. Awareness of a condition which does not warrant an **alarm** or warning condition, but still requires attention out of the ordinary consideration of the situation or of given information.

# Class

Description of a set of objects that share the same **attributes**, operations, methods, **relationships**, and semantics.

NOTE: A class represents a concept within the system being modelled. Depending on the kind of model, the concept may be real-world (for an analysis model), or it may also contain algorithmic and computer implementation concepts (for a design model). A classifier is a generalization of class that includes other class-like elements, such as data type, actor and component.

#### Classification

The process of determining the appropriate **data type** within a **feature catalogue** for a particular real world feature, including consideration of **data quality**.

#### Coordinate

One of a sequence of n numbers designating the position of a **point** in n-dimensional space.

NOTE: In a coordinate reference system, the coordinate numbers are qualified by units.

## Coordinate Reference System

Coordinate system that is related to an object by a datum.

NOTE: For geodetic and vertical datums, the object will be the Earth.

# **Coordinate Tuple**

Ordered list of coordinates where the number and order of coordinates is identical to the axes of the coordinate reference system.

#### Curve

1-dimensional geometric primitive, representing the continuous image of a line.

NOTE: The boundary of a curve is the set of points at either end of the curve. If the curve is a cycle, the two ends are identical, and the curve (if topologically closed) is considered to not have a boundary. The first point is called the start point, and the last is the end point. Connectivity of the curve is guaranteed by the "continuous image of a line" clause. A topological theorem states that a continuous image of a connected set is connected.

#### **Curve Seament**

1-dimensional geometric object used to represent a continuous component of a **curve** using homogeneous interpolation and definition methods.

NOTE: The geometric set represented by a single curve segment is equivalent to a curve.

#### **Data Product**

A dataset or dataset series that conforms to a data product specification.

## **Data Quality**

A set of elements describing aspects of quality, including a measure of quality, an evaluation procedure, a quality result, and a scope.

# Data Type

Specification of a value domain with operations allowed on values in this domain.

NOTE: Data types include primitive predefined types and user-definable types.

NOTE: A data type is identified by a term, for example Integer.

 ${\sf EXAMPLES:} \ Integer, \ {\sf Real, Boolean, String, DirectPosition} \ and \ {\sf Date}$ 

# Dataset

An identifiable collection of data.

NOTE: A dataset may be a smaller grouping of data which, though limited by some constraint such as spatial extent or feature type, is located physically within a larger dataset. Theoretically, a dataset may be as small as a single feature contained within a larger dataset. A hardcopy map or chart may be considered a dataset.

# Datum

Parameter or set of parameters that define the position of the origin, the scale, and the orientation of a **coordinate** system.

# Display Priority

Hierarchy to determine which **feature** is to be displayed when two features overlap. Priority 2 overwrites priority 1.

# **ECDIS**

A navigation information system which with adequate back-up arrangements can be accepted as complying with the up-to-date chart required by regulations V/19 and V/27 of the 1974 SOLAS Convention, as amended, by displaying selected information from a System Electronic Navigational Chart (SENC) with positional information from navigation sensors to assist the Mariner in route planning and route monitoring, and if required display additional navigation-related information.

**Commented [JW3]:** NIWC: Recommend remove (or update).

- Applies to drawing instructions, not features
- A feature can have multiple drawing instructions, each with different priorities.
- The hierarchy only applies within a display plane the display planes form their own hierarchy.

IHO Sec: To be discussed. Suggest that the definition should be updated.

Commented [JW4]: NIWC: I believe term "SENC" has been proposed to be dropped. See IMO NCSR 9/WP.6 See page 4

PRIMAR [For "ECDIS", "Radar Priority", "SENC" and "throughout document"]: Replace SENC with System database? Or considered too early for 1.1.0 version?

IHO Sec: To be discussed.

Edition 1.1.0

## **ECDIS Chart 1**

An ECDIS version of INT 1, including all symbols, line styles and colour coding used for chart presentation. Intended for the Mariner for both familiarization with ECDIS and to look up specific symbols.

#### Emergency Alarm

(MSC.302/A) highest priority of an **alert**. A condition presenting an immediate danger to human life or to the ship and its machinery exists and that immediate action must be taken.

#### **ENC**

The **dataset**, standardized as to content, structure and format, issued for use with **ECDIS** by or on the authority of a Government authorized Hydrographic Office or other relevant government institution, and conforming to IHO standards. The ENC contains all the chart information necessary for safe navigation and may contain supplementary information in addition to that contained in the paper chart which may be considered necessary for safe navigation.

#### Enumeration

A fixed list of valid identifiers of named literal values. **Attributes** of an enumerated type may only take values from this list.

#### **Feature**

Abstraction of real world phenomena.

NOTE: A feature may occur as a type or an instance. Feature type or feature instance should be used when only one is meant.

EXAMPLE: The phenomenon named 'London Eye' may be classified as a feature instance with other phenomena into a feature type 'landmark'

#### Feature Association

Relationship that links instances of one feature type with instances of the same or a different feature type

# Feature Attribute

Characteristic of a feature.

NOTE: A feature **attribute** may occur as a type or an instance. Feature attribute type or feature attribute instance is used when only one is meant.

NOTE: A feature **attribute** type has a name, a **data type** and a domain associated to it. A feature **attribute** instance has an attribute value taken from the value domain of the feature **attribute** type.

NOTE: In a **feature catalogue**, a feature **attribute** may include a value domain but does not specify **attribute** values for feature instances.

EXAMPLE 1: A feature attribute named *communication channel* may have an attribute value *VHF0007* which belongs to the data type *text* 

EXAMPLE 2: A feature attribute named *length* may have an attribute value 82.4 which belongs to the data type *real* 

# **Feature Catalogue**

A catalogue containing definitions and descriptions of the **feature** types, **feature attributes**, and **feature associations** occurring in one or more sets of geographic data.

# **Geometric Primitive**

Geometric object representing a single, connected, homogeneous element of geometry.

NOTE: Geometric primitives are non-decomposed objects that present information about geometric configuration. They include points, curves, surfaces, and solids.

# **Human Readable**

A representation of information that can be naturally read by humans.

# Identifier

A linguistically independent sequence of characters capable of uniquely and permanently identifying that with which it is associated.

# Indication

Visual indication giving information about the condition of a system or equipment.

**Commented [JW5]:** DE: Non-decomposed -> non-decomposable.

IHO Sec: Not applied. I think this definition and the Note Has been taken directly from ISO. TBC.

#### Instance

Entity to which a set of operations can be applied and which has a state that stores the effects of the operations.

NOTE: See feature.

# **Machine Readable**

A representation of information that can be processed by computers.

# Maximum Display Scale

The maximum (largest) scale with which the data is intended to be displayed.

# Metadata

Data about data.

# Minimum Display Scale

The minimum (smallest) scale with which the data is intended to be displayed.

#### Model

Abstraction of some aspects of universe of discourse.

NOTE: A semantically complete abstraction of a system.

# Multiplicity

Specification of the number of possible occurrences of a property, or the number of allowable elements that may participate in a given relationship.

EXAMPLES: 1..\* (one to many); 1 (exactly one); 0..1 (zero or one)

#### Overscale

The viewing scale is larger than the value considered by the data producer to be the largest intended (maximum) display scale for the data.

#### Point

0-dimensional geometric primitive, representing a position.

NOTE: The  $\boldsymbol{boundary}$  of a point is the empty set.

# **Portrayal Catalogue**

Collection of defined portrayals for a feature catalogue.

NOTE: Content of a portrayal catalogue includes portrayal functions, symbols, and portrayal context.

# Radar Priority

The IMO ECDIS Performance Standard requires that radar can be switched off with a "single action control" in order to see SENC and Mariners information clearly. However certain other information, such as planned route, safety contour, coastline should always be written over the radar.

# Radar Transparency

A method of varying the transparency of radar in a continuous progression from no radar to a totally opaque radar overlay, by merging the radar colour with the colour of the feature it overlays at each pixel.

# Record

Finite, named collection of related items (objects or values).

NOTE: Logically, a record is a set of pairs <name, item >.

# Relationship

Semantic connection among model elements.

NOTE: Kinds of relationships include association, generalization, metarelationship, flow, and several kinds grouped under dependency.

# Scale Minimum

The smallest scale at which a feature is intended to be displayed (for example, a minor light, with a scale minimum of 1:45,000, would not normally be displayed at a scale of 1:90,000).

# SENC

In **ECDIS** means a database, in the manufacturer's internal ECDIS format, resulting from the loss-less transformation of the entire **ENC** contents and its updates. It is this database that is accessed by ECDIS for the display generation and other navigational functions, and is at least equivalent to an up-to-date

Commented [JW6]: Christian review 11/07/22: Scale definitions aligned with S-100 5.0.0 as agreed at Scales Sub-Group meeting (26 November 2021).

Not sure it is the best one as a dataset can be displayed at a scale larger than MaxDS (possibly with overscale indication) or smaller than the MinDS if no smaller scale dataset is available. See <a href="https://github.com/iho-ohi/S-101-Documentation-and-FC/issues/11">https://github.com/iho-ohi/S-101-Documentation-and-FC/issues/11</a>

Commented [JW7]: IHO Sec.

Commented [JW8]: NIWC: "intended" because the data can be displayed outside of it's scale band in some circumstances, such as filling in empty areas of the chart window.

GB: The ownness is on the data producer to determine the MaxDS. **Maximum Display Scale**: The maximum display scale with which the data producer had intended the data to be displayed.

IHO Sec: **Not applied.** Consider that this has been covered by added the "intended" phrase.

AU: Definition of Maximum and Minimum Display scale need more work. Some suggestions for discussion:

maxDScale – Optimum ratio between the level of detail and the accuracy of the information provided. It is the recommended maximum MSVS for the data coverage.

minDScale – Recommended smallest MSVS for the data coverage due to an elevated possibility of data cluttering and reduced data clarity and readability.

IHO Sec: **Not applied.** To be addressed in conjunction with ENC Scales and Data Load/Unload Sub-Group discussions.

**Deleted:** The larger value of the ratio of the linear dimensions of features of a dataset presented in the display and the actual dimensions of the features represented (largest scale) of the scale range of the dataset.

Commented [JW9]: IHO Sec.

Commented [JW10]: NIWC: "intended" because the data can be displayed outside of it's scale band in some circumstances, such as filling in empty areas of the chart window.

**Deleted:** The smaller value of the ratio of the linear dimensions of features of a dataset presented in the display and the actual dimensions of the features represented (smallest scale) of the scale range of the dataset.

Commented [JW11]: NIWC: See S-52 PresLib 10.1.10.1 Overscale Indication: This overscale indication is required by IMO PS [3] whenever the display scale exceeds the compilation scale.

IHO Sec: **Not applied.** To be addressed in conjunction with ENC Scales and Data Load/Unload Sub-Group discussions.

Commented [JW12]: NIWC: Recommends delete these

IHO Sec: What is the justification for this proposal?

**Commented [JW13]:** NIWC: Can be overridden via "Ignore SCAMIN" context parameter.

Commented [JW14]: NIWC: See comment above regarding SENC. Amend "SENC" to "System Electronic Navigational Chart"

paper chart. The SENC may also contain information added by the mariner and information from other sources.

## Skin of the Earth

A defined set of non-overlapping geographic features of geometric primitive surface, <u>completely</u> covering an area equivalent to that of meta-features **Data Coverage**.

#### Surface

Connected 2-dimensional **geometric primitive**, representing the continuous image of a region of a plane.

NOTE: The boundary of a surface is the set of oriented, closed **curves** that delineate the limits of the surface.

## Symbol Size

The size is specified in normalized units of 0.01 mm. The minimum dimension is always more than 4 mm. This size applies to display on a standard minimum screen.

#### **Temporal Reference System**

Reference system against which time is measured.

#### Text Label

A textual description of a **feature**. Can be formatted to include standard text as well as **feature attribute** values. For example, light descriptions, place names etc.

# Transparent Fill

A method of identifying features of **geometric primitive surface** by covering a given percentage of each 4 pixel square with the fill colour, leaving the remainder "transparent". Used to ensure the information underneath shows through.

#### **Vertical Datum**

Datum describing the relation of gravity-related heights or depths to the Earth.

## Viewing Scale

The value of the ratio of the linear dimensions of **features** of a **dataset** presented in the display and the actual dimensions of the **features** represented of the **dataset**.

# Warning

(MSC.302/A) alert for condition requiring immediate attention, but no immediate action by the bridge team. Warnings are presented for precautionary reasons to make the bridge team aware of changed conditions which are not immediately hazardous, but may become so if no action is taken.

# 1.3.3 Abbreviations

CRS Coordinate Reference System

DCEG Data Classification and Encoding Guide

ECDIS Electronic Chart Display and Information System

ENC Electronic Navigational Chart
EPSG European Petroleum Survey Group

GFM General Feature Model

IEC International Electrotechnical Commission
IHO International Hydrographic Organization
IMO International Maritime Organization

ISO International Organization for Standardization

MSVS Mariners Selected Viewing Scale
SENC System Electronic Navigational Chart

SOLAS Safety of Life at Sea
SVG Scalable Vector Graphics
S-100WG IHO S-100 Working Group

Commented [JW15]: NIWC: Recommends delete these entries.

IHO Sec: What is the justification for this proposal?

**Commented [JW16]:** NIWC: Recommends delete these entries.

IHO Sec: What is the justification for this proposal?

**Commented [CM17]:** Definition agreed at meeting 26 November 2021

NIWC: Viewing scale is not solely related to features or dataset content: "... linear dimensions of features of a dataset presented on in-the display and the actual dimensions of the features represented of the dataset."

IHO Sec: **Not applied.** To be addressed in conjunction with ENC Scales and Data Load/Unload Sub-Group discussions.

Deleted:  $\P$ 

Edition 1.1.0

**Commented [JW18]:** NIWC: See comment above regarding SENC.

R

S-101PT S-101 Project Team

TIFF Tagged Image File Format
UML Unified Modelling Language
URL Universal Resource Locator
XML Extensible Markup Language

# 1.4 General S-101 data product description

NOTE: This information contains general information about the data product.

Title: Electronic Navigational Chart

Abstract: An Electronic Navigational Chart (ENC) is a vector chart produced on the authority

of a government authorized Hydrographic Office or other relevant government institution. Its primary purpose is for use within an Electronic Chart Display and Information System (ECDIS) to meet International Maritime Organization (IMO) and Safety of Life at Sea (SOLAS) chart carriage requirements; however it may also be used as the base dataset in other S-100 based marine navigation systems. The ENC contains an extraction of real world information necessary for the safe navigation of

essels.

Content: The Product Specification defines all requirements to which ENC data products must

conform. Specifically it defines the data product content in terms of features and attributes within the Feature Catalogue. The display of features is defined by the symbols and rule sets contained in the Portrayal Catalogue. The Data Classification and Encoding Guide (DCEG) provides guidance on how data product content must

be captured. (Annex A.)

Spatial Extent:

**Description:** Areas specific to marine navigation.

East Bounding Longitude: 180° West Bounding Longitude: -180° North Bounding Latitude: 90° South Bounding Latitude: -90°

**Purpose:** The purpose of an ENC dataset is to provide official navigational data for navigation

systems for the safe passage and route planning of vessels between destinations.

1.5 Data Product Specification metadata

NOTE: This information uniquely identifies this Product Specification and provides information about its creation and maintenance. For further information on dataset metadata see clause 12.

Title: The International Hydrographic Organization Electronic Navigational Chart Product

Specification

S-100 Version: 5,0.0

S-101 Version: 1.1,0

Date: Xxxx 2022

Language: English
Classification: Unclassified

Contact: International Hydrographic Organization

4b Quai Antoine 1er

B.P. 445

Deleted: 4

Deleted: general

Deleted: 0

**ENC Product Specification** 

MC 98011 MONACO CEDEX Telephone: +377 93 10 81 00 Fax: + 377 93 10 81 40 Email: info@iho.int

URL: www.iho.int Identifier: S-101

Maintenance: Changes to the Product Specification S-101 are coordinated by the S-101 Project

Team (S-101PT), a Project Team under the IHO S-100 Working Group (S-100WG), and must be made available via the IHO web site. Maintenance of the Product

Specification must conform to IHO Resolution 2/2007, as amended.

Deleted: Technical

#### 1.6 **IHO Product Specification maintenance**

#### Introduction 1.6.1

Changes to S-101 will be released by the IHO as a New Edition, revision, or clarification.

## **New Edition**

New Editions of S-101 introduce significant changes. New Editions enable new concepts, such as the ability to support new functions or applications, or the introduction of new constructs or data types. New Editions are likely to have a significant impact on either existing users or future users of S-101. All cumulative revisions and clarifications must be included with the release of approved New Editions.

#### 1.6.3 Revision.

Revisions are defined as substantive semantic changes to S-101. Typically, revisions will change S-101 to correct factual errors; or introduce necessary changes that have become evident as a result of practical experience or changing circumstances. A *revision* must not be classified as a clarification. Revisions could have an impact on either existing users or future users of S-101. All cumulative clarifications must be included with the release of approved revisions.

Changes in a revision are minor and ensure backward compatibility with the previous versions within the same Edition. Newer revisions, for example, introduce new features and attributes. Within the same Edition, a dataset of one version could always be processed with a later version of the Feature and Portrayal Catalogues.

In most cases a new Feature Catalogue or Portrayal Catalogue will result in a revision of S-101.

#### 1.6.4 Clarification

Clarifications are defined as non-substantive changes to S-101. Typically, clarifications: remove ambiguity; correct grammatical and spelling errors; amend or update cross references; and insert improved graphics. A clarification must not cause any substantive semantic change to S-101.

Changes in a clarification are minor and ensure backward compatibility with the previous versions.

# Version numbers

The associated version control numbering to identify changes (n) to S-101 must be as follows:

New Editions denoted as **n**.0.0

Revisions denoted as n. n.0

Clarifications denoted as n.n. n

# Specification Scope

Scope ID: Global Level: 006\_- series Deleted: s

S-101 Xxxx 2022 Edition 1.1.0

Deleted: s

Deleted: corrections

Level name: ENC Dataset

# **Dataset Identification**

A dataset that conforms to this Product Specification may be identified by its discovery metadata as defined in clause 12.

Title: **Electronic Navigational Chart** 

Alternate Title:

Abstract: S-101 ENCs must be produced in accordance with the rules

defined in the S-101 Product Specification. The S-101 Product Specification contains all the information necessary to enable Hydrographic Offices to produce a consistent ENC; and manufacturers to use that data efficiently within navigation

systems.

**Topic Category:** Transportation (ISO 19115-1 MD\_TopicCategoryCode 018)

**Geographic Description:** Areas specific to marine navigation

Spatial Resolution: An ENC dataset and Data Coverage features must carry a value

for maximum display scale. Each Data Coverage feature must also carry a value for minimum display scale. Values must be

taken from the following Table:

**\_**Table 3-1, − ENC Minimum Display and Maximum Display Scales

Scale
NULL (only allowed on minimum display scale where the maximum display scale = 10,000,000)
1:10,000,000
1:3,500,000
1:1,500,000
1:700,000
1:350,000
1:180,000
1:90,000
1:45,000
1:22,000
1:12,000
1:8,000
1:4,000
1:3,000
1:2,000
1:1,000

Purpose: Electronic Navigational Chart for use in Electronic Chart Display

and Information Systems

Language: English (Mandatory), other (Optional)

Classification: Data may be classified as one of the following: **Commented [JW19]:** PRIMAR: Add S-101 to ENC to avoid confusion with S-57 ENC (which normally is referred to as ENC).

IHO Sec: To be discussed. Not sure about this - and also if the alternate title is going to have S-101 added shouldn't this also be added to the title?

Commented [JW20]: PRIMAR: S-101 could be used both for human and machine readable purposes.
This could be emphasised in the abstract by replacing the word

'efficiently" with "both, human and machine readable

IHO Sec: To be discussed. If this change is to be made suggest that the text read "... use that data efficiently within both human and machine-readable navigation systems". Am a little concerned though that this may be interpreted that S-101 will be "locked in" for use in MASS when it may need to be a

Commented [JW21]: NIWC: There are numerous proposed changes to this section that are based on the re-introduction of Optimum Display Scale – refer to NIWC track-changed document.

IHO Sec: **Not applied.** To be addressed in conjunction with ENC Scales and Data Load/Unload Sub-Group discussions.

Formatted: Font: 9 pt

- 1) Unclassified;
- 2) Restricted:
- 3) Confidential;
- 4) Secret:
- 5) Top Secret:
- 6) Sensitive but Unclassified;
- 7) For Official Use Only:
- 8) Protected; or
- 9) Limited Distribution.

Spatial Representation Type: Vector

Point of Contact: Producing Agency

Use Limitation: Not to be used for navigation on land

# 4 Data Content and Structure

#### 4.1 Introduction

An S-101 ENC is a feature-based product. The content information is described in terms of a General Feature Model and a Feature Catalogue.

# 4.2 Application Schema

S-101 conforms to the General Feature Model (GFM) from S-100 Part 3. The GFM is the conceptual model and the implementation is defined in the Feature Catalogue. The S-101 Application Schema is realised in the Feature Catalogue and the Product Specification only contains specific examples.

# 4.3 Feature Catalogue

# 4.3.1 Introduction

The S-101 Feature Catalogue describes the feature types, information types, attributes, attribute values, associations and roles which may be used in an ENC.

The S-101 Feature Catalogue is available in an XML document which conforms to the S-100 XML Feature Catalogue Schema and can be downloaded from the IHO website. S-101 Annex A – Data Classification and Encoding Guide, constitutes a human readable interpretation of the Feature Catalogue.

# 4.3.2 Feature types

Feature types provide descriptive attributes, and can optionally be associated with geometry whice describes the features shape and position.

Further details of feature types can be found in Annex A – Data Classification and Encoding Guide clause 2.1 and Sections 4-23.

# 4.3.2.1 Geographic

Geographic (geo) feature types form the <u>principal</u> content of the ENC and are fully defined by the rassociated attributes and information types.

# 4.3.2.1.1 Skin of the Earth

Each area covered by a meta-feature **Data Coverage** must be totally covered by a set of geo features of geometric primitive type surface that do not overlap each other (the Skin of the Earth). Feature types that comprise the Skin of the Earth are listed below:

Depth Area Dredged Area

Land Area

**Commented [JW22]:** NIWC: Given that this is described in the DCEG, recommend removal of subsections. If the subsections are retained, they should agree with the descriptions provided in the DCEG.

IHO Sec: **To be discussed.** Agree that the detailed descriptions should be only in one document.

**Commented [JW23]:** Derived from NIWC – see NIWC track-changed document.

Deleted: principle

Edition 1.1.0

**Commented [JW24]:** NIWC: Recommend this information is moved to the DCEG and referenced from here if desired. These are classification/encoding requirements.

IHO Sec: To be discussed.

# **Unsurveyed Area**

The geometry of coincident boundaries between Skin of the Earth features in a dataset must not be duplicated.

#### Metadata features 4.3.2.2

Metadata features contain information about other features within a dataset. Information defined by meta features override the default metadata values defined by the dataset descriptive records. Meta attribution on individual features overrides attribution on meta features.

Further details of metadata feature types can be found in Annex A - Data Classification and Encoding Guide. Section 3.

#### 4.3.2.3 Cartographic

Cartographic features contain information about the cartographic representation (including text) of realworld entities.

#### 4.3.3 Feature relationships

A feature relationship links instances of one feature type with instances of the same or a different feature type. There are types of defined feature relationships in S-101 as described in the following sub clauses.

4.3.3.1

#### 4.3.3.2 Feature association

A feature association is used to describe a relationship between two feature types that involves connections between their instances.

EXAMPLE: A Caution Area feature provides additional caution information to the Archipelagic Sea Lane feature. An association named Caution Area Association is used to relate the two features; roles are used to convey the meaning of the relationship.



Figure 4-1, - Feature association

#### 4.3.3.3 Aggregation

An aggregation is a relationship between two or more feature types where the aggregation is made up of component features.

EXAMPLE: An Island Group feature may be composed of multiple Land Area features to indicate the name of a group of islands.

**Commented [TR25]:** Changes to skin of the earth features have a consequential impact on conversion, although the modelling better reflects the real world reviewers are invited to comment on whether this improvement warrants the additional effort during conversion given that there is no obvious end user

JW 07/10/22: DCEG Sub-Group decision (05/10/22) is to remove DockArea and LockBasin from the Skin of the Earth.

DE: Answer to comment from Thomas Richardson: Changes in skin of the earth features are an additional difficulty in conversion. Especially in the dual fuel period the data will not represent reality optimally. However, with the UNSARE/Unsurveyed Area workaround it can be automated

and should not cause problems once dual fuel is gone. Then the data should be reviewed and Unsurveyed Area features

replaced where necessary.
This highlights the fundamental problem during dual fuel, that the best (easiest) way to deal with constant conversion from S-57 to S-101 or vice versa is to avoid feature classes and attributes that do not exist in one of the two standards. But this limits the data to the least common denominator and prevents S-101 data from using its full potential.

## Deleted: Dock Area¶ Lock Basin ¶

Commented [JW26]: GB: S-101 model better represents the real world, e.g., Pontoon's float on depth areas, so pontoons should not be Skin of the Earth. This presents problems (time to correct) Conversion of S-57 to S-100 SoE features, however methods for removing Pontoons as SoE using CARIS are well advanced, and we do consider this a

IHO Sec: Not sure what this means (to be clarified). Is this suggesting that no change is proposed, or no change from S-57?

**Commented [JW27]:** NIWC: This concept is directly carried forward from S-57 and is inconsistent with S-100. Recommend replacing with information associations.

Commented [JW28]: NIWC: This describes an information

Commented [JW29]: NIWC: Rather than overriding attributes of the feature, it would be more in line with  $\tilde{S}$ -100 principles to use an association to the appropriate information object

Commented [JW30]: NIWC: Although metadata features are described in the FC, the FC does not (currently) describe the relationships between meta features and the features to which the meta features apply.

Commented [JW31]: NIWC: An information association is not a feature relationship.

IHO Sec: Agree. Applied.

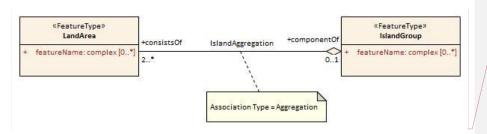
Deleted: four

**Moved down [1]: Information association**An information association is used to describe a relationship between a feature type, spatial object, or information type on one side and an information type on the other side.  $\P$ 

Formatted: Font: 9 pt

Commented [TS33]: Figure needs to be reviewed to determine if any amendment is required for changes to associations introduced in S-100 Edition 5.0.0.

Deleted: 3



Commented [TS34]: Figure needs to be reviewed to determine if any amendment is required for changes to associations introduced in S-100 Edition 5.0.0.

Figure 4-2,- Aggregation

# Composition

A composition is a strong aggregation. In a composition, if a container feature is deleted then all of its containee features are deleted as well.

EXAMPLE: If a feature type that is considered a structure feature, such as a beacon, is deleted, then all of its component feature types that make up the equipment composition, such as lights and fog signals must be deleted as they make up the **Structure/Equipment** Composition.



Figure 4-4 - Composition

# 4.3.4 Information types

4.3.3.4

Information types define identifiable pieces of information in a dataset that can be shared using information associations. They have attributes but have no geometry.

Further details of information types can be found in Annex A – Data Classification and Encoding Guide clauses 2.3, 2.4.7 and Section 24.

# 4.3.4.1 Spatial quality

Spatial quality attributes are carried in an information class called **Spatial Quality**. Only points, multipoints and curves can be associated with spatial quality. Currently no use case for associating surfaces with spatial quality attributes has been identified, therefore this is prohibited. Vertical uncertainty is prohibited for curves as this dimension is not supported by curves.

Commented [TS35]: Figure needs to be reviewed to determine if any amendment is required for changes to associations introduced in S-100 Edition 5.0.0.

Commented [JW36]: DE: All different kinds of information types should at least be mentioned. -> Contact Details, Service Hours, Non-Standard Working Day, Nautical Information, Spatial quality (see DCEG 24.1 – 24.5)

IHO Sec: Have chosen to only include references to the relevant clauses of the DCEG (as for earlier types). Perhaps there is an argument if this is accepted to remove clause 4.3.4.1? **To be discussed.** 

Commented [JW37]: NIWC: Recommends delete.

 $\ensuremath{\mathsf{IHO}}$  Sec: To be discussed in association with other comments for this clause.

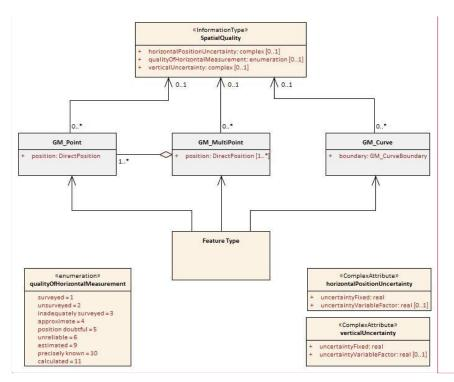


Figure 4-5 - Spatial Quality information type

# 4.3.5 Information relationships

An information relationship links instances of an information type with instances of a feature type, spatial object, or information type. Just as with feature relationships, the relationship may take the form of an association, aggregation, or composition.

# 4.3.5.1 Information association

An information association is used to describe a relationship between a feature type, spatial object, or information type on one side and an information type on the other side.

EXAMPLE: A Nautical Information information type provides additional information to any geo feature using an information association called additional information.



Figure 4-3 - Information association

# 4.3.5.2 Spatial associations

The information association "Spatial association" provides the binding between spatial objects and spatial quality. It is noted here because the S-100 feature catalogue model is incapable of describing this relationship.

**Commented [TS38]:** This Figure needs to be updated to reflect the changes in the modelling of SpatialQuality introduced in DCEG Edition 1.0.2 (Raphael?).

**Commented [JW39]:** DE: See DCEG 24.5. qualityOfHorizontalMeasurement: only values 4 and 5 are

IHO Sec: Agree – needs to be updated. However, as for above comment, does this need to be in 2 places? Suggest remove this clause altogether. **To be discussed.** 

NIWC: This is inaccurate:

• The modelling of SpatialQuality has changed: add spatialAccuracy

QoBD may have an association to SpatialQuality through
 QoBDComposition

The relationships shown here are simplifications of those described in S-100 5.0.0 Figure 7-3 Geometry:



IHO Sec: To be discussed in association with other comments for this clause. However, if this revised UML diagram is correct, suggest that it replace the current DCEG

**Commented [JW40]:** NIWC: See comments above for clause 4.3.3 and (former) 4.3.3.1. Suggested new clause "Information relationships".

IHO Sec: To be confirmed.

Commented [JW41]: NIWC: Moved from (former) clause

IHO Sec: To be confirmed.

Moved (insertion) [1]

Commented [TS42]: Figure needs to be reviewed to determine if any amendment is required for changes to associations introduced in S-100 Edition 5.0.0.

Formatted: Font: 9 pt

Deleted: 1

**Commented [JW43]:** NIWC: Suggested new clause "Information relationships".

IHO Sec: To be confirmed.

Any spatial type other than surface may be associated with spatial quality (no use case for associating surfaces with spatial quality attributes has been identified). Vertical uncertainty is prohibited for curve as this dimension is not supported by curves.

#### 4.3.6 **Attributes**

S-101 defines attributes as either simple or complex.

#### 4.3.6.1 Simple attributes

S-101 uses seven types of simple attributes; they are listed in the following Table:

Table 4-1 - Simple attribute types

Туре	Definition		
Boolean	the value is a logical value either 'True' or 'False'		
Integer the value is an integer number			
Real	the value is a floating point number		
Enumeration	the value is one of a list of predefined values		
Free Text	the value is general text. This is also defined as CharacterString		
Truncated Date	the value is a date according to the Gregorian calendar, and allows for partial dates to be provided		
Time	the value is a 24 hour time, it may contain a time zone		

#### 4.3.6.2 Complex attributes

Complex attributes are aggregations of other attributes that are either simple or complex. The aggregation is defined by means of attribute bindings. Bindings of complex attributes may be represented in UML by a composition (Figure 4-6 below, left, BuoyLateral/topmark and topmark/shapeInformation compositions) or a local attribute (Figure 4-6, right, BuoyCardinal attributes) topmark and featureName). S-101 uses the convention on the right.

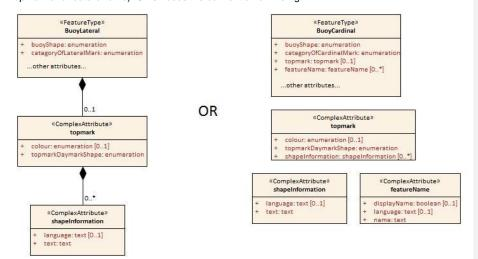


Figure 4-6 - Complex attribute

EXAMPLE: In the left example the complex attribute topmark has three sub attributes, one of which (shape information) is itself complex. The Buoy Lateral feature may optionally include one instance

Commented [JW44]: NIWC: Recommend remove existing description and refer to S-100: As written:

- precludes use of URI/URL/URN, dateTime, and code list
- Is simplistic doesn't describe UOM, constraints, etc.

IHO Sec: Tend to agree,. However am not sure that Table 5-A-13 is the best reference. Attribute types are also described in clause 2.4.2 of the DCEG. Perhaps this should be referenced? To be discussed.

Deleted: 2

Commented [JW45]: DE: A side by side comparison of two ways to represent complex attributes is only useful if they both represent the same feature and its complex attributes. Otherwise the figure is just confusing. Differences in notation could well be caused by the different nature of the features and not by the way of representing the connections. Figure 4-6 feels like comparing apples to oranges. Figure 4-6 should show different notations for the same feature

and its complex attributes, not different features (even if they

IHO Sec: Tend to agree. Raphael to supply updated UML?

of **topmark**. In the right example the **Buoy Cardinal** feature may optionally include one instance of **topmark** (as for the left example) and one or more instances of **feature name**.

# 4.4 Feature Object Identifier

Each real world feature within an ENC must have a unique universal Feature Object Identifier. This identifier is formed by the binary concatenation of the contents of the subfields of the "Feature Object Identifier" [FOID] field. Information types must not have a FOID.

The FOID may be used to identify that the same feature has instances in separate datasets. For example, the same feature included in different maximum display scale datasets or a feature being split by the ENC dataset limits within the same maximum display scale.

FOIDs must not be repeated in a dataset. Where a real-world feature has multiple parts within a single ENC dataset due to ENC dataset limit truncations, the feature will reference each spatial part of the feature within the dataset. This is accomplished in the ISO/IEC 8211 encoding by including a Spatial Association for each disjoint component. When a feature's geometry is split each component must be represented by a separate spatial feature that the feature refers to.

Where a real-world feature is repeated in <u>multiple</u> datasets of different maximum display scale, the FOID should be repeated for each instance of the feature, Where this occurs, all instances of the geo feature must be identical, that is same feature class and attribute values.

# 4.5 Dataset

# 4.5.1 Introduction

A dataset is a grouping of features, attributes, geometry and metadata which comprises a specific coverage.

## 4.5.2 Dataset rules

In order to facilitate the efficient processing of ENC data the geographic coverage of a given **maximum display scale** may be split into multiple datasets (see clause 4.5.4).

The discovery metadata of a dataset must list all the **Data Coverage** features contained within that dataset and their assigned scale attributions.

An ENC update dataset must not change the limit of a **Data Coverage** feature for the base ENC dataset. Where the limit of a **Data Coverage** feature for a base ENC dataset is to be changed, this must be done by issuing a New Edition of the dataset.

A dataset must not cross the 180° meridian.

# 4.5.3 Data Coverage rules

- All base datasets (new dataset, new edition and re-issue) must contain at least one Data Coverage feature.
- The data boundary of the base dataset is defined by the extent of the Data Coverage features and
  must be contained within the bounding box.
- Data Coverage features from different datasets covering the same geographical area must have non-overlapping, continuous display scale ranges.

[Exception: At areas of agreed national data limits, where, if it is difficult to achieve a perfect join, an overlapping buffer zone of up to 5 metres may be used. For this situation, there must be no gaps in data between the adjoining datasets.]

Data producers should elaborate consistent S-101 ENC schemes carefully and try to avoid complex-situations.

Commented [JW46]: NIWC: This is only available via the S-100 10a encoding and will be "hidden" within the SENC. It is not part of the S-100 GFM and will not be available to portrayal or through the pick report.

Recommend this is provided as an attribute.

IHO Sec: Needs a proposal. To be discussed.

**Commented [JW47]:** NIWC: Recommend ECDIS support for multiple geometries is tested in S-164.

IHO Sec: No action here for this document? Needs to be discussed by the S-164 Sub-Group.

**Commented [JW48]:** NIWC: Requirement can't be applied to features associated with MultiPoint geometries (Sounding and DepthNoBottomFound).

IHO Sec: Do not think this is an issue as sounding groups are simply a method of "compressing" the data and have no relationship to the "real world". Suggest no action required.

Deleted: across the maximum display scale range

Commented [JW49]: IHO Sec: Refer to NIWC trackchanged version for full indication of suggested NIWC amendments to this Section. This requires full investigation and discussion by the S-101PT.

Refer also to GB submitted .ppt presentation outlining methodology behind suggested amendments to clauses 4.5 to 4.7

**Commented [JW50]:** NIWC: Suggests removing this paragraph.

IHO Sec: Justification? Is there any harm in keeping this?  ${\bf To}$  be discussed.

**Commented [JW51]:** Christian review 11/07/22: Further tests required to try and solve this issue in S-101.

**Deleted:** Datasets

 $\textbf{Deleted:}\ ;$  this includes both the  $\textbf{Data}\ \textbf{Coverage}$  features and the bounding box for the dataset

Commented [JW52]: NIWC: Suggests removing this bullet.

IHO Sec: Justification? Is there any harm in keeping this? **To be discussed.** 

**Commented [JW53]:** NIWC: Redundant. Recommend delete.

IHO Sec: Why is this redundant? Is there any harm in keeping this? To be discussed.

Deleted: The

Deleted: within a

Deleted: not

**Deleted:** , however **Data Coverage** features from different datasets may overlap if they have differing maximum

Deleted: scales

Formatted: Indent: Left: 0,5 cm, No bullets or numbering

Commented [CM54]: Further guidance to be elaborated, and probably put in S-11.

Commented [JW55]: GB: Third Bullet point

•Data Coverage features from different datasets may overlap if they have differing maximum display scales. Fourth Bullet point

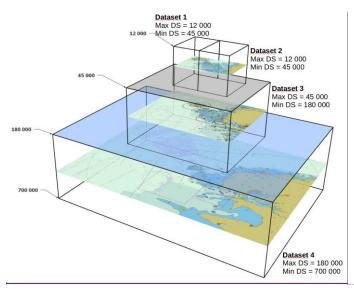


Figure 4-7 – Example of Datasets with single Data Coverage feature

- When a dataset has multiple Data Coverage features;
  - a. The minimum display scales must all be the same; and
  - b. The maximum display scales may be different,
- When a dataset has multiple Data Coverage features then the maximum display scale of the dataset must be equal to the largest maximum display scale of the Data Coverage features.

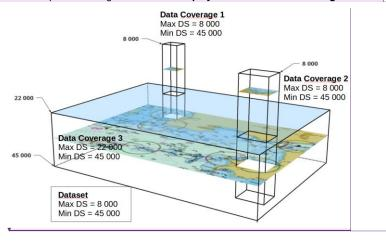


Figure 4-8 - Dataset with multiple Data Coverage features,

#### 4.5.4 Dataset size

Datasets must not exceed 10 MB.

Update datasets should not normally be larger than 50 kb and must not be larger than 200 kb.

Commented [JW56]: GB: Amend diagram 4.7 to show the largest scale at the bottom, in agreement Table 3-1 – ENC Minimum Display and Maximum Display Scales.

Dataset 1 & 2 MinDS 44,999
Dataset 3 MinDS 179,999
Dataset 4 MinDS 699,999

Otherwise, they overlap with corresponding MaxDS.

NIWC: Add optimum display scale.

IHO Sec: To be discussed.

Commented [JW57]: IHO Sec: 4th bullet removed as per

Deleted: <#>Datasets may overlap, however there must be no overlapping **Data Coverage** features of the same **maximum display scale**, except at the agreed adjoining national data limits, where, if it is difficult to achieve a perfect join, a 5 metre overlapping buffer zone may be used; and for this situation, there must be no gaps in data. ¶

Deleted: <#>

Deleted: then t

Deleted: for all Data Coverage features within the

Deleted: must all be the same; and

Commented [JW58]: NIWC: Reflects the fact that the dataset must be shown in its entirety

IHO Sec: This is predicated on the re-introduction of optimumDisplayScale. To be discussed.

Deleted: <#>The optimum display scalesfor multiple Data Coverage features within a dataset may be different. ¶

Commented [JW60]: NIWC: Recommends removing this bullet.

IHO Sec: Regardless of the outcome of optimumDisplayScale discussions, think there still should be s statement as to what the maximum display scale for the dataset should be. To be discussed.

Commented [JW61]: Christian review 11/07/22: See FC/issues/17

- •NIWC: Add optimum display scale (1:12k, 1:12k, and 1:22k)
- Remove dataset scale attributes
- All data coverage min/max scales should match (1:8k and 1:45k)

IHO Sec: To be discussed.

**Deleted:** <#>The maximum display scale is considered to

be the equivalent of the compilation scale of the data. ¶

Deleted: 7

**Deleted:** Coverage rules

Commented [JW62]: NIWC: These two requirements beg the question of why? It should be explained here. "In order to meet/minimize/limit/etc. . .

# 4.6 Display scale range

A scale range of a dataset is used to indicate a range of scales between which a producer considers the data is intended for use. (See clause 4.7 for how datasets are to be loaded and unloaded within a navigation system.) The smallest scale is defined by the **minimum display scale** and the largest scale by the **maximum display scale**. The suggested viewing scale is defined by the **optimum display scale**. These scales must be set at one of the scales specified in clause 3 (spatial resolution).

When the <u>mariner's selected</u> viewing scale <u>(MSVS)</u> is smaller than the value indicated by **minimum display scale**, features within the **Data Coverage** feature are not displayed, except where the SENC does not contain a dataset covering the area at a smaller scale, in which case the dataset will be displayed <u>as long as the MSVS is larger than twice the minimum display scale.</u> When the <u>MSVS is larger than twice</u> the value indicated by **maximum display scale**, the overscale indication, in the form of an overscale factor and pattern covering the area that is overscale, must be shown. When <u>at own ship's position</u> a dataset with a larger **maximum display scale** than the <u>MSVS is available</u> an indication is required and <u>must</u> be shown on the same screen as the chart display.

Table 4-2 - Display scale ranges - example

Data Coverage 1 + 2 (see Figure 4-8) minimum display scale: 45000; maximum display scale: 8000					
<u>MSVS</u>	<u>Display</u>				
Smaller than 90000, for example 180000	<u>no</u>				
90000 to 8000, for example 22000	<u>yes</u>				
Larger than 4000, for example 3500	yes, with overscale indication				
Data Coverage 3 (see Figure 4-8) minimum display scale: 45000; maximum display scale: 22000					
<u>MSVS</u>	<u>Display</u>				
Smaller than 90000, for example 180000	<u>no</u>				
90000 to 8000, for example 50000	<u>yes</u>				
Larger than 11000, for example 8000	yes, with overscale indication				

# 4.7 Dataset loading and display order

A new algorithm for dataset loading and unloading within a navigation system is prescribed in S-101 in order for the appropriate ENC to be viewed at the mariner's selected viewing scale. This will simplify the process for navigation systems, giving clear and concise rules on how and when data is loaded and unloaded. The concept of navigation purpose is restricted for use in presenting ENCs in a visual catalogue and must not be used for determining which dataset should be displayed.

<u>Details of the dataset loading and data display algorithms are available in Annex D</u> – <u>Dataset loading and data display algorithm.</u>

Note 1: The algorithms only address loading and display related to visualization within the system graphics window. The application may need to load other datasets to satisfy requirements related to alerts processing, such as MSC.232(82) A11.2.

Note 2: Light sectors. It should be possible, on request, for the mariner to be capable of identifying the colour of the sectors affecting the ship, even if the lights involved are off the display.

# 4.7.1 Dataset loading algorithm

The loading strategy consists of the following steps:

 Creation of the complete list (for example named LIST MDS) of Data Coverage features contained in the SENC and ordered by values of maximum display scale (smallest scales first) Commented [JW63]: IHO Sec: Refer to extensive comments from AU, DE, NIWC and GB in consolidated comments sheet. All these comments related to clause 4.6 need to be considered holistically as part of deliberations.

Commented [JW64]: GB: The first paragraph should be moved to Data Coverage Rules, because the Display Scale Range is fundamental to the Data Coverage Rules.

Move to 4.5.3 after bullet point in italics

Move to 4.5.3 after bullet point in italics

• The data boundary of the base dataset is defined by the extent of the **Data Coverage** features and must be contained within the bounding box.

•A scale range of a dataset is used to indicate a range of scales between which a producer considers the data is intended for use. (See clause 4.7 for how datasets are to be loaded and unloaded within a navigation system.) The smallest scale is defined by the minimum display scale and the largest scale by the maximum display scale. These scales must be set at one of the scales specified in clause 3 (spatial resolutions).

IHO Sec: Perhaps clause 4.6 should be a sub clause of 4.5? Then perhaps there could be some re-shuffling to better order the specification. **To be discussed.** 

Deleted: s

Deleted: system's

Commented [CM65]: See https://github.com/iho-ohi/S-101-Documentation-and-FC/issues/19

Deleted: at all smaller scales

Deleted: viewing scale

Commented [JW66]: NIWC: Doesn't match S-52 requirement – the pattern should only be shown on areas used to "fill-in" the display. The pattern should not be shown on areas the mariner intentionally overscales.

IHO Sec: Is this really the intent in S-52?

Deleted: is covered by

Deleted: mariner's selected viewing scale (

Deleted: )

**Deleted:** should

**Commented [JW67]:** Examples would be helpful to understand this part of the document better. Add proposed additional figure/table.

IHO Sec: Have added an edited version of the Table as a placeholder. **To be discussed**.

Commented [JW68]: NIWC recommended deletion.

**Deleted:** based on producer defined dataset display scales (minimum and maximum)

Commented [CM69]: In progress.

Commented [JW70]: NIWC: New paragraph added. Best scale dataset(s) should always be loaded for safety checking of the route plan and OS.

**Commented [JW71]:** NIWC: New paragraph added. S-52 ed 6.1.1 clause 3.3.1.2.

Commented [JW72]: NIWC: Remove or move 4.7.1 to Annex D. New alternate text for this clause proposed – refer to NIWC track-changed version.

IHO Sec: To be discussed.

and then by values of minimum display scale (largest scales first). This list is to be updated at each SENC change (new EN file).

- From LIST\_MDS, creation of the complete list (for example named LIST\_DC) of all Date Coverage features that intersect the system graphics window, with the same ordering rule.
- From LIST\_DC, creation of the list (for example named LIST\_DC\_S) of Data Coverage feature with a scale range compatible with the MSVS (maximum display scale > MSVS > minimum display scale).
- From LIST\_DC\_S, creation of the list of datasets that may participate in the display within the graphics window (for datasets with multiple Data Coverage features, the entire dataset must be selected even if only one **Data Coverage** feature intersects the graphics window).

## Dataset display order

- The graphics window will be gradually filled by the features from Data Coverage features LIST DC S
- In case of overlapping Data Coverage features (they must have different maximum displa scale values), the display order is from the smallest maximum display scale to the larger maximum display scale: that is, the Data Coverage area with largest maximum display scale will be displayed with the highest priority (Data Coverage features drawn "one on top of the other
- In case of adjacent Data Coverage features with the same maximum display scale, the feature will be drawn "side by side", that is according each feature object display priority.
- In case of a dataset with multiple Data Coverage features, as the features will not be split at the boundary between Data Coverage features, the data set will be drawn altogether.

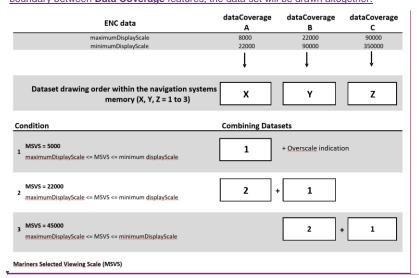


Figure 4-9 - Dataset loading and display rules

Commented [JW73]: DE: The following scenario is most obvious for areas where data sets with identical max ds may overlap (adjoining national data limits), but it also applies to all scenarios of data set overlap. The described method of creating a display order will prioritize data with a smaller min ds in the display order (covering data with larger min ds, because it is drawn later). Is that intended? Should not data with potentially more information/details (larger min ds) be displayed when possible (drawn later and therefore covering data with smaller min ds)?

Commented [JW74]: DE: How does this list (LIST\_DC\_S) account for MSVS that are outside of the originally intended display scale of a data coverage feature? In some cases those will need to be displayed for lack of other (more appropriate)

Is there a second list, that contains all entries from LIST\_DC minus the ones that formed LIST\_DC\_S, that match the conditions (for scale numbers) "MSVS < max ds <= 2\*MSVS" and "MSVS < min ds <= 2\*MSVS" for filling gaps in the display where no MSVS appropriate data sets are available?

Commented [JW75]: 7Cs: maximum display scale > MSVS

< minimum display scale Should be: maximum display scale > MSVS > minimum display

DE: If referring to the scale itself then it should be: max ds > MSVS > min ds. If it refers to the scale number, then it should be: max ds < MSVS < min ds. To avoid confusion maybe the wording could be amended to clarify which numbers are

Either "max ds > MSVS > min ds" or "max ds < MSVS < min

Clarification which numbers are referred to (scale or scale

Commented [TS76]: DE: If MSVS is considered for dataset display order the text should be changed as proposed. LIST\_DC -> LIST\_DC\_S

IHO Sec: Tend to agree, however to be confirmed.

Commented [TS77]: IHO Sec: Clause 4.5.3 states that where a dataset ha multiple DataCoverage features the minimumDisplayScale in each DataCoverage must be the same (assuming the Figure is associated with the bullet

immediately preceding?).

Amend minimumDisplayScale values for each data coverage at the top of the Figure to the same value (350000).

I find this Figure to be confusing. There needs to be a better relationship established between the Figures and the associated text in the clause (references to Figure numbers in the text); then the Figures rationalised. **To be discussed.** 

7Cs: Condition: maximumDisplayScale <= MSVS <= minimumDisplayScale.
In clause 4.6: Twice maxDS, twice min.DS.

IHO Sec: Agree. To be discussed.

7Cs: Minimum displayScale -> minimumDisplayScale

IHO Sec: Agree: To be applied.

**Deleted:** This clause defines the dataset loading and unloading algorithm for use within marine navigation systems. In order for systems to properly load and unload data as the mariner is zooming in and out using the mariner's selected viewing scale (MSVS) the following algorithm must be used.

Deleted: 8

Deleted: algorithm

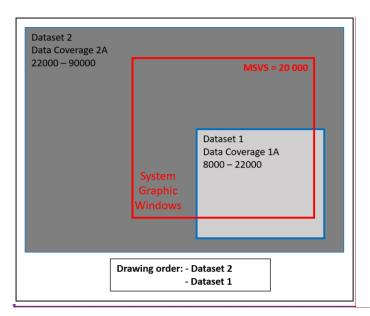


Figure 4-10 - Scenario 1: Simple Data Coverage display

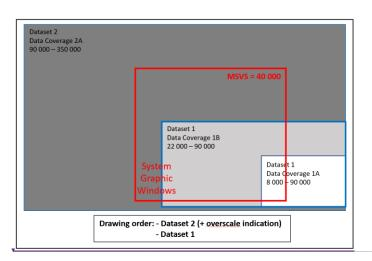


Figure 4-11 - Scenario 2: Display of overlapping datasets and multiple Data Coverages

Commented [TS78]: 7Cs: - Why X, Y, Z and 1, 2, 3? IHO Sec: Consider all Figures in this clause need review so as to establish a better relationship. **To be discussed.** Deleted: <#>1. Create selection List:¶ a. All **Data Coverage** areas within the graphics window within scale range (covered by the MSVS) are firstly ordered by maximum display scale and secondly by the largest percentage of coverage if Data Coverage areas have the same maximum display scale.¶
b. . All other smaller scale Data Coverage areas within the graphics window are firstly ordered by maximum display scale and secondly by the largest percentage of coverage if Data Coverage areas have the same maximum display scale.¶ c. The display order is from the smallest maximum display scale to the largest maximum display scale; that is, the Data Coverage area with largest maximum display scale will be displayed with the highest priority.¶
d. . If adjacent data coverages have the same maximum display scale they should be drawn so that all features of a given display priority from the adjacent data coverages are drawn prior to drawing features of the next display priority.¶

2. If the MSVS is larger than the maximum display scale of an area within the window, turn on overscale indication.¶
3. If the mariner selects an individual dataset to load it must be displayed at its **maximum display scale**; that is, MSVS is set to the **maximum display scale** of the selected dataset, and then the algorithm is used to fill the graphics window.¶ The example below works through four scenarios and uses four different types of Data Coverage with different maximu Deleted: 9 Formatted: Normal, Left, Space After: 6 pt Scenario 2 DataCoverage: A DataCoverage: B maximumDisplayScale: ximumDisplaySca 22,000 12.000 mDisplayScale: mDisplayScal 45,000 90,000 System Graphics Windov Mariner's Selected Viewing Scale = 90,000 The System graphics window – **Data Cover** area C has a better se area D

The mariners selected viewing scale (MSVS) is the user selected scale in

Deleted: 10
Deleted: two different
Formatted: Justified

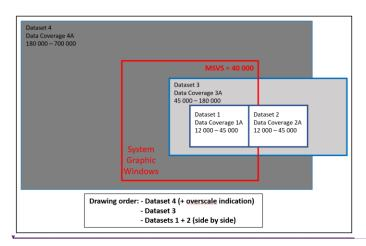


Figure 4-12 - Scenario 3: Display of overlapping and adjacent Data Coverages

# 4.8 Geometry

## 4.8.1 S-100 level 3a geometry

The underlying geometry of an ENC is constrained to level 3a which supports 0, 1 and 2 dimensional features (points, curves and surfaces) as defined by S-100 Part 7 – Spatial Schema.

Level 3a is described by the following constraints:

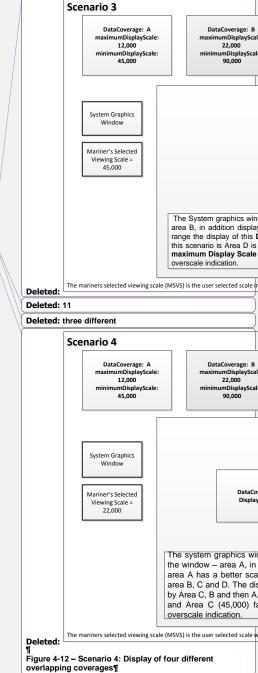
- Each curve must reference a start and end point (they may be the same).
- Curves must not self intersect. See Figure 4-13.
- Areas are represented by a closed loop of curves beginning and ending at a common point.
- In the case of areas with holes, all internal boundaries must be completely contained within the
  external boundary and the internal boundaries must not intersect each other or the external
  boundary. Internal boundaries may touch other internal boundaries or the external boundary
  tangentially (that is at one point) as shown in Figure 4-14.
- The outer boundary of a surface must be in a clockwise direction (surface to the right of the curve) and the curve orientation positive. The inner boundary of a surface must be in a counter-clockwise direction (surface to the right of the curve) and the curve orientation negative. See Figure 4-15.

S-101 further constrains Level 3a with the following:

- Coincident linear geometry must be avoided when there is a dependency between features.
- The interpolation of GM\_CurveSegment must be loxodromic
- Linear geometry is defined by curves which are made of curve segments. Each curve segment
  contains the geographic coordinates as control points and defines an interpolation method
  between them. The distance between two consecutive control points must not be less than 0.3
  mm at the maximum display scale of the data.

The following exception applies to S-101:

 The use of coordinates is restricted to two dimensions, except in the case of features encoded using GM\_Point (point) and GM\_Multipoint (pointSet) which may have three dimensional coordinates.



22

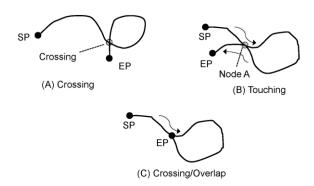


Figure <u>4-</u>13 – Self intersect example

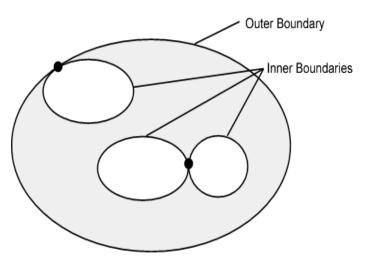


Figure 4-14 – Area Holes

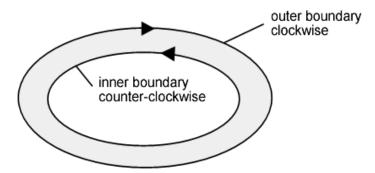


Figure 4-15 - Boundary direction

# 4.8.2 Masking

In certain circumstances, the symbolisation of a curve may need to be suppressed. This is done using the Masked Spatial Type [MASK] field of the Feature Type record. The Mask Update Instruction [MUIN] must be set to {1} and Referenced Record Name [RRNM] and Referenced Record dentifier [RRID] fields must be populated with the values of the referenced spatial record. The Mask Indicator [MIND] subfield must be set to either {1} or {2} (see Annex B – clause B\_5.1.33).

Figure 4-16 is an example without masking and Figure 4-17 is an example of a masked edge betweeh River and Depth Area features, where the seaward edge of the River should be masked. In this example MIND is set to {2} – suppress portrayal.

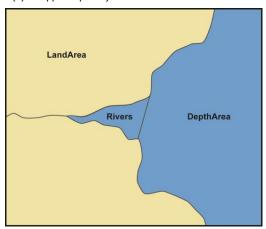


Figure 4-16 – Example without masking

Deleted: name

Deleted: identifier

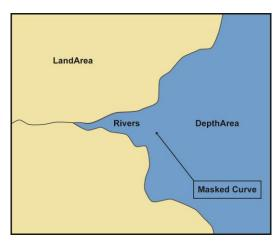


Figure 4-17 - Example with masking

#### Coordinate Reference Systems (CRS) 5

#### 5.1 Introduction

An ENC dataset must define at least one compound CRS, which must be composed of one geodetic CRS and one vertical CRS. All compound CRSs within the same dataset must use the same geodetic CRS.

#### 5.2 **Horizontal Coordinate Reference System**

For ENC the horizontal CRS must be EPSG:4326 (WGS84). The full reference to EPSG:4326 can be found at www.epsg-registry.org.

Horizontal Coordinate Reference System: EPSG:4326 (WGS84)

Projection: None

Temporal reference system: Gregorian calendar

Coordinate Reference System registry: **EPSG Geodetic Parameter Registry** 

Date type (according to ISO 19115): 002- publication

Responsible party: International Organisation of Oil and Gas Producers

(IOGP)

URL: http://www.iogp.org

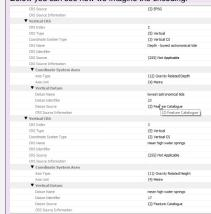
#### 5.3 Vertical CRS for Soundings

For ENC the vertical CRS must be in metres. Depths are represented by positive values, while negative values indicate intertidal (drying) soundings.

Although all coordinates in a dataset must refer to the same geodetic CRS, different Vertical Datums can be used for the depth component of a coordinate tuple. Therefore the vertical CRS can be repeated. For each vertical CRS a unique identifier is defined. Those identifiers will be used to indicate which Vertical CRS is used.

The encoding for the Coordinate Reference System record fields can be found at Annex B, clauses B-5.1.9 to B-5.1.12; and is demonstrated with the following examples. The example at Table 5-1 specifies a compound CRS. The first component is a 2D Geographic CRS (WGS84). The second component is

**Commented [JW79]:** Lloyds Register: In S-57 there were both a sounding datum and a vertical datum. When reading clause 5 it only refers to Vertical CRS for Soundings. Why is there no reference to Vertical CRS for Heights? Why does not S-101 dataset imply the encoding to the Vertical CRS for heights? It would be logical to have them both in one place. We know we have this value in meta data .xml file, however, it will be logical to have description of all CRS in one place. Below you can see how we imagine the encoding:



Add a clause 5.4 Vertical Datum for heights.
Describe the encoding of CRSH, CSAX and VDAT fields with corresponding sub-fields:
CRSH-CRST =5: Vertical
CRSH-CSTY =3: Vertical
CSAX-AXTY =11: Gravity Related Height
VDAT-DT

Commented [JW80]: 7Cs.

# Deleted

Commented [JW81]: NIWC: This should probably be a subection under a more general section applying to all vertical CRS's (soundings and heights).

IHO Sec: To be discussed in relation to the comment from Lloyds Register.

Commented [JW82]: NIWC: This requirement should apply to all vertical CRS, but is in a section specific to soundings

IHO Sec: Agree. This tends to support the above comment that there should be a holistic clause addressing all CRS

(sounding and vertical). To be discussed.

Commented [JW83]: NIWC: Technically, this depends on the value of AXTY in the CSAX component. There should be a requirement that AXTY corresponding to Vertical CRS's for soundings must be 12 (gravity related depth – positive down), while AXTY corresponding to Vertical CRS's not for soundings must be 11 (gravity related height - positive up).

Deleted: of

**Commented [JW84]:** DE: Add reference to where the general encoding of CRS is presented. -> B-5.1.9 - B-5.1.12.

IHO Sec: Agree. Draft changes included for discussion.

Deleted: will be

a Vertical CRS for depth using the Vertical Datum: Lowest Astronomical Tide.

Table <u>5-1</u> – Compound CRS (WGS84 and Lowest Astronomical Tide)

Field	Subfield	Value	Description	
CSID			Coordinate Reference System Record Identifier	
	RCNM	15	Record Name (15 = Coordinate Reference System Identifier)	
	RCID	1	Record Identification Number	
	NCRC	2	Number of CRS Components	
CRSH			Coordinate Reference System Header	
	CRIX	1	CRS Index	
	CRST	1	CRS Type (1 = 2D Geographic)	
	CSTY	1	Coordinate System Type (1 = Ellipsoidal CS)	
	CRNM	WGS84	CRS Name	
	CRSI	4326	CRS Identifier	
	CRSS	2	CRS Source (2 = EPSG)	
	SCRI		CRS Source Information (omitted)	
CRSH			Coordinate Reference System Header	
	CRIX	2	CRS Index	
	CRST	5	CRS Type (5 = Vertical)	
	CSTY	3	Coordinate System Type (3 = Vertical)	
	CRNM	Depth - lowest astronomical tide	CRS Name	
	CRSI		CRS Identifier (omitted)	
	CRSS	255	CRS Source (255 = Not Applicable)	
	SCRI		CRS Source Information (omitted)	
CSAX			Coordinate System Axes	
	AXTY	12	Axis Type (12 = Gravity Related Depth)	
	AXUM	4	Axis Unit of Measure (4 = Metres)	
VDAT			Vertical Datum	
	DTNM	lowest astronomical tide	Datum Name	
	DTID	23	Datum Identifier (23 = Lowest Astronomical Tide)	
	DTSR	2	Datum Source (2 = Feature Catalogue)	
· <u></u>	SCRI		Datum Source Information (omitted)	

Deleted: 3

Commented [JW85]: 7Cs

Deleted:

Commented [JW86]: NIWC: This is ok for soundings, but heights should use 11.

IHO Sec: **Agree.** To be discussed with previous NIWC comment.

The example at Table <u>5-2</u> is similar to the above except that its second component is encoded with the Vertical Datum: Mean Sea Level.

Table <u>5-2</u> – Compound CRS (WGS84 and Mean Sea Level)

Field	Subfield	Value	Description		
CSID			Coordinate Reference System Record Identifier		
	RCNM	15	Record Name (15 = Coordinate Reference System Identifier)		
	RCID	1	Record Identification Number		
	NCRC	2	Number of CRS Components		

Deleted: 4

CRSH			Coordinate Reference System Header	
	CRIX	1	CRS Index	
	CRST 1		CRS Type (1 = 2D Geographic)	
	CSTY	1	Coordinate System Type (1 = Ellipsoidal CS)	
	CRNM	WGS84	CRS Name	
	CRSI	4326	CRS Identifier	
	CRSS	2	CRS Source (2 = EPSG)	
	SCRI		CRS Source Information (omitted)	
CRSH			Coordinate Reference System Header	
	CRIX	2	CRS Index	
	CRST	5	CRS Type (5 = Vertical)	
	CSTY	3	Coordinate System Type (3 = Vertical)	
	CRNM	Depth - mean sea level	CRS Name	
	CRSI		CRS Identifier (omitted)	
	CRSS	255	CRS Source (255 = Not Applicable)	
	SCRI		CRS Source Information (omitted)	
CSAX			Coordinate System Axes	
	AXTY	12	Axis Type (12 = Gravity Related Depth)	
	AXUM	4	Axis Unit of Measure (4 = Metres)	
VDAT			Vertical Datum	
	DTNM	mean sea level	Datum Name	
	DTID	3	Datum Identifier (3 = Mean Sea Level)	
	DTSR	2	Datum Source (2 = Feature Catalogue)	
	SCRI		Datum Source Information (omitted)	

Commented [JW87]: NIWC: This is ok for soundings, but heights should use 11.

IHO Sec: Agree. To be discussed with previous NIWC

# 6 Data Quality

# 6.1 Introduction

Data quality allows users and user systems to assess fitness for use of the provided data. Data quality measures and the associated evaluation are reported as metadata of a data product. This metadata improves interoperability with other data products and provides <a href="scope for">scope for</a> usage by user groups that the data product was not originally intended for. The secondary users can make assessments of the data product usefulness in their application based on the reported data quality measures.

For S-101 the following data quality elements have been included:

- Conformance to this Product Specification;
- Intended purpose of the data product;
- Completeness of the data product in terms of coverage;
- Logical consistency;
- Depth uncertainty and accuracy;
- Positional uncertainty and accuracy;
- Thematic accuracy;
- Temporal quality;
- Aggregation measures;

- Validation checks or conformance checks including:
  - · General tests for dataset integrity; and
  - · Specific tests for compliance against the S-101 data model.

For S-101 data quality is divided into two parts – data compliance, usability and integrity against all requirements of S-101; and bathymetric data quality.

## 6.1.1 Data compliance and usability

All S-101 datasets must be validated against the above data quality elements using conformance checks that are located in Annex C – *ENC Validation Checks*. As a minimum requirement, all datasets must conform to all checks that are categorized as "Critical" in Annex C.

S-101 datasets must conform to all mandatory elements of Annex A – Data Classification and Encoding Guide, where the word 'must' is used.

In addition to the above, dataset usability must be assessed against:

- Intended user requirements in regard to coverage, scale and specific content requirements as defined by the Producing Agency and key stakeholders;
- Conformance to established maintenance processes (see Section 8); and
- Overall compliance with the S-101 Product Specification, including context-specific evaluation of individual encoding instances for requirement of conformance to checks classified as "Error" and "Warning" in Annex C – ENC Validation Checks.

For dataset integrity requirements, see clause 11.6.

# 7 Data Capture and Classification

The S-101 ENC Data Classification and Encoding Guide (DCEG) describes how data describing the real world should be captured using the types defined in the S-101 Feature Catalogue. This Guide is located at Annex A.

# 8 Maintenance

# 8.1 Introduction

This clause describes the requirement to adequately maintain datasets; use of newly acquired source data; maintenance requirements within the overall production process; and how Feature and Portrayal Catalogues are to be managed within an S-100 based marine navigation system.

# 8.2 Maintenance and update frequency

Datasets must be maintained as needed; and the overall production process must include mechanisms for ENC updating designed to meet the needs of the mariner regarding safety of navigation.

# 8.3 Data source

Data Producers must use all available and applicable sources, as evaluated against a robust data assessment process, to maintain and update ENC datasets as required.

# 8.4 Production process

Data Producers should follow their established production processes for maintaining and updating datasets. Data must be maintained against S-101 Annex A – Data Classification and Encoding Guide, checked against S-101 Annex C – ENC Validation Checks, and encapsulated in ISO/IEC 8211.

Deleted: Source

Deleted: Process

Only maintained datasets that conform to the mandatory requirements outlined in S-101 will be considered to be an ENC satisfying the SOLAS chart carriage requirements for use in an ECDIS.

# 8.5 Feature and Portrayal Catalogue management

For each new version of the S-101 Product Specification a new Feature and Portrayal Catalogue will be released. The end user system must be able to manage datasets and their corresponding Catalogues that are created using different versions of the S-101 Product Specification.

# 9 Portrayal

## 9.1 Introduction

S-101 portrayal is intended to contribute to the safe operation of an S-100 based marine navigation system by:

- Ensuring base and supplementary levels of display for ENC data; standards of symbols, colours
  and their standardized assignment to features; scale limitations of data presentation; and
  appropriate compatibility with paper chart symbols as standardized in the Chart Specifications of
  the IHO (IHO Publication S-4);
- · Ensuring the display is clear and unambiguous;
- Establishing an accepted pattern for presentation that becomes familiar to mariners and so can be recognized instantly without confusion; and
- Utilizing the S-100 portrayal model to ensure interoperability.

S-101 portrayal is covered by the portrayal model as defined in S-100. This model reflects how the Portrayal Catalogue is defined for use in marine navigation systems. The Portrayal Catalogue defines symbology and the portrayal rules for each feature/attribute combination contained in the Feature Catalogue.

S-101 uses the portrayal process defined in S-100 Part 9A.

# 9.2 Portrayal Catalogue

Citation information for the Portrayal Catalogue is provided in Table 9-1 below.

Table 9-1 - S-101 Portrayal Catalogue

No.	ISO class or attribute	Туре	Value
	CI_Citation	Class	
1	title	CharacterString	S-101 Portrayal Catalogue
2	date	CI_Date (class)	
2.1	date	DateTime	<u>2022-xx-xxT00</u> :00:00
2.2	dateType	CI_DateTypeCode (ISO codelist)	publication
3	edition	CharacterString	1_1.0
4	editionDate	DateTime	<u>2022-xx-xxT00</u> :00:00
5	citedResponsibleParty	CI_Responsibility (class)	
5.1	role	CI_RoleCode (ISO codelist)	publisher
5.2	party	CI_Organisation (class)	
5.2.1	name	CharacterString	International Hydrographic Organization

**Commented [JW88]:** DE: Has a decision been made of how many different versions will be supported at once?

IHO Sec: Not sure about this one. Is there something about this in S-98?

NIWC: Does this information add value? Recommend delete. If retained, it could use more detail – new versions of the FC and/or PC may be released independent of changes to the PS – for example, in the case of corrections.

IHO Sec: To be discussed.

Deleted: 5

Deleted: 2018
Deleted: 12

Formatted: Font color: Red

Deleted: 31T00

Formatted: Font color: Red
Deleted: 0

Deleted: 2018

Deleted: 12

Deleted: 31T00

Formatted: Font color: Red

Formatted: Font color: Red

S-101 Xxxx 2022 Edition 1.1.0

6	otherCitationDetails	CharacterString	(Replace with website navigation instructions, etc ISO 19115-1 defines this attribute as "other information required to complete the citation that is not recorded elsewhere.")
7	onlineResource	CI_OnlineResource (class)	
7.1	linkage	CharacterString (URL)	https://registry.iho.int/
7.2	name	CharacterString	S-101 Portrayal Catalogue
7.3	description	CharacterString	XML Portrayal Catalogue accompanied by related files for symbols, colour profiles, rules, etc

The Portrayal Catalogue contains the mechanisms for the system to portray information found in S-101 ENCs. The S-101 Portrayal Catalogue contains the following types of mechanisms and structures:

- · Set of portrayal rules;
- Set of pixmaps, symbols, complex line styles, area fills, fonts and colour profiles.

The Portrayal Catalogue model is defined in S-100 Part 9. clause 9-13

The S-101 Portrayal Catalogue is available in an XML document which conforms to the S-100 XML-Portrayal Catalogue Schema. The structure for the Portrayal Catalogue is described in S-100 Part 9, clause 9-13.2.

# 10 Data Product Format (Encoding)

## 10.1 Introduction

This clause specifies the encoding for S-101 datasets. See Annex B for a complete description of the data records, fields and subfields defined in the encoding.

Format Name: ISO/IEC 8211

Character Set: ISO 10646 Base Multilingual Plane

Specification: S-100 profile of ISO/IEC 8211 (S-100 Part 10A)

# 10.1.1 Encoding of latitude and longitude

Coordinates are stored as integers. Latitude and longitude are converted to integers using a multiplication factor held in the Dataset Structure Information field under [CMFX] and [CMFY] (see Annex B – clause B\_5.1.2).

These coordinate multiplication factors must be set to {10000000} (10<sup>7</sup>) for all datasets.

EXAMPLE: A longitude = 42.0000 is converted into X = longitude \* CMFX = 42.0000 \* 10000000 =

420000000.

# 10.1.2 Encoding of depths as coordinates

Depths are converted from decimal metres to integers by means of the [CMFZ] (see Annex B – clause B-5.1.2). This Product Specification limits the resolution to <u>one</u> decimal place, and therefore the [CMFZ] must be set to {10}.

EXAMPLE: A depth = 4.2 is converted in  $Z = depth*CMFZ = 4.2*10_{v} = 42$ 

Note: This does not apply to depth encoded as attributes.

# 10.1.3 Numeric attribute encoding

Floating point and integer attribute values must not contain leading zeros. Floating point attribute values must not contain non-significant trailing zeros.

# 10.1.4 Text attribute values

Character strings must be encoded using the character set defined in ISO 10646-1, in Unicode Transformation Format-8 (UTF-8).

**Deleted:** will be **Formatted:** Space After: 6 pt

Commented [JW89]: NIWC: Delete – this is out of date wrt S-100, and we just said it's defined in S-100.

IHO Sec: **Agree.** Have amended the clause to include more specific references in S-100 Part 9 – for consideration.

**Deleted:** and is structured as follows:¶
Root ---- (contains the catalogue named "portrayal\_catalogue.xml")¶

|-- Pixmaps (contains XML files describing pixmaps)

|"-- ColorProfiles (contains XML files with colour profiles and CSS2 style sheets)¶

|¶ |-- Symbols (contains SVG files with symbols)¶

|¶ |-- LineStyles (contains XML files with line styles)¶ |--

|-- AreaFills (contains XML files area fills)||
|-- Fonts (contains TrueType font files)||

|¶ |-- Rules (contains files with rules which map features to

drawing instructions)

Deleted: format

- · · · · · ·

Deleted: encoding

Commented [JW90]: Holger review 24/06/22

Deleted: two

Deleted: 0

Deleted: 0

Commented [JW91]: Holger review 24/06/22

Commented [TS92]: Refer Paper S-101PT8-22 and Action

Lloyds Register: The values of the DSSI-CMFZ sub-field in prod Spec and in DCEG the clauses 11.3.1 and 11.8.1 must match. Now Spec indicates value {10} but the latest version DCEG uses value 100.

Set identical value for both documents.

IHO Sec: Refer to above referenced Paper and Action. DCEG value amended to  $\{10\}$ .

# Unknown attribute values

In a Base dataset, when an attribute code is present, but the attribute value is missing, it means that the producer wishes to indicate that this attribute value is unknown.

In an Update dataset, when an attribute code is present, but the attribute value is missing it means:

- that the value of this attribute is to be replaced by an empty (null) value if it was present in the original dataset; or
- that an empty (null) value is to be inserted if the attribute was not present in the original dataset.

# **Data Product Delivery**

#### Introduction 11.1

This clause specifies the encoding and delivery mechanisms for an S-101 ENC. Data which conforms to this Product Specification must be delivered by means of an Exchange Set.

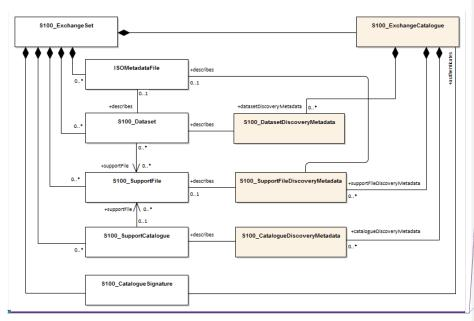


Figure 11-1 - Exchange Set Structure

# 11.2 Exchange Set

S-101 datasets are grouped into Exchange Sets. Each Exchange Set consists of one or more ENC datasets with an associated XML metadata file and a single Exchange Catalogue XML file containing metadata. It may also include one or more support files. The S-101 Exchange Set structure is the same as that described in S-100 and depicted in Figure 11-1 above.

Units of Delivery: Exchange Set Transfer Size: Unlimited

Medium Name: Digital data delivery Deleted:

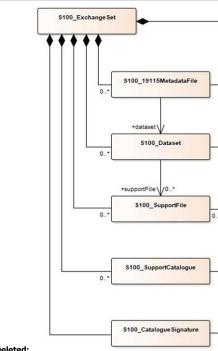
Deleted: and an Update

Deleted: dataset

Commented [JW93]: Raphael 29/06/22: Add a sentence about what it means in the context of S-101.

Refer to it and/or at least some of its components in clause 11.2, again in the context of S-101.

JW: Need help with the sentences and references suggested by Raphael above.



Deleted:

Formatted: Font: 9 pt, Italic

Commented [TS94]: This clause needs a complete review in regard to how S-100 Exchange Sets in general are to be structured. For example Exchange Sets containing data sets from more than one S-100 based PS?

Commented [JW95]: PRIMAR: Following up from the comment above related to the associated XML Metadata file: Should this file have a defined naming convention? If yes – refer to S-100 5.0.0 Part 10c-12 for HDF5 encoding where the naming convention for associated Metadata files

are: MD\_<data file base name>.XML

IHO Sec: To be discussed.

Commented [JW96]: PRIMAR: Does this mean that an associated XML metadata file must be created for all dataset files?

If yes - It should be added to 11.2.1 as a mandatory element for clarification.

### Other Delivery Information:

Each dataset must be contained in a physically separate, uniquely identified file on the transfer medium.

Each Exchange Set has a single Exchange Catalogue which contains the discovery metadata for each dataset and references to any support files.

Support files are supplementary information which are linked to the features by the complex attribute **information**, sub-attribute **file reference**; and by the simple attribute **pictorial representation**.

An Exchange Set is encapsulated into a form suitable for transmission by a mapping called an encoding. An encoding translates each of the elements of the Exchange Set into a logical form suitable for writing to media and for transmission online. An encoding may also define other elements in addition to the Exchange Set contents (this is media identification, data extents etc...) and also may define commercial constructs such as encryption and compression methods.

If the data is transformed in S-101 it must not be changed.

This Product Specification defines the encoding which must be used as a default for transmission of data between parties.

The encoding encapsulates Exchange Set elements as follows:

#### 11.2.1 Mandatory elements

- ENC datasets ISO/IEC 8211 encoding of features/attributes and their associated geometry and metadata.
- Exchange Catalogue the XML encoded representation of Exchange Set Catalogue features [discovery metadata].

#### 11.2.2 Optional elements

- Supplementary files These are contained within the Exchange Set as files; and the mapping from
  the name included within the dataset and the physical location on the media is defined within the
  Exchange Catalogue.
- S-101 Feature Catalogue If it is necessary to deliver the latest Feature Catalogue to the end user it may be done using the S-101 Exchange Set mechanism for datasets.
- S-101 Portrayal Catalogue If it is necessary to deliver the latest Portrayal Catalogue to the end
  user it may be done using the S-101 Exchange Set mechanism for datasets.

### 11.3 Dataset

### 11.3.1 Datasets

Four types of dataset files may be produced and contained within an Exchange Set:

- New dataset and New Edition of a dataset (Base dataset): Including new information which has
  not been previously distributed by updates. Each New Edition of a dataset must have the same
  name as the dataset that it replaces. A New Edition can also be ENC data that has previously
  been produced for this area and at the same maximum display scale. The encoding structure is
  located in Annex B clause B\_5.
- Update: Changing some information in an existing dataset. <u>Each Update dataset file must have the same name as the original base cell file, with an extension number greater than or equal to 001. They must only cover the same geographical area as the base cell file to which they apply The encoding structure for an Update is located in Annex B clause B\_6.
  </u>
- Re-issue of a dataset: Including all the updates applied to the original dataset up to the date of
  the reissue. A Re-issue is intended to avoid unnecessary loading of the Base cell and all
  applicable updates individually for new users of the dataset, therefore does not contain any new
  information additional to that previously issued by updates, and can be issued at any time. The
  encoding structure is located in Annex B clause B<sub>-</sub>5.
- Cancellation: The dataset is cancelled and is deleted from the system. The encoding structure for a Cancellation file is located in Annex B clause B-7.

**Commented [JW97]:** NIWC: Delete – delivery of files on physical media is not required.

IHO Sec: Does this specifically infer physical media? Am not sure. To be discussed.

**Commented [TR98]:** Propose simplify by referring to S-100 Part 17 directly and not repeating these rules here.

about name and geographic area consistency base dataset and its updates are missing. The S-57 prod Spec contains the following sentence: "Update cell files have the same name as the original base cell file, with an extension number greater than or equal to 001. They cover the same geographical area as the base cell file to which they apply". Will S-101 exchange set support update dataset with different names? Can they extend Data Coverage area of Base cell?

Add the following sentences to the end of clause: Update dataset files have the same name as the Base dataset file, with an extension number greater than or equal to 001. They are covered by the geographical area of the Base dataset

Commented [JW99]: Lloyds Register: The information

IHO Sec: Original comment was to insert this new guidance at clause 11.3.2. Have chosen to add here to be consistent with guidance for New Edition above. **To be discussed.** 

Deleted:

Edition 1.1.0

to which they apply.

#### 11.3.2 Dataset file naming

#### 101CCCCØØØØØØØØØØØ.EEE

The file name forms a unique S-101 identifier where:

- 101 the first 3 characters identify the dataset as an S-101 dataset (mandatory).
- CCCC the fourth to seventh characters identify the Producer Code of the issuing agency (mandatory for S-101). Where the Producer Code is derived from a 2 or 3 character format (for instance when converting S-57 ENCs), the missing characters of the Producer Code must be populated with zeros ("00" or "0" respectively) for the sixth and seventh characters of the dataset file name, as required.
- ØØØØØØØØØØ the eighth to the maximum seventeenth characters are optional and may be used in any way by the producer to provide the unique file name. The following characters are allowed in the dataset name: A to Z (upper case characters only), 0 to 9 and the special character \_ (underscore). It is not required to use all the available characters, however at least one character must be used.
- .EEE new datasets and New Editions use 000, updates start at 001 and increment until a limit
  of 999 (mandatory). Re-issues use the same number as the last Update applied to the dataset.
  Cancellations use the next sequential number from the previous Update applied to the dataset.

### 11.3.3 New Editions, re-issues, updates and cancellations

This section defines the sequencing of S-101 datasets for New Editions, updates and re-issues. In order to ensure that feature type updates are incorporated into an end user system in the correct sequence without any omission, a number of parameters encoded in the data are used in the following way:

	nun	

When a dataset is initially created (Base dataset), the Edition number 1 is assigned to it. The Edition number is increased by 1 at each New Edition.

#### Update number

Update number 0 is assigned to a new dataset and a New Edition. The first update dataset file associated with this new dataset must have update number 1. The update number must be increased by one for each subsequent update, until a New Edition is released.

A re-issue of a dataset must have the update number of the last update applied to the dataset, and use the same Edition number.

### Update comment

Comment for describing the change introduced by an update.

### Issue date

Date up to which the Data Producer has incorporated all applicable changes. The issue date must be greater than the previous issue date of the dataset.

In order to cancel a dataset, an update dataset file is created for which the Edition number must be set to 0. This method is only used to cancel a Base dataset file. Where a dataset is cancelled and its name is reused at a later date, the issue date must be greater than the issue date of the cancelled dataset. When the dataset is cancelled it must be removed from the system.

An Exchange Set may contain Base dataset files and update dataset files for the same datasets. Under these circumstances the update dataset files must follow on in the correct sequential order from the last update applied to the Base dataset file.

### 11.4 Support files

Dataset support files offer supplementary information that can be included in an ENC Exchange Set.

- Text files must contain only general text as defined by this standard (text consisting only of
  printable characters and without HTML, XML, or other markup). Extensible mark-up language
  (XML) supports UTF-8 character encoding (TXT), (XML), (HTM).
- Picture files must be in TIFF (6.0 specification) (TIFF)

Table 11-1 - Support file extensions

File Types	Extensions	Comment
Text	TXT	

Commented [JW100]: AU: The use of 4 characters (CCCC) to express the country code of a producer country, when it is currently defined in S-62 as a two-character combination, does not make a lot of sense.

It is true that ISO has a three-letter code to uniquely identify countries (and many members use it to number their paper products) but the IHO did never recommend their use in the charting specs.

Consider interpreting S-100 guidance on the use of a country code (characters YYYY in S-100) as any number of characters as registered in the IHO Registry.

Therefore, as the IHO Registry has 2-letter country/private

Therefore, as the IHO Registry has 2-letter country/private organisations codes, S-101 datasets would have 2 characters allocated for this purpose, not four (CC instead of CCCC). For example:

For example: 101AU\_P\_SYD01 101AU00\_P\_SYD01

instead of

Another (controversial we think) option is to establish, from scratch, a new dedicated list of country codes for S-100 products and allow countries and organisations to register a code using 2-4 characters. Once created, any S-100 related file name, etc. that requires a country code populated, must use one from that list and there should not be any additional requirement to encode 'extra' zeros to get to 4 characters.

IHO Sec: It has been determined that the list of 2-character codes that can be assigned will not satisfy future requirements. Suggest retain as is.

**Commented [TS101]:** Needs to be discussed (S-100WG) as what is described here may not necessarily be the way that this should work. May need to be a look-up table generated from the GI Registry?

#### Deleted:

Commented [JW102]: PRIMAR: Dataset file naming is expressed with numbers and upper case letters: 101CCCCØØØØØØØØØØØØØ.EEE

Does this mean that only upper case letters are allowed in the dataset filename?

If yes – add following sentence to 3<sup>rd</sup> bullet: Characters must be upper case.

If no: - add following sentence to 3<sup>rd</sup> bullet: Characters may be

lower or upper case.

IHO Sec: Have chosen to go with upper case only, and have

simply added some bracketed text to resolve this comment.

To be confirmed.

Commented [JW103]: Lloyds Register: If the use of characters eight through seventeen is optional, does this mean that these characters may not exist at all? For example: Is the

dataset name 101GB00.000 valid?

Commented [JW104]: PRIMAR: 11.3.3 describes a number of parameters encoded in the data and how they are used. The parameter "Update comment" indicates the possibility to

The parameter "Update comment" indicates the possibility to encode a description of the change introduced by the update

Commented [JW105]: DE: message = method?

Deleted: message

Deleted: (

Commented [JW106]: AU: Unnecessary use of brackets.
Remove brackets from last sentence of the first bullet point:
(Extensible mark-up language (XML) supports UTF-8 character
encoding.)

Deleted: )

Deleted:

Deleted:

	НТМ	HTML files must only include inline or embedded Cascadir Style Sheet (CSS) information and must not contain embedded Javascript or other dynamic content, for example DHTML, Flas etc.	
	XML	XML documents must only be included in accordance with guidance provided within the Data Classification and Encoding Guide (S-101 Annex A). This may include a Schema for the validation of XML documents.	
Picture	TIF	Baseline TIFF 6.0.	

#### Support file Naming

All support files must have unique universal file identifiers. The file identifier of support information should not be used to describe the physical content of the file. The support file metadata that accompanies the file will inform the user of the name and purpose of the file (that is new, replacement and deletion).

In this encoding the support files are named according to the specifications given below:

#### 101CCCCØØØØØØØØØØØ.EEE

The main part forms an identifier where:

- 101 the first 3 characters identify the support file as applicable to an S-101 dataset (mandatory).
- CCCC the fourth to seventh characters identify the Producer Code of the issuing agency (mandatory). Where the Producer Code is derived from a 2 or 3 character format (for instance when converting S-57 ENCs), the missing characters of the Producer Code must be populated with zeros ("00" or "0" respectively) for the sixth and seventh characters of the support file name, as required
- $\emptyset\emptyset\emptyset\emptyset\emptyset\emptyset\emptyset\emptyset\emptyset\emptyset\emptyset$  the eighth to the maximum seventeenth characters are optional and can be used in any way by the Producer to provide the unique support file name. The following characters are allowed in the support file name: A to Z (upper case characters only), 0 to 9 and the special character \_ (underscore). It is not required to use all the available characters, however at least one character must be used.
- .EEE support file extension. (TXT, HTM, XML or TIF).

## Support file management

When a support file is created or a subsequent version is issued it must carry its own issue date and be supported with a digital signature which authenticates it against the Producer's public key included in the Exchange Set metadata.

The type of support file is indicated in the "purpose" field of the discovery metadata. Three types: new, replacement and deletion are defined. Support files carrying the "deletion" flag must be removed from the system. When a feature pointing to a text, picture or application file is deleted or updated so that it no longer references the file, the system software must check to see whether any other feature references the same file, before that file is deleted.

Each support file required must be included only once in the Exchange Set.

Support files must be stored in a separate folder within the Exchange Set, refer to Figure 12-3 - S-10

Re-use of a support file name after a deletion period is possible only if the support file edition number is higher than the previous edition number before deletion.

Only the latest edition of a support file can be used. As soon as a New Edition is created and installed, the older version is retired and can no longer be used by any feature.

If a support file is associated with multiple features in one or several datasets, a New Edition of the file will immediately be used by all associated features.

If a New Edition of a support file contains changes not applicable to all previous associated features, a completely new file must be created instead. This is to maintain the support file information in the associated features not effected by the last changes. The associations to the old file must then be

Deleted: File

Commented [JW107]: AU: The use of 4 characters (CCCC) to express the country code of a producer country, when it is currently defined in S-62 as a two-character combination, does not make a lot of sense

It is true that ISO has a three-letter code to uniquely identify countries (and many members use it to number their paper products) but the IHO did never recommend their use in the charting specs.

Consider interpreting S-100 guidance on the use of a country

code (characters YYYY in S-100) as any number of characters as registered in the IHO Registry.

Therefore, as the IHO Registry has 2-letter country/private organisations codes, S-101 datasets would have 2 characters allocated for this purpose, not four (CC instead of CCCC).

For example: 101AU\_P\_SYD01 101AU00\_P\_SYD01

Another (controversial we think) option is to establish from scratch, a new dedicated list of country codes for S-100 products and allow countries and organisations to register a code using 2-4 characters. Once created, any S-100 related file name, etc. that requires a country code populated, must use one from that list and there should not be any additional requirement to encode 'extra' zeros to get to 4 characters.

IHO Sec: It has been determined that the list of 2-character codes that can be assigned will not satisfy future requirements. Suggest retain as is.

Commented [TS108]: Needs to be discussed (S-100WG) as what is described here may not necessarily be the way this this should work. May need to be a look-up table generated from the GI Registry?

Commented [JW109]: PRIMAR: Dataset file naming is expressed with numbers and upper case letters 101CCCCØØØØØØØØØØØØ.EEE

Does this mean that only upper case letters are allowed in the dataset filename?
If yes – add following sentence to 3<sup>rd</sup> bullet: Characters must

- add following sentence to 3<sup>rd</sup> bullet: Characters may be

lower or upper case IHO Sec: Have chosen to go with upper case only, and have simply added some bracketed text to resolve this comment.

To be confirmed.

Commented [JW110]: Lloyds Register: The mechanism of replacement of a support file is not clear. What should be included in updating Exchange set if a support file is just

replaced?
We should include new support file and Exchange Catalogue with discovery metadata for the support file. However, no dataset update has been created since features

that refer to the support file were not changed. It contains a file named according to DCEG but not MRN. We just replaced the support file while its name was not changed. Consequently, there is no update dataset in the Exchange set. This contradicts the 11.2.1 clause.

Should we reflect changes of support file substance by updating features in dataset? If so, we probably, need to create fake update records of attributes changes that refer to the support file. Or we need to add Update information meta feature linked with features that refer to support file Add a clarification about how to create Update dataset to reflect replacement of the support file.

IHO Sec: This needs a fully worked scenario that describes the requirement. **To be discussed.** 

removed and new associations created for the new support file. Features where changes were not applicable will continue to use the old support file.

The following scenario demonstrates the rules related to versioning and issuing of new support files:

Three Caution areas are encoded within three different ENCs. All of them references the same support file A:

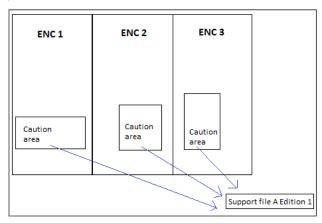


Figure 11-2 - Reference to new support file

Changes occur making it necessary to issue a New Edition of support file A. Edition 1 is no longer valid, and all 3 caution areas refer to the New Edition of support file A (Edition 1 of the support file is deleted from the system if referenced by no features):

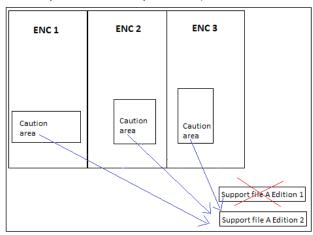


Figure 11-3 – Reference to New Edition of a support file

Deleted: 19

Changes occur that are only applicable to the Caution areas in ENC 1 and ENC 2. Consequently, these ENCs can no longer refer to support file A Edition 2:

Formatted: Keep with next, Keep lines together

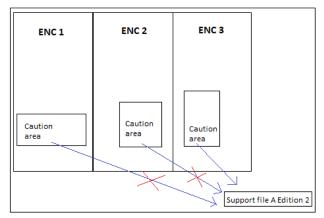


Figure <u>11-4</u> – Changes to support file affecting limited referenced features

A new support file B must be created for ENC 1 and ENC 2 to use as reference:

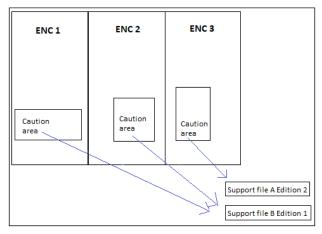


Figure 11-5 – New support file affecting limited referenced features

Deleted: 22

Deleted: 21

## 11.5 S-101 Exchange Catalogue

The S-101 Exchange Catalogue acts as the table of contents for the S-100 Exchange Set. The Catalogue file of the Exchange Set must be named CATALOG.XML. No other file in the Exchange Set may be named CATALOG.XML. The contents of the S-101 Exchange Catalogue are described in Clause 12.

## 11.6 Data integrity and encryption

Out of scope for S-101 Edition 1.0.0. Under development by S-100WG and will be included for Edition 2.0.0.

Commented [TR111]: Propose add reference to S-100 Part 15

### 12 Metadata

### 12.1 Introduction

For information exchange, there are several categories of metadata required: metadata about the overall exchange catalogue; metadata about each of the datasets contained in the Catalogue; and metadata about the support files that make up the package.

Figures 12-1 to 12-3 below outline the overall concept of an S-101 Exchange Set for the interchange of geospatial data and its relevant metadata. Figure 12-1 depicts the realization of the ISO 19115-1 and 19115-3 classes which form the foundation of the Exchange Set. The overall structure of S-101 metadata for Exchange Sets is the same as S-100 metadata, Figure 12-2 depicts the structure of the Exchange Set Catalogue and the structure of the Exchange Set is depicted in Figure 11-1 and described in clause 11.2. More detailed information about the various classes is shown in Figure 12-3 and a textual description in the Tables at clauses 12.1.1 to 12.1.4.

The discovery metadata classes have numerous attributes which enable important information about the datasets and accompanying support files to be examined without the need to process the data, for example decrypt, decompress, load etc. Other Catalogues can be included in the Exchange Set in support of the datasets such as Feature and Portrayal. The attribute "purpose" of the support file metadata provides a mechanism to update support files more easily.

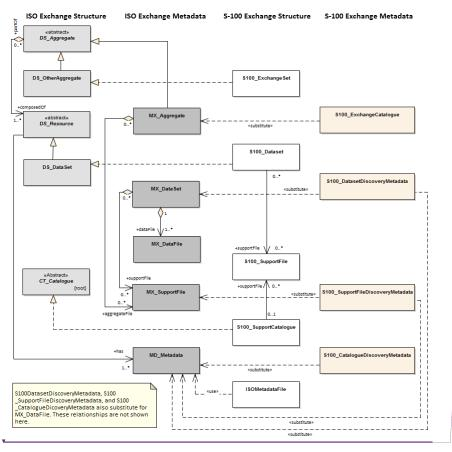


Figure 12-1 - Realization of the Exchange Set classes

Deleted: 23

Deleted: 26

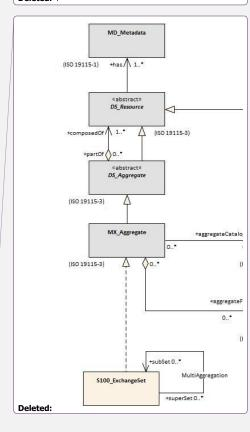
Deleted: 4

Deleted: 23

Deleted: , which is modelled in Figures 24 12-2 and 2512-3

Commented [JW112]: Change applied iaw with comment in Raphael review 29/06/22. See comment below related to removal of former Figure 25.

Deleted: 26
Deleted: 4



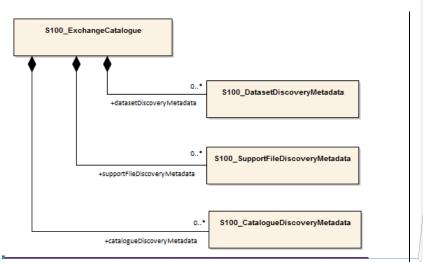
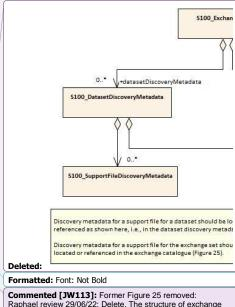
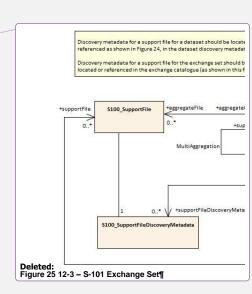


Figure <u>12-2</u> – S-101 Exchange Set Catalogue



Commented [JW113]: Former Figure 25 removed: Raphael review 29/06/22: Delete. The structure of exchange sets is described in clause 11.2

Page intentionally left blank



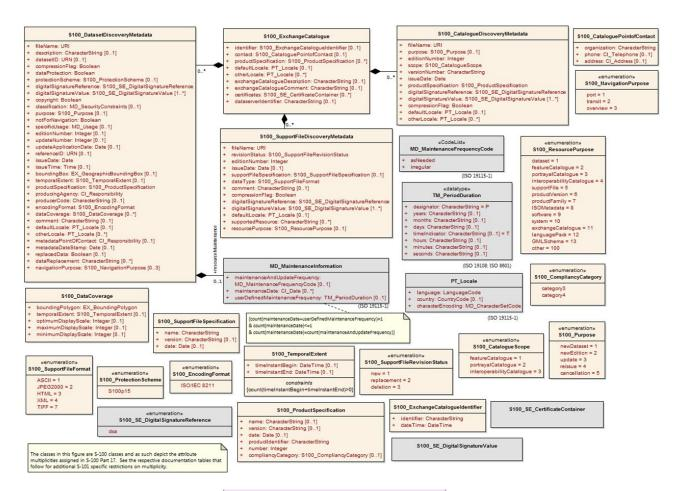


Figure 12-3 - S-101 Exchange Set - class details

S-101 Xxxx 2022 Edition 1.1.0

Commented [JW114]: Raphael review 29/06/22: Replace with the accompanying figure. That figure should be compared to the tables below to ensure that it includes all and only the classes and attributes actually used in S-101. If an attribute is added or removed from the tables, the figure will also have to be updated.

The attribute multiplicities in the figure are the original S-100 multiplicities; they cannot be changed to the S-101-constrained S-100 multiplicities without unnecessary extra effort that wouldn't actually represent reality because S-101 will actually use the generic S-100 exchange catalogue schema.

JW: Need help with this due to limited time.

NIWC: Recommend delete and reference S-100 5.0 Figure 17-7. Note S-101 specifics in the UML tables below.

IHO Sec: Even though it will require additional maintenance and alignment, consider that it is better to have all this information in the PS as it is important and will save readers from having to go and interpret another Figure in another document and then work out the different multiplicities from the Tables below. To be discussed.

**DE:** Replace Fig. 12-3 proposed alternative figure/table (follows consolidated comments Table).

IHO Sec: To be discussed.

Formatted: Font: 9 pt, Bold

**ENC Product Specification** 

40

The following clauses define the mandatory and optional metadata needed for S-101. In some cases the metadata may be repeated in a national language. If this is the case it is noted in the Remarks column.

In the following clauses, wherever S-101 makes an optional S-100 metadata attribute mandatory (that is, restricts multiplicity from 0.. to 1..), the restricted multiplicity is shown in place of the multiplicity given in S-100 Parts\_4a and 17, and a comment noting the restricted multiplicity has been included in the Remarks column. These attributes are named in the note in Figure 12-3. Further, enumerations in Figure 12-3 and the following clauses show only the values allowed in S-101 Exchange Catalogues.

### 12.1.1 S100\_ExchangeCatalogue

"The Exchange Catalogue inherits the dataset discovery metadata and support file discovery metadata from S-100 with additional S-101-specific restrictions.

Name	<u>Description</u>	Mult	Туре	Remarks
S100_ExchangeCatalogue	An Exchange Catalogue contains the discovery metadata about the exchange datasets and support files.	-		Ť.
identifier	Uniquely identifies this Exchange Catalogue	1	S100_ExchangeCatalogueIdentifier	01 multiplicity in S-100 restricted to 1 in S-/
contact	Details about the issuer of this Exchange Catalogue,	1	S100_CataloguePointOfContact	01 multiplicity in S-100 restricted to 1 in S-/
productSpecification	Details about the Product Specifications used for the datasets contained in the Exchange Catalogue	1,*	S100_ProductSpecification	The Exchange Catalogue may contain datasets from Product Specifications other than S-101  0* multiplicity in S-100 restricted to 1* in S-101
<u>defaultLocale</u>	Default language and character set used for all metadata records in this Exchange Catalogue,	1,	_PT_Locale	All datasets conforming to S-101 Product Specification must use English language as default locale 01 multiplicity in S-100 restricted to 1 in S- 101
<u>ptherLocale</u>	Other languages and character sets used for the localized metadata records in this Exchange Catalogue v	0*	_PT_Locale	Required if any localized entries are present in the Exchange Catalogue,
exchangeCatalogueDescription	Description of what the Exchange Catalogue contains,	01	CharacterString	¥
exchangeCatalogueComment	Any additional Information,	01	CharacterString	•
certificates	Signed public key certificates referred to by digital signatures in the Exchange Set	0*	S100 SE CertificateContainer	Content defined in S-100 Part 15. All certificates used, except the SA root certificate (installed separately by the implementing system) shall be included.
dataServerIdentifier_	Identifies the data server for the permit.	01	CharacterString	•

Commented [TS115]: TBC.
Commented [JW116]: NIWC: It's hard to see how these
Commented [JW117]: Raphael review 29/06/22: Delete t
Commented [JW118R117]: Have restructured iaw S-100
Commented [JW119]: NIWC: Recommend remove.
<b>Deleted:</b> The Catalogue file is defined in XML Schema
Deleted: Multiplicity
Deleted: Value
<b>Deleted:</b> An exchange catalogue contains the discovery
<b>Deleted:</b> An Exchange Catalogue contains the discovery
Deleted: 1
Formatted
Commented [JW121]: DE: in accordance with other table
Deleted: 1
Deleted: CataloguePointofContact
Deleted:
Deleted: 1,*
Deleted: metadataLanguage
Deleted: English
Deleted: eng
Deleted: CharacterString
Deleted: 1
Deleted: exchangeCatalogueName
Deleted: CATALOG.XML
Deleted: CharacterString
Deleted: 0*
Deleted: 1
Deleted: Catalogue filename
Deleted: 01
Deleted: 1
<b>Deleted:</b> Description of what the exchange catalogue conta
Deleted: 01
Deleted: Any additional Information¶
Deleted: compressionFlag
Formatted Table
Deleted: replacedData
Deleted: Boolean
Deleted: 0*
Deleted: 1
<u></u>
(

datasetDiscoveryMetadata	Exchange Catalogues may include or reference discovery metadata for the datasets in the Exchange Set	0*	Aggregation S100_DatasetDiscoveryMetadata	
catalogueDiscoveryMetadata,	Metadata for Catalogue,	0*	Aggregation S100_Catalogue <u>Discovery</u> Metadat a	Metadata for the Feature, Portrayal, and Interoperability Catalogues, if any
supportFileDiscoveryMetadata	Exchange Catalogues may include or reference discovery metadata for the support files in the Exchange Set	0*	Aggregation S100_SupportFileDiscoveryMetada ta	

### 12.1.1.1 S100\_ExchangeCatalogueIdentifier

Role Name	Name	Description	Mult	Туре	Remarks
Class	S100_ExchangeCatalogueIdentifier	An Exchange Catalogue contains the discovery metadata about the exchange datasets and support files	-	-	-
Attribute	identifier	Uniquely identifies this Exchange Catalogue	1	CharacterString	<s100xc:identifier>US 101 20200101     120101 01     /S100XC:identifier&gt;</s100xc:identifier>
Attribute	date <u>Time</u>	Creation date and time of the Exchange Catalogue, including time zone	1	Date <u>Time</u>	Format: yyyy-mm-ddThh:mm:ssZ

### 12.1.1.2 S100\_CataloguePointOfContact

Role Name	Name	Description	Mult	Туре	Remarks
Class	S100_CataloguePointOfContact	Contact details of the issuer of this Exchange Catalogue	=	-	-
Attribute	organization	The organization distributing this Exchange Catalogue	1	CharacterString	This could be an individual producer, value added reseller, etc
Attribute	phone	The phone number of the organization	01	CI_Telephone	
Attribute	address	The address of the organization	01	CI_Address	Y

S-101 Xxxx 2022 Edition 1.1.0

Deleted: 0..\*

Deleted: -
Deleted: 0..\*

Deleted: feature

Deleted: portrayal

Deleted: interoperability

Deleted: catalogues

Deleted: 0..\*

**Commented [JW122]:** Raphael review 29/06/22: The S-100 WG decided a few years ago to use 4-letter codes for producers, though I do not think the IHO GI registry has been updated yet.

JW: While this is true for Producer Codes, does this also need to be extended to be a requirement for the Exchange Catalogue identifier?

Deleted: The file name must be unique. Each metadata file name must have a MD prefix added to the S-101 dataset file name.¶
Dataset¶

Dataset:¶
101GB0045678.000¶
Metadata:¶

MD\_101GB0045678\_000.xml¶

Update 1:¶ 101GB0045678.001¶

Metadata:¶ MD\_101GB0045678\_001.xml

Deleted: Attribute

**Deleted:** Creation date of the exchange catalogue

Deleted: edition

**Deleted:** this Exchange Catalogue

ENC Product Specification

# 12.1.2 S100\_DatasetDiscoveryMetadata

42

Name	Description	Mult	Туре	Remarks
S100_DatasetDiscoveryMetadata	Metadata about the individual datasets in the Exchange Catalogue,	-	-	-
fileName	Dataset file name	1	URI	See S-100 Part 1, clause 1-4.6
description	Short description giving the area or location covered by the dataset,	01,	CharacterString	For example, a harbour or port name, between two named locations etc.
datasetID	Dataset ID expressed as a Marine Resource Name	<u>01</u>	<u>URN</u>	The URN must be an MRN
compressionFlag	Indicates if the resource is compressed,	<u>1</u>	Boolean	True indicates a compressed dataset resource False indicates an uncompressed dataset resource
dataProtection	Indicates if the data is encrypted.	1	Boolean	True indicates an encrypted dataset resource False indicates an unencrypted dataset resource
protectionScheme	Specification of method used for data protection	01	S100_ProtectionScheme	•
digitalSignatureReference	Specifies the algorithm used to compute digitalSignatureValue,	1	S100_DigitalSignatureReference (see S-100 Part 15)	
digitalSignatureValue	Value derived from the digital signature,	1*	S100_DigitalSignatureValue_(see S-100 Part 15)	The value resulting from application of digitalSignatureReference.  Implemented as the digital signature format specified in S-100 Part 15
copyright	Indicates if the dataset is copyrighted,	1,	Boolean	True indicates the resource is copyrighted  False indicates the resource is not copyrighted
classification	Indicates the security classification of the dataset	[1]	Class MD_SecurityConstraints>MD_ClasificationCode (codelist)	1. unclassified 2. restricted 3. confidential 4. secret 5. top secret 6. sensitive but unclassified 7. for official use only 8. protected 9. limited distribution 01 multiplicity in S-100 restricted to 1 in S-
purpose	The purpose for which the dataset has been issued,	1	\$100_Purpose	01 multiplicity in S-100 restricted to 1 in S- 101,

Commented [JW123]: Have restructured iaw S-100 Edit	i(
Deleted: Multiplicity	
Deleted: Value	
Deleted: -	
Deleted: 1	
Deleted: CharacterString	
Deleted: Dataset file name	
Deleted: filePathfileLocation	(
Deleted: 1	
Commented [JW124]: 7Cs: two named locations etc	(
Deleted: 01	
Deleted: Short description of the area covered by dataset	(
Deleted: 01	
Deleted: 1	
Deleted: 1	
Deleted: s	
Deleted: True = Encrypted¶	(
Deleted: 01	
Deleted: For example, S-100	
Deleted: 1	
Deleted: 1*	
Deleted: 1	
Deleted: 1	
Deleted: 01	
Deleted: MD_LegalConstraints ->MD_RestrictionCode	(
Deleted:	
Commented [TR125]: Consider change to 0,1?	
Commented [JW126]: Raphael review 29/06/22: In	(
Deleted: 1	
Formatted	(
Deleted: 1	
Deleted: CharacterString¶	(
Formatted	(
Deleted: 1. New Dataset¶	(

Name	Description	Mult	Туре	Remarks
notForNavigation	Indicates the dataset is not intended to be used for navigation.	1	Boolean	True indicates the dataset is not intended to be used for navigation  False indicates the dataset is intended to be used for navigation
specificUsage	The use for which the dataset is intended,	<u>0</u> 1	MD_USAGE>specificUsage (character string).	•
editionNumber	The Edition number of the dataset	1	Jnteger	When a dataset is initially created, the Edition number 1 is assigned to it. The Edition number is increased by 1 at each New Edition. Edition number remains the same for update and reissue  Q1 multiplicity in S-100 restricted to 1 in S-101
updateNumber	Update number assigned to the dataset and increased by one for each subsequent update,	1	<u> ↓Integer</u>	Update number 0 is assigned to a new dataset  01 multiplicity in S-100 restricted to 1 in S- 101
updateApplicationDate	This date is only used for the base cell files (that is new data set, re-issue and new edition), not update cell files. All updates dated on or before this date must have been applied by the producer.	01	Date	•
referenceID	Reference back to the datasetID,	01	URN	Update metadata refers to the datasetID of the dataset metadata. This is used if and only if the dataset is an update  The URN must be an MRN
issueDate	Date on which the data was made available by the Data Producer.	1	Date	▼
issueTime	Time of day at which the data was made available by the Data Producer,	01	Time	The S-100 datatype Time
boundingBox	The extent of the dataset limits,	1	EX_GeographicBoundingBox	01 multiplicity in S-100 restricted to 1 in S- 101

S-101 Xxxx 2022 Edition 1.1.0

**Deleted:** Multiplicity Deleted: Value **Commented [JW127]:** AU: The use of the metadata attribute **notForNavigation** is somehow controversial. If we are to accept TRUE values, then this should interact with the navigation systems and trigger a pop up message when loading the dataset and an indication on the screen when the product is displayed. Message example Product 101AU\_SYDNEY\_ has been identified as 'NOT FOR NAVIGATION" by the data producer and therefore it can only be used for other purposes (i.e training, planning). Commented [TR128]: Always true? Commented [TS129R128]: Should always be False I think. Deleted: 1 Deleted: 1 Deleted: CharacterString¶ **Deleted:** 1. Port Entry – A dataset containing data required Deleted: CharacterString Deleted: ¶ Deleted: 1 Deleted: CharacterString **Deleted:** Characters forming the editionNumber must be **Deleted:** CharacterString Deleted: 1 **Deleted:** Characters forming the updateNumber must be Deleted: This date is only used for the base dataset files (tl Deleted: 0..1 Deleted: 0..1 **Deleted:** Date on which the data was made available by the

Deleted: 1

Deleted: 0..1

Deleted: 1

Name	Description	Mult	Туре	Remarks
temporalExtent	Specification of the temporal extent of the dataset	01	S100 TemporalExtent	The temporal extent is encoded as the date/time of the earliest and latest data records (in coverage datasets) or date/time ranges (in vector datasets). If there is more than one feature in a dataset, the earliest and latest time values of records in all features are used, which means the earliest and latest values may be from different features. If date/time information for a feature is not encoded in the dataset, it is treated for the purposes of this attribute as extending indefinitely in the appropriate direction on the time axis, limited by the issue date/time or the cancellation or supersession of the dataset. This attribute is encoded if and only if at least one of the start and end of the temporal extent is known
productSpecification	The Product Specification used to create this dataset,	1	S100_ProductSpecification	
producingAgency	Agency responsible for producing the data	1	Cl_Responsibility>Cl_Organisatio	See S-100 Part 17, Table 17-3,
producerCode	The official IHO Producer Code from S-62	1	CharacterString	01 multiplicity in S-100 restricted to 1 in S- 101,
encodingFormat	The encoding format of the dataset	1	S100 EncodingFormat	For S-101 datasets must be ISO/IEC 8211
dataCoverage	Provides information about data coverages within the dataset	1*	S100 DataCoverage	0*_multiplicity in S-100 restricted to 1* in S-
comment	Any additional information,	01	CharacterString	
defaultLocale	Default language and character set used in the dataset	01	PT_Locale	In absence of defaultLocale the language is English, UTF-8
otherLocale	Other languages and character sets used in the dataset	0*	PT_Locale	
metadataPointOfContact	Point of contact for metadatay	01	Cl_Responsibility>Cl_Individual or Cl_Responsibility>Cl_Organisatio n	Only if metadataPointOfContact is different to producingAgency
metadataDateStamp	Date stamp for metadata,	01	Date	Metadata creation date, which may or may not be the dataset creation date

Deleted: Multiplicity Deleted: Value Commented [JW130]: Raphael review 29/06/22: Does S-101 need temporal extent at all? Deleted: 1 Deleted: 1 **Deleted:** Agency responsible for producing the data¶ See Part 4a Tables 4a-2 and 4a-3 Deleted: or¶ CI\_Responsibility>CI\_Individual Deleted: 1 Deleted: See S-62 Deleted: 1 Commented [TR131]: Still needed and codelist remains in part 17 propose move data coverage? Deleted: maximumDisplayScale Commented [TS132]: Email from Dave grant 11/09/20. Deleted: S101 Deleted: 1 Deleted: 1 Deleted: 0..1 Deleted: layerID Deleted: 0..1 Deleted: 1 Deleted: 0..\* Deleted: metadataFileIdentifier Deleted: 0..1 Deleted: 1 Deleted: 0..1

Name	Description	<u>Mult</u>	Туре	Remarks
replacedData	If a data file is cancelled is it replaced by another data file,	01	Boolean	True indicates the cancelled dataset is to be replaced False indicates the cancelled dataset is not to be replaced
dataReplacement	Cell name,	0*	CharacterString	A dataset may be replaced by 1 or more datasets
<u>navigationPurpose</u>	Classification of intended navigation purpose (for Catalogue indexing purposes)	1	S100_NavigationPurpose	03 multiplicity in S-100 restricted to 1 in S- 101
<u>resourceMaintenance</u>	Information about the frequency of resource updates, and the scope of those updates,	01	MD_MaintenanceInformation	S-100 restricts the multiplicity to 01 and adds specific restrictions on the ISO 19115 structure and content. See clause MD MaintenanceInformation later in this Part Format: PnYnMnDTnHnMnS (XML built-in type for ISO 8601 duration). See S-100 Part 17, clause 17-4.9

### 12.1.2.1 S100\_NavigationPurpose

Role Name	Name	<u>Description</u>	Code	Remarks	
Enumeration	S100_NavigationPurpose	The purpose of the dataset	ч		
<u>Value</u>	port	For port and near shore operations	1	=	
<u>Value</u>	transit	For coast and planning purposes	2	=	
<u>Value</u>	<u>overview</u>	For ocean crossing and planning purposes	3	=	

### 12.1.2.2 S100\_DataCoverage

Name	Mult	Value	Туре	Remarks	
S100_DataCoverage	-	-	-	-	
boundingPolygon	1,		EX_BoundingPolygon		//
temporalExtent	01		S100 TemporalExtent	The remarks for temporalExtent in the dataset discovery block (S100 DatasetDiscoveryMetadata) apply, except that their scope is the individual coverage and not the dataset as a whole	
optimumDisplayScale	01		Integer	Example: A scale of 1:22000 is encoded as 22000	

S-101 Xxxx 2022 Edition 1.1.0

**Deleted:** Multiplicity

Deleted: Value

Deleted: 0..1

Deleted: 0..\*

Deleted: 1

Formatted: Line spacing: single

Deleted: 0..1

Deleted: metadataLanguage

**Formatted:** Normal, Indent: Left: 0 cm, First line: 0 cm, Space Before: 0 pt, After: 0 pt, Don't keep lines together, Tab

stops: Not at 1,75 cm

Deleted: iplicity

Deleted: ..\*

Commented [JW133]: Raphael review 29/06/22: Again, there should be a reference to S-100 17-4-9 and some general guidance on when to use this attribute, especially given that there is a temporalExtent in the dataset discovery metadata block too

Commented [JW134]: AU: Is the use of optimumDisplayScale necessary? We thought it was discontinued. Is it expected to be used somehow by ECDIS??? Review the need for optimumDisplayScale.

We only found references (2) to this term in DCEG 1.0.2 when it talks of **spanOpen** and **spanClosed** (not sure it should be referenced at all though).

IHO Sec: ENC Scales and dataset load/unload Sub-Group discussions: Retain as optional for testing purposes in Edition 1.1.0. **To be discussed.** 

**NIWC:** Example should use a valid scale. Should restrict the value domain of optimumDisplayScale to match min/max display scale.

Commented [TS135]: Dataset Scales and Dataset Load and Unload meeting 19/10/22 and subsequent discussion with T

Deleted: 5

i	4	latanan	Must be one of the fellowing unlune.
maximumDisplayScale	1	Integer	Must be one of the following values:
			1000
			2000
			3000
			4000
			8000
			12000
			22000
			45000
			90000
			180000
			350000 700000
			1500000 3500000
			1000000
			01 multiplicity in S-100 restricted to 1 in S-101
minimumDisplayScale	1	Integer	Must be one of the following values:
minimumDisplayScale	1	Integer	Must be one of the following values:
minimumDisplayScale	1	Integer	2000
minimumDisplayScale	1	Integer	2000 3000
minimumDisplayScale	1	Integer	2000 3000 4000
minimumDisplayScale	1	Integer	2000 3000 4000 8000
minimumDisplayScale	1	Integer	2000 3000 4000 8000 12000
minimumDisplayScale	1	Integer	2000 3000 4000 8000 12000 22000
minimumDisplayScale	1	Integer	2000 3000 4000 8000 12000 22000 45000
minimumDisplayScale	1	Integer	2000 3000 4000 8000 12000 22000
minimumDisplayScale	1	Integer	2000 3000 4000 8000 12000 22000 45000 90000 180000 350000
minimumDisplayScale	1	Integer	2000 3000 4000 8000 12000 22000 45000 90000 180000 350000 700000
minimumDisplayScale	1	Integer	2000 3000 4000 8000 12000 22000 45000 90000 180000 350000 700000 1500000
minimumDisplayScale	1	Integer	2000 3000 4000 8000 12000 22000 45000 90000 180000 350000 700000 1500000 3500000
minimumDisplayScale	1	Integer	2000 3000 4000 8000 12000 22000 45000 90000 180000 350000 700000 1500000 3500000 10000000
minimumDisplayScale	1	Integer	2000 3000 4000 8000 12000 22000 45000 90000 180000 350000 700000 1500000 3500000

## 12.1.2.3 <u>\$100 Purpose</u>

Role Name	<u>Name</u>	<u>Description</u>	Code	<u>Remarks</u>
Enumeration	S100_Purpose	The purpose of the dataset	Ξ.	
Value	newDataset	Brand new dataset	1	No data has previously been produced for this area
Value	newEdition	New edition of the dataset or Catalogue	2	Includes new information which has not been previously distributed by updates
<u>Value</u>	<u>update</u>	<u>Dataset update</u>	<u>3</u>	Changing some information in an existing dataset

S-101 Xxxx 2022 Edition 1.1.0

Commented [JW136]: NIWC: Disagrees with table 1-3 where 1,000 is included.

IHO Sec: **Agree.** Suggest that Table 1-3 is amended to have 1000 prohibited as a value for minimumDisplayScale (do not think it is appropriate to have a datatset that has both scales set to 1000?). **To be discussed.** 

Role Name	<u>Name</u>	Description	Code	<u>Remarks</u>	
<u>Value</u>	reissue	Dataset that has been re-issued	<u>4</u>	Includes all the updates applied to the original dataset up to the date of the reissue. A re-issue does not contain any new information additional to that previously issued by updates	4
<u>Value</u>	cancellation	Dataset or Catalogue that has been cancelled	<u>5</u>	Indicates the dataset or Catalogue should no longer be used and can be dele	<u>eted</u>

## 12.1.2.4 S100\_TemporalExtent

Role Name	Name	<u>Description</u>	Mult	<u>Type</u>	Remarks	
Class	S100_TemporalExtent	Temporal extent	B		At least one of the timeInstantBegin ar timeInstantEnd attributes must be populated; if both are known, both must be populated. The absence of either begin or end indicates indefinite validit in the corresponding direction, limited the issue date/time or the cancellation supersession of the dataset	st ty oy
<u>Attribute</u>	<u>timeInstantBegin</u>	The instant at which the temporal extent begins	01	<u>DateTime</u>		
<u>Attribute</u>	timeInstantEnd	The instant at which the temporal extent ends	<u>01</u>	<u>DateTime</u>		

# 12.1.2.5 S100\_VerticalAndSoundingDatum

Role Name	Name	Description	Code	Remarks
Enumeration	S100_VerticalAndSoundingDatum	Allowable vertical and sounding datums	-	Values listed in S-100 Part 17 but not mentioned in this table are not allowed.
Value	meanLowWaterSprings		1	(MLWS)
Value	meanLowerLowWaterSprings		2	
Value	meanSeaLevel		3	(MSL)
Value	IowestLowWater		4	
Value	meanLowWater		5	(MLW)
Value	IowestLowWaterSprings		6	
Value	approximateMeanLowWaterSprings		7	
Value	indianSpringLowWater		8	

S-101 Xxxx 2022 Edition 1.1.0

Commented [JW137]: Raphael review 29/06/22: I assume this is included because the ISO 8211 file needs it, even though there are no longer vertical/sounding fields in the exchange catalog?

NIWC: This is not used by the 8211 encoding and is unreferenced. See S-100 5.0 10a-5.2.2.6: 10a-5.2.2.6 Vertical Datum field structure

Field Tag: VDAT	Field N	Field Name: Vertical Datum		
Subfield name	Label	Format	Subfield content and specification	
Datum Name	DTNM	A()	Name of the Vertical datum	
Datum Identifier	DTID	A()	Identifier of the datum in an external so	
Datum Source	DTSR	b11	(1) - IHO CRS Register (2) - Feature Catalogue (3) - EPSG (254) - Other Source (255) - Not Applicable	
Datum Source Information	SCRI	A()	Information about the CRS source if DT	

IHO Sec: To be discussed.

Deleted: -

Value	IowWaterSprings		9	
Value	approximateLowestAstronomicalTide		10	
Value	nearlyLowestLowWater		11	
Value	meanLowerLowWater		12	(MLLW)
Value	lowWater		13	(LW)
Value	approximateMeanLowWater		14	
Value	approximateMeanLowerLowWater		15	
Value	meanHighWater		16	(MHW)
Value	meanHighWaterSprings		17	(MHWS)
Value	highWater		18	(HW)
Value	approximateMeanSeaLevel		19	
Value	highWaterSprings		20	
Value	meanHigherHighWater		21	(MHHW)
Value	equinoctialSpringLowWater		22	
Value	IowestAstronomicalTide		23	(LAT)
Value	localDatum		24	
Value	internationalGreatLakesDatum1985		25	
Value	meanWaterLevel		26	
Value	lowerLowWaterLargeTide		27	
Value	higherHighWaterLargeTide		28	
Value	nearlyHighestHighWater		29	
Value	highestAstronomicalTide		30	(HAT)
Value	balticSeaChartDatum2000		44	
Value	internationalGreatLakesDatum2020	The 2020 update to the International Great Lakes Datum, the official reference system used to measure water level heights in the Great Lakes, connecting channels, and the St. Lawrence River system	<u>46</u>	Unlike the previous two IGLDs, this datum update will use a geoid-based vertical datum that will be accessible using global navigation satellite systems (GNSS) such as the Global Positioning System (GPS)

NOTE\_1: The numeric codes are the codes specified in the IHO GI Registry for the equivalent listed values of the IHO Hydro domain attribute *Vertical datum*, since the Registry does not at present (June 2022) contain entries for Exchange Set metadata and dataset metadata attributes.

NOTE 2: This enumeration is not depicted in Figure 12-3 because it is not used in the Exchange Catalogue. The table is retained because the encoding format uses it.

### 12.1.2.6 S100\_EncodingFormat

Role Name	Name	Description	Code	Remarks
Enumeration	S100_EncodingFormat	The encoding format	-	Values listed in S-100 Part <u>17</u> but not mentioned in this table are not allowed
Value	ISO/IEC 8211	The ISO 8211 data format as defined in S-100 Part 10a		

### 12.1.2.7 S100\_ProductSpecification

Role Name	Name	Description	Mult	Туре	Remarks
Class	S100_ProductSpecification	The Product Specification contains the information needed to build the specified product	-	-	-
Attribute	name	The name of the Product Specification used to create the datasets	1	CharacterString	Electronic Navigational Chart  01 multiplicity in S-100 restricted to 1 in S-101
Attribute	version	The version number of the Product Specification	1	CharacterString	1.1.0 01 multiplicity in S-100 restricted to 1 in S- 101
Attribute	date	The version date of the Product Specification	1	Date	01 multiplicity in S-100 restricted to 1 in S- 101
<u>Attribute</u>	productIdentifier	Machine readable unique identifier of a product type	1	CharacterString (Restricted to Product ID values from the IHO Product Specification Register, in the IHO Geospatial Information (GI) Registry)	"S-101" (without quotes)
Attribute	number	The number (registry index) used to lookup the product in the Product Specification Register	1	Integer	From the Product Specification Register in the IHO Geospatial Information (GI) Registry
<u>Attribute</u>	compliancyCategory	The level of compliance of the Product Specification to S-100	1	S100 CompliancyCategory	01 multiplicity in S-100 restricted to 1 in S- 101. Needed for S-98 interoperability

S-101 Xxxx 2022 Edition 1.1.0

#### **Deleted:** DataFormat

Deleted: DataFormat

Deleted: 4a

**Commented [JW138]:** Lloyds Register: According to the clause 4.3.1 FC can downloaded from IHO GI register site. The we need to know the version. Each FC has own version number, for example

<\$100FC:versionNumber>1.0.2</\$100FC:versionNumber>.
For Prod.Spec. S-101 ver.1.0.0 we have had FC versions
1.0.0, 1.0.1 and 1.0.2.

To avoid conflict during data loading, we have to indicate the applied FC version for each dataset in the

S100\_ProductSpecification type. Otherwise, we are forced to include to exchange set a new standard revision(clarification) FC.

We suppose it doesn't make sense to include a new standard FC revision(clarification) to each exchange set. It is enough if a supplier of data indicates which standard version of FC must be applied with delivered dataset. We suggest to add a new attribute featureCatalogueVersion to the S100\_ProductSpecification type.

Add a new row with attribute featureCatalogueVersion, see below:

IHO Sec: **To be discussed.** A new version of a FC should result in a NE of the PS (perhaps needs to be discussed in regards to very minor corrections?) so consider probably not required.

#### **Formatted Table**

Deleted: S-101

Deleted: s

Deleted: X.X.X

**Commented [JW139]:** 7Cs: If always '2', why not enter it here as default value?

IHO Sec: This is still under discussion in the GI Registry development team and will likely need to be confirmed within the S-100WG (for example, does a New Edition of a PS get a new unique ID?). **To be discussed.** 

Deleted: 0..

# 12.1.2.8 S100\_CompliancyCategory

Role Name	<u>Name</u>	<u>Description</u>	Code	Remarks
Enumeration	S100 CompliancyCategory		Ξ	All S-101 products fully conforming to this Product Specification would be category3 or category4. (S-101 is expected to be category4, but the requirements for harmonized display are being determined. so category3 is provisionally retained to allow for potential divergences between S-101 and those requirements while both specifications are being finalised. In the absence of specific quidance to the contrary from the S-101 project team use category4).
<u>Value</u>	category3	IHO S-100 compliant with standard encoding		
<u>Value</u>	category4	IHO S-100 and IMO harmonized display compliant		

# 12.1.2.9 S100\_ProtectionScheme

Role Name	Name	Description	Code	Remarks
Enumeration	S100_ProtectionScheme	Data protection schemes	-	-
Value	S100p15,	IHO S-100 Part 15	-	See S-100 Part 15

# 12.1.3 S100\_SupportFileDiscoveryMetadata

Name	<u>Description</u>	Mult	Туре	Remarks	
S100_SupportFileDiscoveryMetadata	Metadata about the individual support files in the Exchange Catalogue	-	-	-	//
fileName	Name of the support file	1	URI	See S-100 Part1, clause 1-4.6	//
<b>√revisionStatus</b>	The purpose for which the support file has been issued.	1	S100_SupportFileRevisionStatus	For example new, replacement, etc	
editionNumber	The Edition number of the support file	1	<b>J</b> nteger	When a data set is initially created, the Edition number  1 is assigned to it. The Edition number is increased by 1 at each new Edition. Edition number remains the same for a re-issue.	/
issueDate	Date on which the data was made available by the Data Producer,	01,	Date	•	_
supportFileSpecification	The specification used to create this file	1	S100_SupportFileSpecification	.01 multiplicity in S-100 restricted to 1 in S-101	
dataType	The format of the support file	1	S100_SupportFileFormat	-	

Deleted: 4.0.0	
Deleted: 4.0.0	
Deleted: Mult	
Deleted: iplicity	
Deleted: -	
Deleted: 1	
Deleted: CharacterString	
Deleted:	
Deleted: fileLocation	<u> </u>
Commented [JW140]: 7Cs: For example new, replace etc. Add '.' after etc.	ement,
IHO Sec: <b>Not applied</b> . IHO convention is to not include period at the end of an abbreviation.	a
Deleted: purpose	
Deleted: SupportFilePurpose	
Deleted: 1	
Deleted: 1	
Deleted: CharacterString	
<b>Deleted:</b> When a support file is initially created, the edit number 1 is assigned to it. The edition number is increas 1 at each new edition of the support file. Characters form the editionNumber must be integers from 0 to 9	sed by
Deleted: 1	
<b>Deleted:</b> Date on which the data was made available by	y th€
Deleted: 01	
Deleted: 1	
Deleted:	

Deleted: i

Deleted: 
Deleted: Value

Deleted: 1

comment	Optional comment	01	CharacterString	Any additional Information
compressionFlag	Indicates if the resource is compressed,	1	Boolean	True indicates a compressed resource False indicates an uncompressed resource
digitalSignatureReference	Specifies the algorithm used to compute digitalSignatureValue	<b>1</b>	S100 DigitalSignatureReference (see Part 15)	
digitalSignatureValue	Value derived from the digital signature,	1*	S100_DigitalSignatureValue_(see Part 15)	The value resulting from application of digitalSignatureReference Implemented as the digital signature format specified in S-100 Part 15,
defaultLocale	Default language and character set used in the support file	01	PT_Locale	A support file is expected to use only one as locale. Additional support files can be created for other locales
supportedResource	Identifier of the resource supported by this support file	0*	CharacterString	Conventions for identifiers are still to be developed and will be defined later
resourcePurpose	The purpose of the supporting resource	01	S100_ResourcePurpose	Identifies how the supporting resource is used

NOTE: The optional S-100 field otherDataTypeDescription is not allowed in S-101.

## 12.1.3.1 S100\_SupportFileFormat

Role Name	Name	Description	Code	Remarks	
Enumeration	S100_SupportFileFormat	The format used for the support file	-	Values listed in S-100 Part 17, but not mentioned in this table are not allowed	J
Value	ASCII	UTF-8 text excluding control codes	<u>1</u>	Text	T
<u>Value</u>	JPEG2000	JPEG2000 format	<u>2</u>	ISO 15444	
Value	HTML	Hypertext Markup Language	<u>3</u>		
Value	XML	Extensible Markup Language	<u>4</u>		
Value	TIFF	Tagged Image File Format	<u>7</u>		

## 12.1.3.2 \$100\_SupportFileRevisionStatus

S-101

Role Name	Name	Description	Code	Remarks	
Enumeration	S100_SupportFileRevisionStatus	The reason for inclusion of the support file in this exchange set	-	-	
Value	new	A file which is new	1	Signifies a new file	

Xxxx 2022 Edition 1.1.0

Deleted: 0..1

Deleted: NATIONAL LANGUAGE enabled

Deleted: 1

Deleted: 0..

Deleted: S100\_DigitalSignature

Deleted: 1..\*

Deleted: 1

Deleted: 0..1 multiplicity in S-100 restricted to 1 in S-101

Deleted: 0..1

Deleted: because other

Deleted: languages

Formatted Table
Deleted: 4a

Deleted: Value

Deleted: SupportFilePurpose

**Deleted:** SupportFilePurpose

Deleted: 0..\*

Deleted: 0..1

Value	replacement	A file which replaces an existing file	<u>2</u>	Signifies a replacement for a file of the same name
Value	deletion	Deletes an existing file	<u>3</u>	Signifies deletion of a file of that name

# 12.1.3.3 S100\_SupportFileSpecification

Role Name	Name	Description	Mult	Туре	Remarks
Class	S100_SupportFileSpecification	The standard or specification to which a support file conforms	•	-	-
Attribute	name	The name of the specification used to create the support file	1	CharacterString	
Attribute	version	The version number of the specification	01	CharacterString	
Attribute	date	The version date of the specification	01	Date	

12.1.3.4 S100\_ResourcePurpose

Role Name	<u>Name</u>	<u>Description</u>	Code	Remarks
Enumeration	S100 ResourcePurpose	Defines the purpose of the supporting resource	П	=
<u>Value</u>	dataset	<u>A dataset</u>	1	
<u>Value</u>	<u>featureCatalogue</u>	A Feature Catalogue for an S-100 data product	2	
<u>Value</u>	portrayalCatalogue	A Portrayal Catalogue for an S-100 data product	<u>3</u>	
<u>Value</u>	interoperabilityCatalogue	An Interoperability Catalogue	<u>4</u>	
<u>Value</u>	<u>supportFile</u>	A support file	<u>5</u>	
<u>Value</u>	productVersion	All datasets conforming to a specific version of an S-100 Product Specification	<u>6</u>	
<u>Value</u>	productFamily	All datasets conforming to any active version of an S-100 Product Specification	7	
<u>Value</u>	<u>software</u>	Application software	<u>8</u>	
<u>Value</u>	system	Provides support or common information for a variety of applications and products	9	
<u>Value</u>	<u>exchangeCatalogue</u>	An Exchange Catalogue	<u>10</u>	
<u>Value</u>	ISO Metadata	Dataset metadata in ISO format	<u>11</u>	
<u>Value</u>	Language Pack	A Language pack	<u>12</u>	

**Commented [JW141]:** 7Cs: If the support file specification is S-101, this could be added here as default values. This applies also to other items throughout the document.

IHO Sec: To be discussed.

ENC Product Specification

53

<u>Value</u>	GML Schema	GML Application Schema		
<u>Value</u>	other	A type of resource not otherwise described		

# 12.1.4 S100\_CatalogueDiscoveryMetadata

This is an optional element that allows for the delivery of S-101 Feature and Portrayal Catalogues within the Exchange Set.

Name	<u>Description</u>	Mult	Туре	Remarks
S100_Catalogue <u>Discovery</u> Metadata	Class for S-100 Catalogue metadata,	-	-	- /
fileName	The name for the Catalogue	1,	URI	See S-100 Part 1, clause 1-4.6
purpose	The purpose for which the Catalogue has been issued.	01	S100_Purpose <sub>e</sub>	The values must be one of the following:  2. new edition 5. cancellation Default is new edition
editionNumber	The Edition number of the Catalogue,	1	Integer	Initially set to 1 for a given productSpecification.number Increased by 1 for each subsequent New Edition Uniquely identifies the version of the Catalogue
scope	Subject domain of the Catalogue	1,	S100_CatalogueScope	
versionNumber	The version identifier of the Catalogue	1,	CharacterString	Human readable version identifier
issueDate	The issue date of the Catalogue	1,	Date	
productSpecification	The Product Specification used to create this file.	1,	S100_ProductSpecification	
digitalSignatureReference	Specifies the algorithm used to compute digitalSignatureValue	1	S100_DigitalSignatureReference (see Part 15)	Reference to the appropriate digital signature algorithm
digitalSignatureValue	Value derived from the digital signature,	1*	S100_DigitalSignatureValue_(see_Part_15)	The value resulting from application of digitalSignatureReference Implemented as the digital signature format specified in Part 15
compressionFlag	Indicates if the resource is compressed.	11	Boolean	True indicates a compressed resource  False indicates an uncompressed resource
defaultLocale	Default language and character set used in the Catalogue	1	PT_Locale	01 multiplicity in S-100 restricted to 1 in S-101
otherLocale	Other languages and character sets used in the Catalogue,	0*	PT_Locale	

/	Deleted: to be delivered	
//	Deleted: Multiplicity	
//	Deleted: Value	
//	Deleted: -	
//	Deleted: n	
//	Deleted: 1	
//	Deleted:*	
	Deleted:*	
	Deleted: CharacterString	
\	Deleted: fileLocation	
\	Commented [JW142]: Lloyds Register: If the attribute 'purpose' is equal to 'cancellation', what then? Must the Exchange Set include the cancelled FC or PC? If so, it contradicts the first sentence which indicates that	
//	Deleted: ¶	 
/	Deleted: 01	
/	Deleted: 1	
\	Deleted: 1	
	Deleted:*	
	Deleted: 1	
//	Deleted:*	
//	Deleted: 1	
	Deleted:*	
//	Deleted:*	
//	Deleted: 1	
	Deleted: 1	
//	Deleted: 1*	
/	Deleted: 1	
/	Deleted: 1	
\	Deleted: 1	
-	Deleted: 0*	

# 12.1.4.1 S100\_CatalogueScope

Role Name	Name	Description	Code	Remarks
Enumeration	S100_CatalogueScope	The scope of the Catalogue	-	-
Value	featureCatalogue	S-100 Feature Catalogue	1	
Value	portrayalCatalogue	S-100 Portrayal Catalogue	2	
Value	interoperabilityCatalogue	S-100 Interoperability Catalogue	3	

## 12.1.4.2 MD\_MaintenanceInformation

Role Name	Name	Description	Mult	<u>Type</u>	Remarks
Class	MD_MaintenanceInformation	Information about the scope and frequency of updating	П		S-100 restricts the ISO 19115-class to:  prohibit maintenanceScope, maintenanceNote, and contact attributes; define restrictions on maintenanceAndUpdateFrequency, maintenanceDate, and userDefinedMaintenanceFrequency attributes
Attribute	maintenanceAndUpdateFrequency	Frequency with which changes and additions are made to the resource after the initial resource is completed	01	MD_MaintenanceFrequencyCo de (codelist)	Must be populated if userDefinedMaintenanceFrequency is not present, otherwise optional. See Table MD_MaintenanceFrequencyCode in this Part for values allowed in S-100 metadata
Attribute	maintenanceDate	Date information associated with maintenance of the resource	01	CI Date	Exactly one of maintenanceDate and userDefinedMaintenanceFrequency must be populated Allowed value for dateType: nextUpdate
Attribute	<u>userDefinedMaintenanceFrequency</u>	Maintenance period other than those defined	01	TM PeriodDuration	Exactly one of maintenanceDate and userDefinedMaintenanceFrequency must be populated Only positive durations allowed

Deleted:	С
Deleted:	f
Deleted:	С
Deleted:	р
Deleted:	С
Deleted:	i
Deleted:	information

## 12.1.4.3 MD\_MaintenanceFrequencyCode

S-100 uses a subset of the values allowed in ISO 19115-1.

Role Name	Name	<u>Description</u>	Code	Remarks	
Enumeration	MD MaintenanceFrequencyCode	Frequency with which modifications and deletions are made to the data after it is first produced	=	S-100 is restricted to only the following values from the ISO 19115-1 code. The conditions for the use of a particular value are described in its Remark	
<u>Value</u>	<u>asNeeded</u>	Resource is updated as deemed necessary	1	Use only for datasets which normally use a regular interval for update supersession, but will have the next update issued at an interval different for the usual Allowed if and only if userDefinedMaintenanceFrequency is not populated	iom
Value	irregular	Resource is updated in intervals that are uneven in duration	2	Use only for datasets which do not use a regular schedule for update supersession  Allowed if and only if userDefinedMaintenanceFrequency is not populated	

#### 12.1.4.4 PT Locale

Role Name	Name	Description	Mult	Туре	Remarks
Class	PT_Locale	description of a locale	1	-	From ISO 19115-1
Value	language	designation of the locale language	1	LanguageCode	ISO 639-2 3-letter language codes.
Value	country	designation of the specific country of the locale language	01	CountryCode	ISO 3166-2 2-letter country codes
Value	characterEncoding	designation of the character set to be used to encode the textual value of the locale	1	MD_CharacterSetCode	UTF-8 is used in S-100,

The class PT\_Locale is defined in ISO 19115-1. LanguageCode, CountryCode, and MD\_CharacterSetCode are ISO codelists which <u>are</u> defined in <u>a</u> resource file, in the S-100 Edition 5.0.0 Schemas distribution,

## 12.2 Language

The exchange language must be English. Other languages may be used as a supplementary option. National geographic names can be left in their original national language using the complex attribute **feature name**.

Character strings must be encoded using the character set defined in ISO 10646-1, in Unicode Transformation Format-8 (UTF-8). A BOM (byte order mark) must not be used.

S-101 Xxxx 2022 Edition 1.1.0

Deleted: Use (the "Name" from the) IANA Character Set register: <a href="http://www.iana.org/assignments/character-sets">http://www.iana.org/assignments/character-sets</a>. (ISO 19115-1 B.3.14)¶
For example, UTF-8

Deleted: should either be

**Deleted:** s

**Deleted:** and encoded as (string) codes, or represented by the corresponding literals from the namespaces identified in the Remarks column

**ENC Product Specification** 

Page intentionally left blank

56

# **ANNEX A - Data Classification and Encoding Guide**

The "Data Classification and Encoding Guide" has been developed to provide consistent, standardized instructions for encoding S-100 compliant ENC data. This document has been laid out, as far as possible, along the lines of the IHO publication S-4, Part B "Chart Specifications of the IHO – Medium and Large-Scale National and International (INT) Charts".

The purpose of the Data Classification and Encoding Guide is to facilitate S-101 encoding to meet IHO standards for the proper display of ENC in an S-100 based marine navigation system such as ECDIS. The document describes how to encode information that the cartographer considers relevant to an ENC. The content of an ENC is at the discretion of the Producing Authority provided that the conventions described within this document are followed. A "Producing Authority" is a Hydrographic Office (HO) or an organization authorized by a government, HO or other relevant government institution to produce FNCs

The S-101 Data Classification and Encoding Guide can be found in the Standards and Publications page of the IHO web site, <a href="http://www.iho.int">http://www.iho.int</a>.

Page intentionally left blank

### ANNEX B (Normative) - Data Product format (encoding)

### Introduction

S-101 uses the S-100 profile of ISO/IEC 8211 (refer to S-100 Part 10A) to encapsulate data. This Annex specifies the interchange format to facilitate the moving of files containing data records between computer systems. It defines a specific structure which can be used to transmit files containing data type and data structures specific to S-101.

B-1 Dataset Files

The order of data records in each base or update dataset file is described below:

Dataset file

Dataset General Information record

Dataset Coordinate Reference System record,

Information Type records

Point records

Multi Point records

Curve records

Composite Curve records

Surface records

Feature Type records

Meta features

Geo features

\_\_Aggregated features

This order of records will enable the import software to check that the child record exists each time the parent record references it (that is, it will already have read the child record so it will know if it exists or not).

### B-2 Records

Records and fields that do not appear in the following tree structure diagrams are prohibited. The order of records in the files must be the same as that described in these tree structure diagrams.

The combination of the file name and the "Name" of the record must provide a unique world-wide identifier of the record. The "Name" of the record is the combination of the subfields RCNM and RCID in the appropriate Identifier field of the record.

### B-3 Fields

For base dataset files, some fields may be repeated (indicated by <0..\*> or <1..\*>) and all of their content may be repeated (indicated by \*). In order to reduce the volume of data, the encoder should repeat the sequence of subfields, in preference to creating several fields.

## B-4 Subfields

Mandatory subfields must be filled by a non-null value.

Prohibited subfields must be encoded as missing subfields values. The exact meaning of missing attribute values is defined in Annex A.

In the Tables following the tree structure diagrams, prescribed values are indicated in the "Values" column.

When encoding new base datasets the Record Update Instruction (RUIN) subfield must be set to "Insert". When encoding updates RUIN may be set to "Insert", "Modify" or "Delete".

Commented [JW143]: Changes to this Annex applied iaw

Deleted: files

Deleted: general

**Deleted:** information

**Deleted:** Dataset structure information field structure¶

Deleted: structure

Deleted: Information¶
Vector records¶

Deleted: point

Commented [JW144]: Lloyds Register: According to the spatial model a composite curve can refer to other composite curves. Does it mean that the order of composite curves records must correspond to the statement of the last paragraph of the clause, i.e. child records are before a parent record? If so, it should be indicated for composite curve records

IHO Sec: Not sure what is intended here (one for Holger?). To be discussed.

### B-5 Base <u>Dataset Structure</u>

NOTE: The number contained in parenthesis () is the number of subfields that are contained in the field.

```
Base dataset file
   |--<1>- Dataset General Information record
       |--<1>-DSID (13\1): Dataset Identification field
            |--<1>-DSSI (13): Dataset Structure Information field
           |--<0..1>-ATCS (*2): Attribute Codes field
           |--<0..1>-ITCS (*2): Information Type Codes field
           |--<0..1>-FTCS (*2): Feature Type Codes field
           \mid --<0..1>-IACS (*2): Information Association Codes field
           |-<0..1>-FACS (*2): Feature Association Codes field
           |-<0..1>-ARCS (*2): Association Role Codes field
    --<1>--Dataset Coordinate Reference System record
       |--<1>-CSID (3): Coordinate Reference System Record Identifier field
           |--<1..*>-CRSH (7): Coordinate Reference System Header field
              |--<0..1>-CSAX (*2): Coordinate System Axes field
              |--<0..1>-VDAT (4): Vertical Datum field
   |--<0..*>--Information Type record
       |--<1>-IRID (5): Information Type Record Identifier field
          |--<0..*>- ATTR (*5): Attribute field
          |--<0..*>- INAS (5\\*5): Information Association field
   |--<0..*>-- Point record
```

Deleted: dataset
Deleted: structure

```
|--<1>-PRID (4): Point Record Identifier field
      |-<0..*>-INAS (5\\*5): Information Association field
       | alternate coordinate representations
       *-<1>-C2IT (2): 2-D Integer Coordinate Tuple field
      *-<1>-C3IT (4): 3-D Integer Coordinate Tuple field
|--<0..*>-- Multi Point record
   |--<1>-MRID (4): Multi Point Record Identifier field
      \mid -<0..*>-INAS (5\\*5): Information Association field
       | alternate coordinate representations
      *-<0..*>-C2IL (*2): 2-D Integer Coordinate List field
      *-<0..*>-C3IL (1\\*3): 3-D Integer Coordinate List field
--<0..*>-- Curve record
    |--<1>-CRID (4): Curve Record Identifier field
       |-<0..*>-INAS (5\\*5): Information Association field
      |-<1>-PTAS (*3): Point Association field
      |-<1>-SEGH (1): Segment Header field
           |-<1..*>-C2IL (*2): 2-D Integer Coordinate List field
|--<0..*>-- Composite Curve record
   |--<1>-CCID (4): Composite Curve Record Identifier field
      |-<0..*>-INAS (5\\*5): Information Association field
      |-<0..*>-CUCO (*3): Curve Component field
--<0..*>-- Surface record
   |--<1>-SRID (4): Surface Record Identifier field
      |-<0..*>-INAS (5\\*5): Information Association field
      |-<1..*>-RIAS (*5): Ring Association Field
|--<0..*>-- Feature Type record
    |--<1>-FRID (5): Feature Type Record Identifier field
      |-<1>-FOID (3): Feature Object Identifier field
```

```
|-<0..*>-ATTR (*5): Attribute field
|
|-<0..*>-INAS (5\\*5): Information Association field
|
|-<0..*>-SPAS (*6): Spatial Association field
|
|-<0..*>-FASC (5\\*5): Feature Association field
|
|-<0..*>-MASK (*4): Masked Spatial Type field
```

### B-5.1 Field content

## B-5.1.1 Dataset Identification field - DSID

Subfield name	Label	Value	Format	Comment
Record <u>name</u>	RCNM	{10}	b11	{10} Data Set Identification
Record identification number	RCID	{1}	b14	Only one record
Encoding <u>specification</u>	ENSP	S-100 Part 10a'	A()	Encoding specification that defines the encoding
Encoding specification edition	ENED	<u>"5.0"</u>	A()	Edition of the encoding specification
Product identifier	PRSP	"INT.IHO .S- 101.1 1.1"	A()	Unique identifier for the data product as specified in the Product Specification
Product edition	PRED	"1 <u>1</u> "	A()	Edition of the Product Specification
Application <u>profile</u>	PROF	"1"	A()	"1" – Base dataset profile
Dataset <u>file identifier</u>	DSNM		A()	The file identifier including the extension but excluding any path information
Dataset <u>title</u>	DSTL		A()	The title of the dataset
Dataset reference date	DSRD		A(8)	The reference date of the dataset Format: YYYYMMDD according to ISO 8601
Dataset Language	DSLG	"EN"	A()	The (primary) language used in this dataset
Dataset abstract	DSAB	omitted	A()	The abstract of the dataset
Dataset edition	DSED		A()	See clause 11.3.3
Dataset topic category	*DSTC	{14}{18}	b11	A set of topic categories

### B-5.1.2 Dataset Structure Information field - DSSI

Subfield name	Label	Value	Format	Comment
Dataset Coordinate Origin X	DCOX	{0.0}	b48	Shift used to adjust x-coordinate before encoding
Dataset Coordinate Origin Y	DCOY	{0.0}	b48	Shift used to adjust y-coordinate before encoding
Dataset Coordinate Origin Z	DCOZ	{0.0}	b48	Shift used to adjust z-coordinate before encoding
Coordinate multiplication factor for x- coordinate	CMFX	{10 <sup>7</sup> }	b14	Floating point to integer multiplication factor for the x-coordinate or longitude
Coordinate <u>multiplication factor for v-</u> coordinate	CMFY	{10 <sup>7</sup> }	b14	Floating point to integer multiplication factor for the y-coordinate or latitude
Coordinate multiplication factor for z-coordinate	CMFZ	{10}	b14	Floating point to integer multiplication factor for the z- coordinate or depths or height
Number of Information Type records	NOIR		b14	Number of information records in the dataset
Number of Point records	NOPN		b14	Number of point records in the dataset
Number of Multi Point records	NOMN		b14	Number of multi point records in the dataset
Number of Curve records	NOCN		b14	Number of curve records in the dataset
Number of Composite Curve records	NOXN		b14	Number of composite curve records in the dataset
Number of Surface records	NOSN		b14	Number of surface records in the dataset
Number of Feature Type records	NOFR		b14	Number of feature records in the dataset

Deleted: Deleted: s Deleted: Identification Commented [JW145]: NIWC: A() format syntax is not consistently applied and is also wrong in S-100 which now shows up wrong in a product spec. I believe this is the proper syntax for variable character array in 8211. But see table on next page, B-4.1.3, where it is just A vs A() IHO Sec: To be discussed (Holger?). Deleted: Specification Deleted: Specification Deleted: Edition Deleted: 1.1 Deleted: Identifier Deleted: 0 Deleted: Edition Deleted: 0 Deleted: Profile Deleted: File Deleted: Identifier Deleted: name Deleted: Title Deleted: Reference Deleted: Date Deleted: Language Deleted: Abstract Deleted: Edition Deleted: Topic Deleted: Category Deleted: Multiplication Deleted: Factor Deleted: X Deleted: Multiplication

Deleted: Name

Deleted: Factor
Deleted: Y
Deleted: Multiplication
Deleted: Factor
Deleted: Z
Deleted: 0

### B-5.1.3 Attribute Code field structure - ATCS

Subfield name	Label	Value	Format	Comment
Attribute Code	*ATCD		Α	The code as defined in the Feature Catalogue
Attribute Numeric Code	ANCD		b12	The code used within the NATC subfield

**Commented [TS146]:** NIWC: Matching of array indicator from S-100 spec (throughout).

# B-5.1.4 Information Type Codes field structure - ITCS

Subfield name	Label	Value	Format	Comment
Information Type Code	*ITCD		Α	The code as defined in the Feature Catalogue
Information Type Numeric Code	ITNC		b12	The code used within the NITC subfield

### B-5.1.5 Feature Type Codes field structure - FTCS

Subfield name	Label	Value	Format	Comment	
Feature Type Code	*FTCD		А	The code as defined in the Feature Catalogue	
Feature Type Numeric Code	FTNC		b12	The code used within the NFTC subfield	

# B-5.1.6 Information Association Codes field structure - IACS

Subfield name	Label	Value	Format	Comment	
Information Association Code	*IACD		Α	The code as defined in the Feature Catalogue	
Information Association Numeric Code	IANC		b12	The code used within the NIAC subfield	

## B-5.1.7 Feature Association Codes field structure - FACS

Subfield name	Label	Value	Format	Comment
Feature Association Code	*FACD		A	The code as defined in the Feature Catalogue
Feature Association Numeric Code	FANC		b12	The code used within the NFAC subfield

# B-5.1.8 Association Role Codes field structure - ARCS

Subfield name	Label	Value	Format	Comment
Association Role Code	*ARCD		A	The code as defined in the Feature Catalogue
Association Role Numeric Code	ARNC		b12	The code used within the NARC subfield

# B-5.1.9 Coordinate Reference System Record Identifier field - CSID

Subfield name	Label	Value	Format	Comment
Record Name	RCNM	{15}	b11	{15} - Coordinate Reference System Identifier
Record identification number	RCID	{1}	b14	Only one record
Number of CRS Components	NCRC		b11	{1} - Single CRS (No C3IT or C3IL fields in the dataset) >{1} - Compound CRS

Deleted: Identification

### B-5.1.10 Coordinate Reference System Header field - CRSH

Subfield name	Label	Value	Format	Comment
CRS Index	CRIX		b11	1 – for the horizontal CRS >1 – for the vertical CRSs
CRS Type	CRST	{1} or {5}		{1} – 2D Geographic {5} – Vertical
Coordinate System Type	CSTY	{1} or {3}		{1} – Ellipsoidal CS {3} – Vertical CS

CRS Name	CRNM	"WGS84" for horizontal CRS "Depth - *" for vertical CRS where * is the name of the vertical datum	A()	
CRS dentifier	CRSI	"4326" – for horizontal CRS "omitted for vertical CRS	A()	
CRS Source	CRSS	{2} for horizontal CRS {255} for vertical CRS	b11	{2} – EPSG {255} – Not Applicable
CRS Source Information	SCRI	omitted	A()	

# Deleted:

# B-5.1.11 Coordinate System Axes field - CSAX

This field is only used for vertical CRS.

Subfield name	Label	Value	Format	Comment
Axis Type	*AXTY	{11} – for vertical datum {12} – for sounding datum		{11} – Gravity related depth (orientation up) {12} – Gravity related depth (orientation down)
Axis Unit of Measure	AXUM	{4}	b11	{4} – Metre

# B-5.1.12 Vertical Datum field - VDAT

This field is only used for vertical CRS.

Subfield name	ubfield name Label Value For		Format	Comment
Datum Name	DTNM	DTNM A() Name of the vert		Name of the vertical datum
Datum Identifier	DTID		A()	Identifier of the datum in an external source
Datum Source	DTSR	{2}	b11	{2} – Feature Catalogue
Datum Source Information	SCRI	omitted	A()	

Commented [JW147]: NIWC: Need to also allow {11} for vertical datum ({12} only applies to sounding datum)

Lloyds Register: See comment above, to fix the B5.1.11 table where the value of Axis Type (AXTY) sub-field can be equal to {11} or {12} for vertical datum or sounding datum correspondingly.

Replace the cell "Value" with: {11} or {12}
Insert to the cell "Comment": {11} - Gravity Related Height

IHO Sec: Have added information related to a new entry for {11} to facilitate discussion. **To be discussed.** 

# B-5.1.13 Information Type Identifier field - IRID

Subfield name	Label	Value	Format	Comment
Record Name	RCNM	{150}	b11	{150} – Information Type
Record identification number	RCID		b14	Range: 1 to 2 <sup>32</sup> -2
Numeric Information Type Code	NITC		b12	A valid information type code as defined in the ITCS field of the Dataset General Information Record
Record version	RVER		b12	RVER contains the serial number of the record edition
Record update instruction	RUIN	{1}	b11	{1} – Insert

### Deleted: Identification

Deleted: Version Deleted: Update Deleted: Instruction

# B-5.1.14 Attribute field - ATTR

Subfield name	Label	Value	Format	Comment
Numeric attribute code	*NATC		b12	A valid attribute code as defined in the ATCS field of the Dataset General Information Record
Attribute index	ATIX		b12	Index (position) of the attribute in the sequence of attributes with the same code and the same parent (starting with 1)
Parent index	PAIX		b12	Index (position) of the parent complex attribute within this ATTR field (starting with 1). If the attribute has no parent (top level attribute) the value is 0
Attribute instruction	ATIN	{1}	b11	{1} - Insert
Attribute <u>value</u>	ATVL		A()	A string containing a valid value for the domain of the attribute specified by the subfields above

## Deleted: Attribute Deleted: Code

Deleted: Index Deleted: Index

Deleted: Instruction Deleted: Value

### B-5.1.15 Information Association field - INAS

Subfield name	Label	Value	Format	Subfield content and specification	
Referenced Record name	RRNM	<u>{150}</u>	b11	Record name of the referenced record	Deleted: Name
				{150} – Information Type	
Referenced Record identifier	RRID		b14	Record identifier of the referenced record	Deleted: Identifier
Numeric Information Association Code	NIAC		b12	A valid code for the information association as defined in the IACS field of the Dataset General Information Record	
Numeric Association Role Code	NARC		b12	A valid code for the role as defined in the ARCS field of the Dataset General Information Record	Commented [JW148]: DE: See B-6.1.11 Add "b12" in column "Format"
Information Association Update Instruction	IUIN		b11	{1} – Insert	WO 0 A W I
Numeric attribute code	*NATC		b12	A valid attribute code as defined in the ATCS field of the	IHO Sec: Applied.
-			012	Dataset General Information Record	Deleted: ¶
Attribute <u>index</u>	ATIX		b12	Index (position) of the attribute in the sequence of attributes	{2} – Delete¶ {3} – Modify
B .: 1	DAIN		1.40	with the same code and the same parent (starting with 1)	Deleted: Attribute
Parent index	PAIX		b12	Index (position) of the parent complex attribute within this INAS field (starting with 1). If the attribute has no parent (top	
				level attribute) the value is 0	Deleted: Code
Attribute Instruction	ATIN		b11	{1} - Insert	Deleted: Index
7 Man Date Michaeler				(2) – Delete	Deleted: Index
				{3} – Modify	
Attribute <u>value</u>	ATVL		A()	A string containing a valid value for the domain of the attribute specified by the subfields above	Deleted: Value

### B-5.1.16 Point Record Identifier field - PRID

Subfield name	Label	Value	Format	Comment		
Record_name	RCNM	{110}	b11	{110} – Point		Deleted: Name
Record identification number	RCID		b14	Range: 1 to 2 <sup>32</sup> -2		Deleted: Identification
Record version	RVER		b12	RVER contains the serial number of the record e	dition	Deleted: Version
Record update instruction	RUIN	{1}	b11	{1} – Insert		Deleted: Update

## B-5.1.17 2-D Integer Coordinate Tuple field structure - C2IT

Subfield name	Label	Value	Format	Comment
Coordinate in Y axis	YCOO		b24	Y-coordinate or latitude
Coordinate in X axis	XCOO		b24	X-coordinate or longitude

# B-5.1.18 3-D Integer Coordinate Tuple field structure - C3IT

Subfield name	Label	Value	Format	Comment
Vertical CRS Id	VCID		b11	Internal identifier of the Vertical CRS
Coordinate in Y axis	YCOO		b24	Y-coordinate or latitude
Coordinate in X axis	XCOO		b24	X-coordinate or longitude
Coordinate in Z axis	ZCOO		b24	Z-coordinate (depth)

# B-5.1.19 Multi Point Record Identifier field - MRID

Subfield name	Label	Value	Format	Comment	
Record name	RCNM	{115}	b11	{115} – Multi Point	
Record identification number	RCID		b14	Range: 1 to 2 <sup>32</sup> -2	
Record <u>version</u>	RVER		b12	RVER contains the serial number of the record	edition
Record update instruction	RUIN	{1}	b11	{1} – Insert	

Deleted: Name
Deleted: Identification
Deleted: Version
Deleted: Update
Deleted: Instruction

**Deleted:** Instruction

## B-5.1.20 2-D Integer Coordinate List field structure - C2IL

Subfield name	Label	Format	Subfield content and specification
Coordinate in Y axis	*YCOO	b24	Y-coordinate or latitude
Coordinate in X axis	XCOO	b24	X-coordinate or longitude

# B-5.1.21 3-D Integer Coordinate List field structure - C3IL

Subfield name	Label	Format	Subfield content and specification
Vertical CRS Id	VCID	b11	Internal identifier of the Vertical CRS
Coordinate in Y axis	*YC00	b24	Y-coordinate or latitude
Coordinate in X axis	XCOO	b24	X-coordinate or longitude
Coordinate in Z axis	ZCOO	b24	Z-coordinate (depth)

### B-5.1.22 Curve Record Identifier field - CRID

Subfield name	Label	Value	Format	Comment
Record name	RCNM	{120}	b11	{120} – Curve
Record identification number	RCID		b14	Range: 1 to 2 <sup>32</sup> -2
Record version	RVER		b12	RVER contains the serial number of the record edition
Record_update_instruction	RUIN	{1}	b11	{1} – Insert

### B-5.1.23 Point Association field - PTAS

Subfield name	Label	Value	Format	Comment	
Referenced Record name	*RRNM	<u>{110}</u>	b11	Record name of the referenced record	Deleted: Name
				{110} – Point	
Referenced Record identifier	RRID		b14	Record identifier of the referenced record	Deleted: Identifier
Topology <u>indicator</u>	TOPI		b11	<ul><li>{1} – Beginning point</li><li>{2} – End point</li><li>{3} – Beginning &amp; End point</li></ul>	Deleted: Indicator

### B-5.1.24 Segment Header field - SEGH

Subfield name	Label	Value	Format	Comment
Interpolation	INTP	{4}	b11	{4} – Loxodromic

## B-5.1.25 Composite Curve Record Identifier field - CCID

Subfield name	Label	Value	Format	Comment
Record name	RCNM	{125}	b11	{125} – Composite Curve
Record identification number	RCID		b14	Range: 1 to 2 <sup>32</sup> -2
Record <u>version</u>	RVER		b12	RVER contains the serial number of the record edition
Record update instruction	RUIN	{1}	b11	{1} – Insert

## B-5.1.26 Curve Component field - CUCO

Subfield name	Label	Value	Format	Comment
Referenced Record name	*RRNM	{120} or	b11	Record name of the referenced record
-		<u>{125}</u>		<u>{120} – Curve</u> <u>{125} – Composite Curve</u>
Referenced Record identifier	RRID		b14	Record identifier of the referenced record
Orientation	ORNT		b11	{1} – Forward

Deleted: Name

Deleted: Identification

Deleted: Version

Deleted: Update

Deleted: Instruction

Deleted: Name

Deleted: Name
Deleted: Identification
Deleted: Version
Deleted: Update
Deleted: Instruction

		(2) Poverse
		I (2) - Reverse
		(-)

#### B-5.1.27 Surface Record Identifier field - SRID

Subfield name	Label	Value	Format	Comment
Record name	RCNM	{130}	b11	{130} – Surface
Record identification number	RCID		b14	Range: 1 to 2 <sup>32</sup> -2
Record version	RVER		b12	RVER contains the serial number of the record edition
Record update instruction	RUIN	{1}	b11	{1} – Insert

#### B-5.1.28 Ring Association field - RIAS

Subfield name	Label	Value	Format	Comment
Referenced Record name	*RRNM	{120} or {125}	b11	Record name of the referenced record  {120} - Curve {125} - Composite Curve
Referenced Record identifier	RRID		b14	Record identifier of the referenced record
Orientation	ORNT		b11	{1} – Forward {2} – Reverse
Usage indicator	USAG		b11	{1} – Exterior {2} – Interior
Ring Association update instruction	RAUI	{1}	b11	{1} – Insert

# B-5.1.29 Feature Type Record Identifier field - FRID

Subfield name	Label	Value	Format	Comment
Record_name	RCNM	{100}	b11	{100} - Feature type
Record identification number	RCID		b14	Range: 1 to 2 <sup>32</sup> -2
Numeric Feature Type Code	NFTC		b12	A valid feature type code as defined in the FTCS field of the Dataset General Information Record
Record <u>version</u>	RVER		b12	RVER contains the serial number of the record edition
Record update instruction	RUIN	{1}	b11	{1} – Insert

# B-5.1.30 Feature Object Identifier field - FOID

Subfield name	Label	Value	Format	Comment	
Producing agency	AGEN		b12	Agency code	
Feature identification number	FIDN		b14	Range: 1 to 2 <sup>32</sup> -2	
Feature identification subdivision	FIDS		b12	Range: 1 to 2 <sup>16</sup> -2	

# B-5.1.31 Spatial Association field - SPAS

Subfield name	Label	Value	Format	Comment
Referenced Record name	*RRNM	One of	b11	Record name of the referenced record
		{110} {115} {120} {125} {130}		1110} – Point (115) – Multi Point (120) – Curve (125) – Composite Curve (130) – Surface
Referenced Record identifier	RRID		b14	Record identifier of the referenced record
Orientation	ORNT		b11	{1) – Forward {2} – Reverse {255} – NULL (Not Applicable)

Deleted: Name
Deleted: Identification
Deleted: Version
Deleted: Update

Deleted: Name

Deleted: Instruction

Deleted: Identifier

Deleted: Update

Deleted: Instruction

Deleted: Name
Deleted: Identification

Deleted: Version

Deleted: Update

**Deleted:** Instruction

Deleted: Agency
Deleted: Identification
Deleted: Number

Deleted: Identification

Deleted: Subdivision

Deleted: Name

Formatted: French (France)

Deleted: Identifier

Scale Minimum	SMIN		b14	Denominator of the largest scale for which the feature type can be depicted by the referenced spatial feature. If the value is 0 it does not apply
Scale Maximum	SMAX		b14	Denominator of the smallest scale for which the feature type can be depicted by the referenced spatial feature. If the value is 2 <sup>32</sup> -1 it does not apply
Spatial Association Update Instruction	SAUI	{1}	b11	{1} – Insert

#### B-5.1.32 Feature Association field - FASC

Subfield name	Label	Value	Format	Comment	
Referenced Record name	RRNM	{100}	b11	Record name of the referenced record	<b>Deleted:</b> Nan
				{100} – Feature Type	
Referenced Record identifier	RRID		b14	Record identifier of the referenced record	Deleted: Ider
Numeric Feature Association Code	NFAC		b12	A valid code for the feature association as defined in the FACS field of the Dataset General Information Record	
Numeric Association Role Code	NARC		b12	A valid code for the role as defined in the ARCS field of the Dataset General Information Record	
Feature Association Update Instruction	FAUI	{1}	b11	{1} – Insert	
Numeric Attribute Code	*NATC		b12	A valid attribute code as defined in the ATCS field of the Dataset General Information Record	
Attribute index	ATIX		b12	Index (position) of the attribute in the sequence of	Deleted: Inde
				attributes with the same code and the same parent (starting with 1)	
Parent index	PAIX		b12	Index (position) of the parent complex attribute within	Deleted: Inde
				this FASC field (starting with 1). If the attribute has no parent (top level attribute) the value is 0	
Attribute Instruction	ATIN		b11	{1} – Insert	Deleted: ¶
Attribute <u>value</u>	ATVL		A()	A string containing a valid value for the domain of the attribute specified by the subfields above	{2} – Delete¶ {3} – Modify

# B-5.1.33 Masked Spatial Type field - MASK

Subfield name	Label	Value	Format	Comment
Referenced Record name	*RRNM	{120} or	b11	Record name of the referenced record
		<u>{125}</u>		{120} – Curve {125} – Composite Curve
Referenced Record identifier	RRID		b14	Record identifier of the referenced record
Mask Indicator	MIND	{1} or {2}	b11	{1} – Truncated by the data coverage limit {2} – Suppress portrayal
Mask Update Instruction	MUIN	{1}	b11	{1} – Insert

ame

entifier

dex

dex

Deleted: Value

Deleted: Name

Deleted: Identifier

Commented [JW149]: Lloyds Register: The value {1} is defined as "Truncated by the dataset limit" in the Comment cell. We think it will be more correct to consider data coverage limits of the dataset. The current definition could be interpreted as limits of the bounding box of the dataset. The current document does not contain any specification to the rule of encoding Truncated limits of the areas in the clause 4.8.2. Masking.

The clause 2.5.10 of DCEG mention masking of the edges where they share "the geometry of the boundary in each ENC". We think it would be better to use data coverage boundary/limit.

The value {2}: Fix spelling of supress Replace: "Truncated by the dataset limit"

With: "Truncated by the data coverage limit"

Remark DCEG the clause 2.5.10 that the truncated indicator should be assigned to a curve shared by the data coverage

should be assigned to a curve shared by the data coverage feature.

IF: It tells that this might be done manually

{2}: Supress → suppress (The same fixes must be done in B-6.1.xx)

IHO Sec: **Applied**. However am a little concerned that this change opens the door on adjoining data coverage limits within the same dataset. **To be discussed**.

Deleted: dataset

Edition 1.1.0

### B-6 Update <u>Dataset Structure</u>

Deleted: dataset

Deleted: structure

```
Update dataset file
   |--<1>- Dataset General Information record
      |--<1>-DSID (13\\*1): Dataset Identification field
           \mid --<1>-DSSI (13): Dataset Structure Information field
           |--<0..1>-ATCS (*2): Attribute Codes field
           |--<0..1>-ITCS (*2): Information Type Codes field
           |--<0..1>-FTCS (*2): Feature Type Codes field
           |--<0..1>-IACS (*2): Information Association Codes field
           |-<0..1>-FACS (*2): Feature Association Codes field
           |-<0..1>-ARCS (*2): Association Role Codes field
   |--<0..*>--Information Type record
       |--<1>-IRID (5): Information Type Record Identifier field
         |--<0..*>- ATTR (*5): Attribute field
         \mid --<0..*>- INAS (5\\*5): Information Association field
   |--<0..*>-- Point record
       |--<1>-PRID (4): Point Record Identifier field
          |-<0..*>-INAS (5\\*5): Information Association field
          | alternate coordinate representations
          *-<0..1>-C2IT (2): 2-D Integer Coordinate Tuple field
          *-<0..1>-C3IT (4): 3-D Integer Coordinate Tuple field
   |--<0..*>-- Multi Point record
       |--<1>-MRID (4): Multi Point Record Identifier field
```

```
|-<0..*>-INAS (5\\*5): Information Association field
       |-<0..1>-COCC (3): Coordinate Control field
       alternate coordinate representations
       *-<0..*>-C2IL (*2): 2-D Integer Coordinate List field
      *-<0..*>-C3IL (1\\*3): 3-D Integer Coordinate List field
--<0..*>-- Curve record
    |--<1>-CRID (4): Curve Record Identifier field
       |-<0..*>-INAS (5\\*5): Information Association field
       |-<0..1>-PTAS (*3): Point Association field
       |-<0..1>-SECC (3): Segment Control field
       |-<0..1>-SEGH (1): Segment Header field
           |-<0..1>-COCC (3): Coordinate Control Field
           |-<1..*>-C2IL (*2): 2-D Integer Coordinate List field
--<0..*>-- Composite Curve record
    |--<1>-CCID (4): Composite Curve Record Identifier field
      |-<0..*>-INAS (5\\*5): Information Association field
      |-<0..1>-CCOC (3): Curve Component Control field
       |-<0..*>-CUCO (*3): Curve Component field
|--<0..*>-- Surface record
    |--<1>-SRID (4): Surface Record Identifier field
      |-<0..*>-INAS (5\\*5): Information Association field
      |-<0..*>-RIAS (*5): Ring Association Field
|--<0..*>-- Feature Type record
   |--<1>-FRID (5): Feature Type Record Identifier field
       |-<1>-FOID (3): Feature Object Identifier field
       |-<0..*>-ATTR (*5): Attribute field
       |-<0..*>-INAS (5\\*5): Information Association field
       |-<0..*>-SPAS (*6): Spatial Association field
```

#### **ENC Product Specification**

71

```
|-<0..*>-FASC (*5): Feature Association field
|
|-<0..*>-MASK (*4): Masked Spatial Type field
```

#### B-6.1 Field content

### B-6.1.1 Dataset Identification field - DSID

Subfield name	Label	Value	Format	Comment
Record name	RCNM	{10}	b11	{10} Data Set Identification
Record identification number	RCID	{1}	b14	Only one record
Encoding specification	ENSP	'S-100 Part 10a'	A()	Encoding specification that defines the encoding
Encoding specification edition	ENED	<u>"5.0</u> "	A()	Edition of the encoding specification
Product identifier	PRSP	"INT.IHO.S-101.1 <u>1</u> "	A()	Unique identifier for the data product as specified in the Product Specification
Product edition	PRED	"1_1"	A()	Edition of the Product Specification
Application profile	PROF	"2"	A()	"2" – Update dataset profile
Dataset <u>file identifier</u>	DSNM		A()	The file identifier including the extension but excluding any path information
Dataset <u>title</u>	DSTL		A()	The title of the dataset
Dataset reference date	DSRD		A(8)	The reference date of the dataset  Format: YYYYMMDD according to ISO 8601
Dataset Language	DSLG	"EN"	A()	The (primary) language used in this dataset
Dataset abstract	DSAB	omitted	A()	The abstract of the dataset
Dataset edition	DSED		A()	[edition number].[update number] for example 4.20
Dataset topic category	*DSTC	{14}{18}	b11	A set of topic categories

# B-6.1.2 Dataset Structure Information field - DSSI

Subfield name	Label	Value	Format	Comment
Dataset Coordinate Origin X	DCOX	{0.0}	b48	Shift used to adjust x-coordinate before encoding
Dataset Coordinate Origin Y	DCOY	{0.0}	b48	Shift used to adjust y-coordinate before encoding
Dataset Coordinate Origin Z	DCOZ	{0.0}	b48	Shift used to adjust z-coordinate before encoding
Coordinate multiplication factor for x-coordinate	CMFX	{10 <sup>7</sup> }	b14	Floating point to integer multiplication factor for the x-coordinate or longitude
Coordinate multiplication factor for y-coordinate	CMFY	{10 <sup>7</sup> }	b14	Floating point to integer multiplication factor for the y-coordinate or latitude
Coordinate multiplication factor for z-coordinate	CMFZ	{10}	b14	Floating point to integer multiplication factor for the z-coordinate or depths or height
Number of Information Type records	NOIR		b14	Number of information records in the dataset
Number of Point records	NOPN		b14	Number of point records in the dataset
Number of Multi Point records	NOMN		b14	Number of multi point records in the dataset
Number of Curve records	NOCN		b14	Number of curve records in the dataset
Number of Composite Curve records	NOXN		b14	Number of composite curve records in the dataset
Number of Surface records	NOSN		b14 Number of surface records in the dataset	
Number of Feature Type Records	NOFR		b14	Number of feature records in the dataset

# B-6.1.3 Attribute Code field structure - ATCS

Subfield name	Label	Value	Format	Comment
Attribute Code	*ATCD		Α	The code as defined in the Feature Catalogue
Attribute Numeric Code	ANCD		b12	The code used within the NATC subfield

Deleted: Name Deleted: -Deleted: Dataset Deleted: Identification Deleted: Specification Deleted: Specification Deleted: Edition Deleted: 1.1 Deleted: Identifier Deleted: 0 Deleted: Edition Deleted: 0 Deleted: Profile Deleted: File Deleted: Identifier Deleted: name Deleted: Title Deleted: Reference Deleted: Date Deleted: Language Deleted: Abstract Deleted: Edition Deleted: Topic Deleted: Category Deleted: Multiplication Deleted: Factor Deleted: X **Deleted:** Multiplication Deleted: Factor Deleted: Y Deleted: Multiplication Deleted: Factor

Deleted: Z
Deleted: 0
Deleted: Records

### B-6.1.4 Information Type Codes field structure - ITCS

Subfield name	Label	Value	Format	Comment
Information Type Code	*ITCD		А	The code as defined in the Feature Catalogue
Information Type Numeric Code	ITNC		b12	The code used within the NITC subfield

# B-6.1.5 Feature Type Codes field structure - FTCS

Subfield name	Label	Value	Format	Comment
Feature Type Code	*FTCD		Α	The code as defined in the Feature Catalogue
Feature Type Numeric Code	FTNC		b12	The code used within the NFTC subfield

#### B-6.1.6 Information Association Codes field structure - IACS

Subfield name	Label	Value	Format	Comment
Information Association Code	*IACD		Α	The code as defined in the Feature Catalogue
Information Association Numeric Code	IANC		b12	The code used within the NIAC subfield

### B-6.1.7 Feature Association Codes field structure - FACS

Subfield name	Label	Value	Format	Comment
Feature Association Code	*FACD		Α	The code as defined in the Feature Catalogue
Feature Association Numeric Code	FANC		b12	The code used within the NFAC subfield

### B-6.1.8 Association Role Codes field structure - ARCS

Subfield name	Label	Value	Format	Comment
Association Role Code	*ARCD		Α	The code as defined in the Feature Catalogue
Association Role Numeric Code	ARNC		b12	The code used within the NARC subfield

# B-6.1.9 Information Type Identifier field - IRID

Subfield name	Label	Value	Format	Comment	
Record <u>name</u>	RCNM	{150}	b11	{150} – Information Type	Deleted: Name
Record identification number	RCID		b14	Range: 1 to 2 <sup>32</sup> -2	Deleted: Identification
Numeric Information Type Code	NITC		b12	A valid information type code as defined in the ITCS field of the Dataset General Information Record	
Record <u>version</u>	RVER		b12	RVER contains the serial number of the record edition	Deleted: Version
Record <u>update instruction</u>	RUIN	{1},{2} or {3}		{1} – Insert {2} – Delete	Deleted: Update
		(-)		{3} – Modify	Deleted: Instruction

# B-6.1.10 Attribute field - ATTR

Subfield name	Label	Value	Format	Comment
Numeric attribute code	*NATC		b12	A valid attribute code as defined in the ATCS field of the Dataset General Information Record
Attribute index	ATIX		b12	Index (position) of the attribute in the sequence of attributes with the same code and the same parent (starting with 1)
Parent index	PAIX		b12	Index (position) of the parent complex attribute within this ATTR field (starting with 1). If the attribute has no parent (top level attribute) the value is 0

Deleted: Attribute

Deleted: Code

Deleted: Index

Deleted: Index

### ENC Product Specification

73

Attribute instruction	ATIN	{1}, {2} or		{1} – Insert	Deleted: Instruction
		{3}		{2} – Delete {3} – Modify	
Attribute <u>value</u>	ATVL		A()	A string containing a valid value for the domain of the attribute specified by the subfields above	Deleted: Value

# B-6.1.11 Information Association field - INAS

Label	Value	Format	Subfield content and specification		
RRNM	<u>{150}</u>	b11	Record name of the referenced record		Deleted: Name
			{150} – Information Type		
RRID		b14	Record identifier of the referenced record		Deleted: Identifier
NIAC		b12		in the IACS field of the Dataset General Information	
NARC		b12	A valid code for the role as defined in the ARCS the Dataset General Information Record	field of	Deleted: Code
IUIN		b11	(2) – Delete		
*NATC		b12	A valid attribute code as defined in the ATCS field of the Dataset General Information Record		Deleted: Code
ATIX		b12			Deleted: Index
			attributes with the same code and the same pai (starting with 1)	ent	
PAIX		b12			Deleted: Index
			this ATTR field (starting with 1). If the attribute parent (top level attribute) the value is 0	has no	
ATIN		b11	{1} – Insert		Deleted: Instruction
			{2} – Delete {3} – Modify		
ATVL		A()	A string containing a valid value for the domain attribute specified by the subfields above	of the	Deleted: Value
	RRNM RRID NIAC  NARC  IUIN  *NATC  ATIX  PAIX	RRNM (150) RRID NIAC NARC IUIN *NATC ATIX PAIX	RRNM   (150)   b11	RRNM (150) b11 Record name of the referenced record (150) – Information Type  RRID b14 Record identifier of the referenced record  NIAC b12 A valid code for the information association as or in the IACS field of the Dataset General Information Record  NARC b12 A valid code for the role as defined in the ARCS the Dataset General Information Record  IUIN b11 {1} – Insert (2) – Delete (3) – Modify  *NATC b12 A valid attribute code as defined in the ATCS fire the Dataset General Information Record  ATIX b12 Index (position) of the attribute in the sequence attributes with the same code and the same part (starting with 1)  PAIX b12 Index (position) of the parent complex attribute this ATTR field (starting with 1). If the attribute parent (top level attribute) the value is 0  ATIN b11 {1} – Insert (2) – Delete (3) – Modify  ATVL A() A string containing a valid value for the domain	RRNM (150) b11 Record name of the referenced record (150) – Information Type  RRID b14 Record identifier of the referenced record  NIAC b12 A valid code for the information association as defined in the IACS field of the Dataset General Information Record  NARC b12 A valid code for the role as defined in the ARC\$ field of the Dataset General Information Record  IUIN b11 (1) – Insert (2) – Delete (3) – Modify  *NATC b12 A valid attribute code as defined in the ATC\$ field of the Dataset General Information Record  ATIX b12 Index (position) of the attribute in the sequence of attributes with the same code and the same parent (starting with 1)  PAIX b12 Index (position) of the parent complex attribute has no parent (top level attribute) the value is 0  ATIN b11 (1) – Insert (2) – Delete (3) – Modify  ATVL A() A string containing a valid value for the domain of the

### B-6.1.12 Point Record Identifier field - PRID

Subfield name	Label	Value	Format	Comment		
Record <u>name</u>	RCNM	{110}	b11	[110] – Point		Deleted: Name
Record identification number	RCID		b14	Range: 1 to 2 <sup>32</sup> -2		Deleted: Identification
Record <u>version</u>	RVER		b12	RVER contains the serial number of the record e	edition	Deleted: Version
Record <u>update instruction</u>	RUIN	{1},{2} or {3}	b11	{1} – Insert {2} – Delete		Deleted: Update
				{3} – Modify		Deleted: Instruction

# B-6.1.13 2-D Integer Coordinate Tuple field structure - C2IT

Subfield name	Label	Value	Format	Comment
Coordinate in Y axis	YCOO		b24	Y-coordinate or latitude
Coordinate in X axis	XCOO		b24	X-coordinate or longitude

# B-6.1.14 3-D Integer Coordinate Tuple field structure - C3DI

Subfield name	Label	Value	Format	Comment
Vertical CRS Id	VCID		b11	Internal identifier of the Vertical CRS
Coordinate in Y axis	YCOO		b24	Y-coordinate or latitude
Coordinate in X axis	XCOO		b24	X-coordinate or longitude
Coordinate in Z axis	ZCOO		b24	Z-coordinate (depth)

### B-6.1.15 Multi Point Record Identifier field - MRID

Subfield name	Label	Value	Format	Comment	
Record <u>name</u>	RCNM	{115}	b11	{115} – Multi Point	Deleted: Name
Record identification number	RCID		b14	Range: 1 to 2 <sup>32</sup> -2	Deleted: Identification
Record <u>version</u>	RVER		b12	RVER contains the serial number of the record edition	Deleted: Version
Record update instruction	RUIN	{1},{2} or {3}	b11	{1} – Insert {2} – Delete	Deleted: Update
		(O)		{3} – Modify	Deleted: Instruction

Deleted: ¶

### B-6.1.16 2-D Integer Coordinate List field structure - C2IL

Subfield name	Label	Format	Subfield content and specification
Coordinate in Y axis	*YC00	b24	Y-coordinate or latitude
Coordinate in X axis	XCOO	b24	X-coordinate or longitude

# B-6.1.17 3-D Integer Coordinate List field structure - C3IL

Subfield name	Label	Format	Subfield content and specification
Vertical CRS Id	VCID	b11	Internal identifier of the Vertical CRS
Coordinate in Y axis	*YCOO	b24	Y-coordinate or latitude
Coordinate in X axis	XCOO	b24	X-coordinate or longitude
Coordinate in Z axis	ZCOO	b24	Z-coordinate (depth)

#### B-6.1.18 Coordinate Control field - COCC

Subfield name	Label	Value	Format	Comment
Coordinate Update Instruction	COUI	{1},{2} or {3}	b11	{1} - Insert {2} - Delete {3} - Modify
Coordinate Index	COIX		b12	Index (position) of the addressed coordinate tuple within the coordinate field(s) of the target record
Number of Coordinates	NCOR		b12	Number of coordinate tuples in the coordinate field(s) of the update record

#### B-6.1.19 Curve Record Identifier field - CRID

Subfield name	Label	Value	Format	Comment
Record <u>name</u>	RCNM	{120}	b11	{120} – Curve
Record <u>identification number</u>	RCID		b14	Range: 1 to 2 <sup>32</sup> -2
Record <u>version</u>	RVER		b12	RVER contains the serial number of the record edition
Record <u>update instruction</u>	RUIN	{1},{2} or {3}		{1} - Insert {2} - Delete {3} - Modify

# Deleted: Name **Deleted:** Identification Deleted: number Deleted: Version Deleted: Update Deleted: Instruction

#### B-6.1.20 Point Association field - PTAS

Subfield name	Label	Value	Format	Comment
Referenced Record name	*RRNM	<u>{110}</u>	b11	Record name of the referenced record
				{110} - Point
Referenced Record identifier	RRID		b14	Record identifier of the referenced record
Topology indicator	TOPI		b11	{1} – Beginning point
				{2} – End point {3} – Beginning & End point

**Deleted:** Name Deleted: Identifier Deleted: Indicator

### B-6.1.21 Segment Control field - SECC

Subfield name	Label	Value	Format	Comment		
Segment update instruction	SEUI	{1},{2} or	b11	{1} - Insert {2} - Delete	_	Deleted: Update
		{3}		{3} – Modify		Deleted: Instruction
Segment <u>index</u>	SEIX		b12	Index (position) of the addressed segment in the targ	rget	Deleted: Index
				record		
Number of <u>segments</u>	NSEG		b12	Number of segments in the update record		Deleted: Segments

# B-6.1.22 Segment Header field - SEGH

Subfield name	Label	Value	Format	Comment
Interpolation	INTP	{4}	b11	{4} – Loxodromic

# B-6.1.23 Composite Curve Record Identifier field - CCID

Subfield name	Label	Value	Format	Comment	
Record <u>name</u>	RCNM	{125}	b11	{125} – Composite Curve	Deleted: Name
Record identification number	RCID		b14	Range: 1 to 2 <sup>32</sup> -2	Deleted: Identification
Record <u>version</u>	RVER		b12	RVER contains the serial number of the record edition	Deleted: Version
Record update instruction	RUIN	{1},{2} or {3}	b11	{1} - Insert {2} - Delete	Deleted: Update
				{3} – Modify	Deleted: Instruction

### B-6.1.24 Curve Component Control field - CCOC

Subfield name	Label	Value	Format	Comment	
Curve Component <u>update instruction</u>	CCUI		b11	{1} - Insert {2} - Delete	Deleted: Update
				{3} – Modify	Deleted: Instruction
Curve Component Index	CCIX		b12	Index (position) of the addressed Curve record pointer within the CUCO field(s) of the target record	
Number of Curve Components	NCCO		b12	Number of Curve record pointer in the CUCO field(s) of the update record	

# B-6.1.25 Curve Component field - CUCO

Subfield name	Label	Value	Format	Comment	
Referenced Record <u>name</u>	*RRNM	{120} or {125}	b11	Record name of the referenced record  {120} - Curve {125} - Composite Curve	 Deleted: Name
Referenced Record identifier	RRID		b14	Record identifier of the referenced record	 Deleted: Identifier
Orientation	ORNT		b11	{1} – Forward {2} – Reverse	

### B-6.1.26 Surface Record Identifier field - SRID

Subfield name	Label	Value	Format	Comment	
Record <u>name</u>	RCNM	{130}	b11	{130} – Surface	Deleted: Name
Record identification number	RCID		b14	Range: 1 to 2 <sup>32</sup> -2	Deleted: Identification
Record <u>version</u>	RVER		b12	RVER contains the serial number of the record edition	Deleted: Version
Record <u>update instruction</u>	RUIN	{1},{2} or	b11	{1} – Insert {2} – Delete	Deleted: Update
		{3}		{3} – Modify	Deleted: Instruction

### B-6.1.27 Ring Association field - RIAS

Subfield name	Label	Value	Format	Comment
Referenced Record name	*RRNM	{120} or {125}	b11	Record name of the referenced record  {120} - Curve {125} - Composite Curve
Referenced Record identifier	RRID		b14	Record identifier of the referenced record
Orientation	ORNT		b11	{1} – Forward {2} – Reverse
Usage indicator	USAG		b11	{1} – Exterior {2} – Interior
Ring Association <u>update instruction</u>	RAUI	{1} or {2}	b11	{1} – Insert {2} – Delete

-	Deleted: Name
	Deleted: Identifier

# B-6.1.28 Feature Type Record Identifier field - FRID

Subfield name	Label	Value	Format	Comment
Record name	RCNM	{100}	b11	{100} – Feature type
Record identification number	RCID		b14	Range: 1 to 2 <sup>32</sup> -2
Numeric Feature Type Code	NFTC		b12	A valid feature type code as defined in the FTCS field of the Dataset General Information Record
Record version	RVER		b12	RVER contains the serial number of the record edition
Record update instruction	RUIN	{1},{2} or {3}	b11	{1} – Insert {2} – Delete {3} – Modify

4	
_	Deleted: Name
_	Deleted: Identification
+	
=	Deleted: Version
-	Deleted: Update

### B-6.1.29 Feature Object Identifier field - FOID

Subfield name	Label Value		Format	Comment	
Producing agency	AGEN		b12	Agency code	
Feature identification number	FIDN		b14	Range: 1 to 2 <sup>32</sup> -2	
Feature identification subdivision	FIDS		b12	Range: 1 to 2 <sup>16</sup> -2	

# Deleted: Agency Deleted: Identification Deleted: Number

Deleted: Identification

Deleted: Subdivision

**Deleted:** Instruction

Deleted: Update

Deleted: Instruction

# B-6.1.30 Spatial Association field - SPAS

Subfield name	Label	Value	Format	Comment
Referenced Record name	*RRNM	One of	b11	Record name of the referenced record
		{1 <u>10</u> }		(110) - Point
		{115} (120}		(115) – Multi Point (120) – Curve
		{125}		{125} – Composite Curve
		<u>{130}</u>		{130} – Surface
Referenced Record identifier	RRID		b14	Record identifier of the referenced record
Orientation	ORNT		b11	{1} – Forward {2} – Reverse {255} – NULL (Not Applicable)
Scale Minimum	SMIN		b14	Denominator of the largest scale for which the feature type can be depicted by the referenced spatial feature. If the value is 0 it does not apply
Scale Maximum	SMAX		b14	Denominator of the smallest scale for which the feature type can be depicted by the referenced spatial feature. If the value is 2 <sup>32</sup> -1 it does not apply
Spatial Association Update instruction	SAUI	{1} or {2}	b11	{1} – Insert {2} – Delete

Deleted: Name
Formatted: French (France)

Deleted: 110
Deleted: to
Deleted: 2
Deleted: 115

Deleted: 3
Deleted: 120

Deleted: 4

Deleted: 125

Deleted: 5

Deleted: 130

Deleted: Identifier

Deleted: Instruction

S-101 Xxxx 2022 Edition 1.1.0

# B-6.1.31 Feature Association field - FASC

Subfield name	Label	Value	Format	Comment	
Referenced Record name	RRNM	<u>{100}</u>	b11	Record name of the referenced record  {100} – Feature Type	Deleted: Name
Referenced Record identifier	RRID		b14	Record identifier of the referenced record	Deleted: Identifier
Numeric Feature Association Code	NFAC		b12	A valid code for the feature association as defined in the FACS field of the Dataset General Information Record	
Numeric Association Role Code	NARC		b12	A valid code for the role as defined in the ARCS field of the Dataset General Information Record	
Feature Association Update Instruction	FAUI	{1} ,{2} or {3}	b11	{1} – Insert {2} – Delete {3} – Modify	
Numeric Attribute Code	*NATC		b12	A valid attribute code as defined in the ATCS field of the Dataset General Information Record	
Attribute index	ATIX		b12	Index (position) of the attribute in the sequence of	Deleted: Index
				attributes with the same code and the same parent (starting with 1)	
Parent index	PAIX		b12	Index (position) of the parent complex attribute within this ATTR field (starting with 1). If the attribute has no parent (top level attribute) the value is 0	Deleted: Index
Attribute Instruction	ATIN	{1},{2} or {3}	b11	{1} – Insert {2} – Delete {3} – Modify	
Attribute <u>value</u>	ATVL		A()	A string containing a valid value for the domain of the attribute specified by the subfields above	Deleted: Value

# B-6.1.32 Masked Spatial Type field - MASK

Subfield name	Label	Value	Format	Comment		
Referenced Record name	*RRNM		b11	Record name of the referenced record		Deleted: Name
		<u>{125}</u>		{120} – Curve {125} – Composite Curve		
Referenced Record identifier	RRID		b14	Record identifier of the referenced record		Deleted: Identifier
Mask Indicator	MIND	{1} or {2}	b11	{1} – Truncated by the data coverage limit   {2} – Suppress portrayal		Commented [JW150]: See Lloyds Register comment for clause B-5.1.33.
Mask Update Instruction	MUIN	{1} or {2}	b11	{1} – Insert {2} – Delete		Deleted: dataset

# B-7 Dataset <u>Cancellation Structure</u>

### B-7.1 Field content

#### B-7.1.1 Dataset Identification field - DSID

Subfield name	Label	Value	Format	Comment
Record <u>name</u>	RCNM	{10}	b11	{10} - Data Set Identification
Record identification number	RCID	{1}	b14	Only one record
Encoding <u>specification</u>	ENSP	'S-100 Part 10a'	A()	Encoding specification that defines the encoding
Encoding specification edition	ENED	<u>"5.0"</u>	A()	Edition of the encoding specification
Product identifier	PRSP	"INT.IHO.S-101.1_1"	A()	Unique identifier for the data product as specified in the product specification
Product edition	PRED	"1_1"	A()	Edition of the product specification
Application profile	PROF	"2"	A()	"2" – Update dataset profile
Dataset <u>file_identifier</u>	DSNM		A()	The file identifier including the extension but excluding any path information
Dataset <u>title</u>	DSTL		A()	The title of the dataset
Dataset reference date	DSRD		A(8)	The reference date of the dataset Format: YYYYMMDD according to ISO 8601
Dataset Janguage	DSLG	"EN"	A()	The (primary) language used in this dataset
Dataset abstract	DSAB	omitted	A()	The abstract of the dataset
Dataset edition	DSED	"0"	A()	0 – Indicates the cancel ation
Dataset topic category	*DSTC	{14}{18}	b11	A set of topic categories

Deleted: cancellation
Deleted: structure

4	
-	Deleted: Name
	Deleted: Dataset
	Deleted: Identification
	Deleted: Specification
	Deleted: Specification
7	Deleted: Edition
/	Deleted: 1.1
	Deleted: 0
1	Deleted: Edition
/	Deleted: 0
\	Deleted: Profile
$\langle \cdot \rangle$	Deleted: File
١	Deleted: Identifier
\	Deleted: name
/	Deleted: Title
1	Deleted: Reference
/	Deleted: Date
/	Deleted: Language
/	Deleted: Abstract
1	Deleted: Edition
1	Deleted: indicates
1	Deleted: Topic

**Deleted:** Category

#### **ANNEX C - S-101 Validation Checks**

This Annex specifies the minimum checks that producers of S-101 ENC validation tools should include in their validation software. This software must be used by Hydrographic Offices to help ensure that their ENC data are compliant with the S-101 ENC Product Specification. The checklist has been compiled for the IHO from lists of checks provided by a number of Hydrographic Offices and software companies. The Annex provides checks for individual ENC cells however additional checks applicable to ENC Exchange Sets are included in part X.X.

The S-101 Validation Checks can be found in the Standards and Publications page of the IHO web site, www.iho.int.

ENC Product Specification

80

Page intentionally left blank